

AGENDA  
BUSHNELL CITY COUNCIL  
REGULAR CITY COUNCIL MEETING  
117 EAST JOE P. STRICKLAND, JR. AVENUE  
FEBRUARY 5, 2024  
6:00 P.M.

CALL MEETING TO ORDER  
INVOCATION  
PLEDGE OF ALLEGIANCE  
WELCOME  
ATTENDANCE ROLL CALL

CONSENT AGENDA

1. APPROVAL OF THE MINUTES FROM THE REGULAR CITY COUNCIL MEETING HELD ON JANUARY 8, 2024.
2. APPROVAL OF THE FINANCIAL REPORTS.

CITIZEN'S FORUM (LIMITED TO 3 MINUTES PER PERSON)

NEW BUSINESS

1. SECOND AND FINAL READING OF ORDINANCE 2023-67, AN ORDINANCE OF THE CITY OF BUSHNELL, FLORIDA, IMPOSING A 3% CONVENIENCE FEE FOR CREDIT AND DEBIT CARD USE TO PAY CITY OF BUSHNELL FEES AND CHARGES; AND PROVIDING AN EFFECTIVE DATE.
2. SECOND AND FINAL READING OF ORDINANCE 2024-01, AN ORDINANCE OF THE CITY OF BUSHNELL, FLORIDA, PROVIDING FOR A SMALL-SCALE COMPREHENSIVE PLAN AMENDMENT DESIGNATING CERTAIN REAL PROPERTY ANNEXED INTO THE CITY AS G-COMM, GENERAL COMMERCIAL, ON THE FUTURE LAND USE MAP; AND PROVIDING AN EFFECTIVE DATE. PARCEL: PORTION OF PARCEL N08D002 OWNER: GREG MOSS REVOCABLE TRUST II
3. SECOND AND FINAL READING OF ORDINANCE 2024-02, AN ORDINANCE OF THE CITY OF BUSHNELL, FLORIDA, DESIGNATING CERTAIN REAL PROPERTY ANNEXED INTO THE CITY AS C-2, GENERAL COMMERCIAL, AND PROVIDING AN EFFECTIVE DATE. PARCEL: PORTION OF PARCEL N08D002 OWNER: GREG MOSS REVOCABLE TRUST II
4. SECOND AND FINAL READING OF ORDINANCE 2024-03, AN ORDINANCE OF THE CITY OF BUSHNELL, FLORIDA, PROVIDING FOR A SMALL-SCALE COMPREHENSIVE PLAN AMENDMENT DESIGNATING CERTAIN REAL PROPERTY ANNEXED INTO THE CITY AS LDR, LOW DENSITY RESIDENTIAL, ON THE FUTURE LAND USE MAP; AND PROVIDING AN EFFECTIVE DATE. PARCEL: PORTION OF PARCEL N08D002 OWNER: GREG MOSS REVOCABLE TRUST II

5. SECOND AND FINAL READING OF ORDINANCE 2024-04, AN ORDINANCE OF THE CITY OF BUSHNELL, FLORIDA, DESIGNATING CERTAIN REAL PROPERTY ANNEXED INTO THE CITY AS RSF-1, SINGLE-FAMILY LOW DENSITY RESIDENTIAL, AND PROVIDING AN EFFECTIVE DATE. PARCEL: PORTION OF PARCEL N08D002 OWNER: GREG MOSS REVOCABLE TRUST II
6. SECOND AND FINAL READING OF ORDINANCE 2024-05, AN ORDINANCE OF THE CITY OF BUSHNELL, FLORIDA ADOPTING AND AMENDING THE CITY OF BUSHNELL FEE SCHEDULE SETTING FORTH FEES AND CHARGES FOR VARIOUS SERVICES PROVIDED BY THE CITY'S PLANNING AND ZONING DEPARTMENT, INCLUDING REIMBURSEMENT OF INCIDENTAL CHARGES INCURRED BY THE CITY IN PROVIDING SUCH SERVICES; PROVIDING FOR CONFLICTS; AND PROVIDING FOR AN EFFECTIVE DATE.
7. FIRST READING OF ORDINANCE 2024-06, AN ORDINANCE OF THE CITY OF BUSHNELL, FLORIDA GRANTING CONSENT FOR THE INCLUSION OF ALL OF ITS INCORPORATED AREA MUNICIPAL SERVICE BENEFIT OR TAXING UNITS FOR FIRE PREVENTION AND SUPPRESSION AND NON-TRANSPORT AND TRANSPORT EMERGENCY MEDICAL SERVICE; APPROVING AN AMENDMENT OF THE INTERLOCAL SERVICE BOUNDARY AGREEMENT AND AMENDMENT AND RESTATEMENT OF THE INTERLOCAL SERVICE BOUNDARY AGREEMENT; RENEWING THE INTERLOCAL SERVICE BOUNDARY AGREEMENT FOR A PERIOD OF TWENTY (20) YEARS; PROVIDING FOR RESOLUTION OF CONFLICTS; AND PROVIDING FOR AN EFFECTIVE DATE.
8. FIRST READING OF ORDINANCE 2024-07, AN ORDINANCE OF THE CITY OF BUSHNELL, FLORIDA, ANNEXING CERTAIN REAL PROPERTY INTO THE CORPORATE LIMITS OF THE CITY BY VOLUNTARY ANNEXATION, REDEFINING THE BOUNDARIES OF THE CITY TO INCLUDE SUCH LANDS, AND PROVIDING AN EFFECTIVE DATE. PARCEL: N15-067 OWNERS: DAVID AND JENNIFER JOHNSON AND DEBORAH HAGIN
9. FIRST READING OF ORDINANCE 2024-08, AN ORDINANCE OF THE CITY OF BUSHNELL, FLORIDA, PROVIDING FOR A SMALL-SCALE COMPREHENSIVE PLAN AMENDMENT DESIGNATING CERTAIN REAL PROPERTY ANNEXED INTO THE CITY AS LDR, LOW DENSITY RESIDENTIAL, ON THE FUTURE LAND USE MAP; AND PROVIDING AN EFFECTIVE DATE. PARCEL: N15-067 OWNERS: DAVID AND JENNIFER JOHNSON AND DEBORAH HAGIN
10. FIRST READING OF ORDINANCE 2024-09, AN ORDINANCE OF THE CITY OF BUSHNELL, FLORIDA, DESIGNATING CERTAIN REAL PROPERTY ANNEXED INTO THE CITY AS RSF-1, SINGLE-FAMILY LOW DENSITY RESIDENTIAL, AND PROVIDING AN EFFECTIVE DATE. PARCEL: N15-067 OWNERS: DAVID AND JENNIFER JOHNSON AND DEBORAH HAGIN
11. FIRST READING OF ORDINANCE 2024-10, AN ORDINANCE OF THE CITY OF BUSHNELL, FLORIDA, ANNEXING CERTAIN REAL PROPERTY INTO THE CORPORATE LIMITS OF THE CITY BY VOLUNTARY ANNEXATION, REDEFINING THE BOUNDARIES OF THE CITY TO INCLUDE SUCH LANDS, AND PROVIDING AN EFFECTIVE DATE. PARCELS: N15A072, N15A073, AND N15A074 OWNERS: JESSICA MITCHELL AND JOHN MITCHELL JR.

12. FIRST READING OF ORDINANCE 2024-11, AN ORDINANCE OF THE CITY OF BUSHNELL, FLORIDA, PROVIDING FOR A SMALL-SCALE COMPREHENSIVE PLAN AMENDMENT DESIGNATING CERTAIN REAL PROPERTY ANNEXED INTO THE CITY AS MFHD, MULTI-FAMILY HIGH DENSITY, ON THE FUTURE LAND USE MAP; AND PROVIDING AN EFFECTIVE DATE. PARCELS: N15A072, N15A073, AND N15A074 OWNERS: JESSICA MITCHELL AND JOHN MITCHELL JR.
13. FIRST READING OF ORDINANCE 2024-12, AN ORDINANCE OF THE CITY OF BUSHNELL, FLORIDA, DESIGNATING CERTAIN REAL PROPERTY ANNEXED INTO THE CITY AS RMF-15, MULTIPLE FAMILY HIGH DENSITY RESIDENTIAL, AND PROVIDING AN EFFECTIVE DATE. PARCELS: N15A072, N15A073, AND N15A074 OWNERS: JESSICA MITCHELL AND JOHN MITCHELL JR.
14. REQUEST FOR APPROVAL OF PROCLAMATION, A PROCLAMATION OF THE CITY OF BUSHNELL, FLORIDA RECOGNIZING THE IMPORTANCE OF THE 2024 CONVOCAION OF SEMINOLE WAR HISTORIANS.
15. RECOMMENDATION TO APPOINT WYNDOL MUSE TO FILL THE BACE (BOARD OF ADJUSTMENT AND CODE ENFORCEMENT) VACANCY CHAIR THREE (VICE-MAYOR KAREN DAVIS'S APPOINTEE).
16. APPROVAL TO SURPLUS CITY MATERIALS AND EQUIPMENT.

#### INFORMATION

1. COUNCILWOMAN MARGE THIES – CITY OF BUSHNELL RECREATION ADVISORY COMMITTEE UPDATE.

#### CORRESPONDENCE

1. THANK-YOU LETTER- FIRST BAPTIST CHURCH OF BUSHNELL

#### CITY CLERK REPORT AND REQUEST – CHRISTINA DIXON

#### CITY MANAGER/DIRECTOR OF PUBLIC WORKS REPORT AND REQUEST- MIKE EASTBURN

1. CHARITABLE DONATION POLICY DISCUSSION

#### CITY ATTORNEY REPORT AND REQUEST – FELIX ADAMS

#### STAFF REPORT AND REQUEST:

#### CUSTOMER SERVICE AND INFORMATION SYSTEMS DIRECTOR – CHRISTINA SIMMONS

1. CHILI COOKOFF AND CLASSIC CAR SHOW TO BE HELD ON SATURDAY, FEBRUARY 10, 2024 FROM 12:30 P.M. TO 4:00 P.M.
2. CUSTOMER SERVICE APPRECIATION EVENT TO BE HELD ON WEDNESDAY, FEBRUARY 21, 2024 FROM 11:00 A.M. TO 2:00 P.M.

DIRECTOR OF ZONING & CODE COMPLIANCE – KRISTIN GREEN

1. NEXT BACE MEETING TO BE HELD ON TUESDAY, FEBRUARY 13, 2024 AT 5:30 P.M.

ELECTRIC UTILITY DIRECTOR- RONALD STRICKLAND

FINANCE DIRECTOR – SHELLEY RAGAN

HUMAN RESOURCES DIRECTOR – RICARDO LAFONT

SUMTER COUNTY SHERIFF'S DEPARTMENT – LT. MICHAEL CASSIDY

CITY COUNCIL COMMENTS AND INFORMATION

DEPARTMENT REPORTS

ADJOURN REGULAR CITY COUNCIL MEETING

If any person decides to appeal any decision of the City Council, with respect to any matter considered at such meeting or hearing, he or she will need a record of such proceeding, and that, for such purpose, he or she may need to ensure that a verbatim record of the proceedings is made, which record includes the testimony and evidence upon which the appeal is to be based. Fla. Stat. Sec.



**BUSHNELL CITY COUNCIL**

**REGULAR CITY  
COUNCIL MEETING  
FEBRUARY 5, 2024  
6:00 P.M.**

**COUNCIL CHAMBERS  
117 E. JOE P. STRICKLAND, JR.  
AVENUE**



**BUSHNELL CITY COUNCIL**

**REGULAR CITY**

**COUNCIL MEETING**

**FEBRUARY 5, 2024**

**6:00 P.M.**

**COUNCIL CHAMBERS**

**117 E. JOE P. STRICKLAND, JR.**

**AVENUE**



# **CONSENT AGENDA**



# **CONSENT AGENDA**

## ***ITEM # 1***

***APPROVAL OF THE MINUTES FROM THE  
REGULAR CITY COUNCIL MEETING  
HELD ON JANUARY 8, 2024.***

MINUTES  
BUSHNELL CITY COUNCIL  
REGULAR CITY COUNCIL MEETING  
117 EAST JOE P. STRICKLAND, JR. AVENUE  
JANUARY 8, 2024  
6:00 P.M.

Mayor Simmons called the Meeting to order at 6:00 P.M. followed by the Invocation and The Pledge of Allegiance. Mayor Simmons welcomed all present and explained the manner in which to be heard during the meeting.

ROLL CALL           PRESENT:   Mayor Jessie Simmons Jr.  
  Councilwoman Karen Davis  
  Councilman Dale Swain  
  Councilwoman Marge Thies  
  Appointment of Councilman Dale Barnes

ALSO PRESENT:                   Mike Eastburn, City Manager/Director of Public Works  
  Felix Adams, City Attorney  
  Christina Dixon, City Clerk  
  Shelley Ragan, Finance Director  
  Lt. Michael Cassidy, Sumter County Sheriff's Office  
  Kristin Green, Director of Zoning & Code Compliance  
  Christina Simmons, Customer Service/Information Systems Director  
  Ricardo Lafont, HR Director  
  Ronald Strickland, Electric Director

Mayor Simmons asked City Clerk, Christina Dixon to read the agenda items

CONSENT AGENDA

1. APPROVAL OF THE MINUTES FROM THE REGULAR CITY COUNCIL MEETING HELD ON DECEMBER 4, 2023.

Motion made by Councilman Swain, and seconded by Councilwoman Davis, to approve the minutes from the Regular Council Meeting held on December 4, 2023. Motion carried 4/0.

2. APPROVAL OF THE FINANCIAL REPORTS.

Motion made by Councilman Swain, and seconded by Councilwoman Davis, to approve the Financial Reports. Motion carried 4/0.

## CITIZEN'S FORUM (LIMITED TO 3 MINUTES PER PERSON)

Joe Elliott, City of Wildwood Commissioner

Discussion Subject:

- Introduced himself as The City of Wildwood's Commissioner and MPO (Metropolitan Planning Organization) Board Member selected at large to represent Sumter Municipal Governing Boards

Allen Dorsey, 381 NW 10<sup>th</sup> Webster

Discussion Subject:

- Donation request for his nephew Jamare Dorsey to fly to Montana for a Scholarship opportunity.

Motion made by Councilman Swain, and seconded by Councilwoman Davis, to approve a donation to Allen Dorsey's nephew Jamare Dorsey in the amount of \$300.00. Motion carried 4/0.

Update: The City of Bushnell will not distribute the donation to Jamare Dorsey due to a violation of the City's charitable contribution policy. The donation will be made to Jamare Dorsey by a private party in the amount of \$300.00

## NEW BUSINESS

1. DISCUSSION OF THE SEAT-3 CITY COUNCIL VACANCY DUE TO THE RESIGNATION OF VICE-MAYOR LANCE LOWERY.

Motion made by Councilman Swain, and seconded by Councilwoman Davis, to appoint Dale Barnes to the Seat-3 City Council Vacancy due to the resignation of Vice-Mayor Lance Lowery. Motion carried 4/0.

City Clerk, Christina Dixon administered the Oath of Office to Councilman Dale Barnes.

2. ELECTION OF VICE-MAYOR.

Motion made by Councilwoman Thies, and seconded by Councilman Swain, to appoint Councilwoman Karen Davis to Vice-Mayor. Motion carried 5/0.

3. APPROVAL OF SUMTER VILLAS CLUBHOUSE FINAL PLAT.

Motion made by Councilman Swain, and seconded by Vice-Mayor Davis, to approve the Sumter Villas Clubhouse Final Plat. Motion carried 5/0.

Motion made by Councilwoman Thies, and seconded by Councilman Barnes, to read New Business Items 4-12 by title only. Motion carried 5/0.

4. SECOND AND FINAL READING OF ORDINANCE 2023-74, AN ORDINANCE OF THE CITY OF BUSHNELL, FLORIDA, ANNEXING CERTAIN REAL PROPERTY INTO THE CORPORATE LIMITS OF THE CITY BY VOLUNTARY ANNEXATION, REDEFINING THE BOUNDARIES OF THE CITY TO INCLUDE SUCH LANDS, AND PROVIDING AN EFFECTIVE DATE. PARCEL: N03-009 OWNER: JUMPER CREEK RANCH, LLC.

Motion made by Councilman Swain, and seconded by Vice-Mayor Davis, to pass Ordinance 2023-74 on the second and final reading. Roll call vote: Councilwoman Thies Yea, Councilman Barnes Yea, Vice-Mayor Davis Yea, Councilman Swain Yea, and Mayor Simmons Yea. Motion carried 5/0.

5. SECOND AND FINAL READING OF ORDINANCE 2023-75, AN ORDINANCE OF THE CITY OF BUSHNELL, FLORIDA, PROVIDING FOR A SMALL-SCALE COMPREHENSIVE PLAN AMENDMENT DESIGNATING CERTAIN REAL PROPERTY ANNEXED INTO THE CITY AS AG, AGRICULTURE, ON THE FUTURE LAND USE MAP; AND PROVIDING AN EFFECTIVE DATE. PARCEL: N03-009 OWNER: JUMPER CREEK RANCH, LLC.

Motion made by Councilman Swain, and seconded by Vice-Mayor Davis, to pass Ordinance 2023-75 on the second and final reading. Roll call vote: Councilwoman Thies Yea, Councilman Barnes Yea, Vice-Mayor Davis Yea, Councilman Swain Yea, and Mayor Simmons Yea. Motion carried 5/0.

6. SECOND AND FINAL READING OF ORDINANCE 2023-76, AN ORDINANCE OF THE CITY OF BUSHNELL, FLORIDA, DESIGNATING CERTAIN REAL PROPERTY ANNEXED INTO THE CITY AS AG, AGRICULTURE, AND PROVIDING AN EFFECTIVE DATE. PARCEL: N03-009 OWNER: JUMPER CREEK RANCH, LLC.

Motion made by Councilman Swain, and seconded by Councilwoman Thies, to pass Ordinance 2023-76 on the second and final reading. Roll call vote: Councilwoman Thies Yea, Councilman Barnes Yea, Vice-Mayor Davis Yea, Councilman Swain Yea, and Mayor Simmons Yea. Motion carried 5/0.

7. SECOND AND FINAL READING OF ORDINANCE 2023-77, AN ORDINANCE OF THE CITY OF BUSHNELL, FLORIDA, ANNEXING CERTAIN REAL PROPERTY INTO THE CORPORATE LIMITS OF THE CITY BY VOLUNTARY ANNEXATION, REDEFINING THE BOUNDARIES OF THE CITY TO INCLUDE SUCH LANDS, AND PROVIDING AN EFFECTIVE DATE. PARCEL: N03D002 OWNER: GREG MOSS REVOCABLE TRUST II

Motion made by Councilman Swain, and seconded by Vice-Mayor Davis, to pass Ordinance 2023-77 on the second and final reading. Roll call vote: Councilwoman Thies Yea, Councilman Barnes Yea, Vice-Mayor Davis Yea, Councilman Swain Yea, and Mayor Simmons Yea. Motion carried 5/0.

8. FIRST READING OF ORDINANCE 2024-01, AN ORDINANCE OF THE CITY OF BUSHNELL, FLORIDA, PROVIDING FOR A SMALL-SCALE COMPREHENSIVE PLAN AMENDMENT DESIGNATING CERTAIN REAL PROPERTY ANNEXED INTO THE CITY AS G-COMM, GENERAL COMMERCIAL, ON THE FUTURE LAND USE MAP; AND PROVIDING AN EFFECTIVE DATE. PARCEL: PORTION OF PARCEL N08D002 OWNER: GREG MOSS REVOCABLE TRUST II

James Lee, 4203 S US 301

Discussion Subject:

- Clarification of the property location and the use of the property (taxidermy and firearms shop)

Motion made by Vice-Mayor Davis, and seconded by Councilman Swain, to pass Ordinance 2024-01 on the first reading.

Mayor Simons called for a roll call vote on the motion: Councilwoman Thies Yea, Councilman Barnes Yea, Vice-Mayor Davis Yea, Councilman Swain Yea, and Mayor Simmons Yea. Motion carried 5/0.

9. FIRST READING OF ORDINANCE 2024-02, AN ORDINANCE OF THE CITY OF BUSHNELL, FLORIDA, DESIGNATING CERTAIN REAL PROPERTY ANNEXED INTO THE CITY AS C-2, GENERAL COMMERCIAL, AND PROVIDING AN EFFECTIVE DATE. PARCEL: PORTION OF PARCEL N08D002 OWNER: GREG MOSS REVOCABLE TRUST II

Motion made by Councilman Swain, and seconded by Vice-Mayor Davis, to pass Ordinance 2024-02 on the first reading. Roll call vote: Councilwoman Thies Yea, Councilman Barnes Yea, Vice-Mayor Davis Yea, Councilman Swain Yea, and Mayor Simmons Yea. Motion carried 5/0.

10. FIRST READING OF ORDINANCE 2024-03, AN ORDINANCE OF THE CITY OF BUSHNELL, FLORIDA, PROVIDING FOR A SMALL-SCALE COMPREHENSIVE PLAN AMENDMENT DESIGNATING CERTAIN REAL PROPERTY ANNEXED INTO THE CITY AS LDR, LOW DENSITY RESIDENTIAL, ON THE FUTURE LAND USE MAP; AND PROVIDING AN EFFECTIVE DATE. PARCEL: PORTION OF PARCEL N08D002 OWNER: GREG MOSS REVOCABLE TRUST II

Motion made by Vice-Mayor Davis, and seconded by Councilman Swain, to pass Ordinance 2024-03 on the first reading. Roll call vote: Councilwoman Thies Yea, Councilman Barnes Yea, Vice-Mayor Davis Yea, Councilman Swain Yea, and Mayor Simmons Yea. Motion carried 5/0.

11. FIRST READING OF ORDINANCE 2024-04, AN ORDINANCE OF THE CITY OF BUSHNELL, FLORIDA, DESIGNATING CERTAIN REAL PROPERTY ANNEXED INTO THE CITY AS RSF-1, SINGLE-FAMILY LOW DENSITY RESIDENTIAL, AND PROVIDING AN EFFECTIVE DATE. PARCEL: PORTION OF PARCEL N08D002 OWNER: GREG MOSS REVOCABLE TRUST II

Motion made by Councilman Swain, and seconded by Vice-Mayor Davis, to pass Ordinance 2024-04 on the first reading. Roll call vote: Councilwoman Thies Yea, Councilman Barnes Yea, Vice-Mayor Davis Yea, Councilman Swain Yea, and Mayor Simmons Yea. Motion carried 5/0.

12. FIRST READING OF ORDINANCE 2024-05, AN ORDINANCE OF THE CITY OF BUSHNELL, FLORIDA ADOPTING AND AMENDING THE CITY OF BUSHNELL FEE SCHEDULE SETTING FORTH FEES AND CHARGES FOR VARIOUS SERVICES PROVIDED BY THE CITY'S PLANNING AND ZONING DEPARTMENT, INCLUDING REIMBURSEMENT OF INCIDENTAL CHARGES INCURRED BY THE CITY IN PROVIDING SUCH SERVICES; PROVIDING FOR CONFLICTS; AND PROVIDING FOR AN EFFECTIVE DATE.

Motion made by Councilman Swain, and seconded by Councilwoman Thies, to pass Ordinance 2024-05 on the first reading. Roll call vote: Councilwoman Thies Yea, Councilman Barnes Yea, Vice-Mayor Davis Yea, Councilman Swain Yea, and Mayor Simmons Yea. Motion carried 5/0.

13. APPROVAL OF WOODARD AND CURRAN AGREEMENT FOR FINAL WASTEWATER TREATMENT FACILITY DESIGN.

Motion made by Councilman Swain, and seconded by Councilwoman Thies, to approve the Woodard and Curran Agreement for Final Wastewater Treatment Facility Design.

Justin Demello, Woodard & Curran  
Discussion Subject:

- Clarification- All requirements have been met for the Final Design of the Wastewater Treatment Facility Design.

Mayor Simmons called for a vote on the motion. Motion carried 5/0.

14. APPROVAL OF WOODARD AND CURRAN AGREEMENT FOR COLLECTION SYSTEM LIFT STATION UPGRADES.

Motion made by Councilman Swain, and seconded by Vice-Mayor Davis, to approve the Woodard and Curran Agreement for Collection Systems Lift Station Upgrades. Motion carried 5/0.

15. CONSIDERATION OF THE TEMPORARY ALCOHOLIC BEVERAGE APPLICATION & WAIVER OF FEES FOR CITY HALL RESTROOMS - CONNIE MAHAN REAL ESTATE GROUP - BEATS & EATS 2024

Motion made by Vice-Mayor Davis, and seconded by Councilman Swain, to approve the temporary Alcoholic Beverage Application & waiver of fees for the City Hall restrooms- Connie Mahan Real Estate Group- Beats & Eats 2024. Motion carried 5/0.

Lance Lowery, 7274 Busted Oaks Way

Discussion Subject:

- Tabled Item- Ordinance 2023-67 tabled from the December 4, 2023 City Council Meeting
- Need to put back on the table

INFORMATION

1. COUNCILWOMAN MARGE THIES – CITY OF BUSHNELL RECREATION ADVISORY COMMITTEE UPDATE.

Councilwoman Thies

Discussion Subject: Park Updates

- No meeting in November and December
- Next meeting will be January 18<sup>th</sup> at 11:00 A.M. in the City Council Chambers, the public is invited to attend

CORRESPONDENCE

CITY CLERK REPORT AND REQUEST – CHRISTINA DIXON

CITY MANAGER/DIRECTOR OF PUBLIC WORKS REPORT AND REQUEST- MIKE EASTBURN

1. INVITATION TO THE CITY OF BUSHNELL’S ANNUAL ARBOR DAY CELEBRATION, FRIDAY, JANUARY 26, 2024 AT 10:00 AM.

City Manager/Director of Public Works, Mike Eastburn

Discussion Subject:

- Reminder: Invitation to the City of Bushnell's Annual Arbor Day Celebration, Friday, January 26, 2024 at 10:00 AM.

CITY ATTORNEY REPORT AND REQUEST – FELIX ADAMS

STAFF REPORT AND REQUEST:

CUSTOMER SERVICE AND INFORMATION SYSTEMS DIRECTOR – CHRISTINA SIMMONS

DIRECTOR OF ZONING & CODE COMPLIANCE – KRISTIN GREEN

1. NEXT BACE MEETING TO BE HELD ON TUESDAY, JANUARY 9, 2024 AT 5:30 P.M.

Director of Zoning, Kristin Green

Discussion Subject:

- Reminder: BACE Meeting on Tuesday, January 9, 2024 at 5:30 P.M.
2. RESIGNATION LETTER FROM ED SLATE FROM THE BOARD OF ADJUSTMENT AND CODE ENFORCEMENT.

Director of Zoning, Kristin Green

Discussion Subject:

- Update: Resignation letter from Ed Slate from the Board of Adjustment and Code Enforcement Board (Vice-Mayor Davis's appointment)

ELECTRIC UTILITY DIRECTOR- RONALD STRICKLAND

FINANCE DIRECTOR – SHELLEY RAGAN

1. NOTIFICATION OF "CERTIFICATE OF ACHIEVEMENT FOR EXCELLENCE IN FINANCIAL REPORTING" FOR FY2022.

Finance Director, Shelley Ragan

Discussion Subject:

- Update: Notification of "Certificate of Achievement for Excellence in Financial Reporting" for FY2022.

## HUMAN RESOURCES DIRECTOR – RICARDO LAFONT

Micah Adams, Adams & Adams City Attorney

Discussion Subject:

- Tabled Item- Ordinance 2023-67

Motion made by Councilman Barnes, and seconded by Councilwoman Thies, to remove Tabled Item- Ordinance 2023-67 from the table for consideration. Motion carried 5/0.

Motion made by Councilman Barnes, and seconded by Vice-Mayor Davis, to postpone the removal of Tabled Item- Ordinance 2023-67's consideration to the next City Council meeting date of February 5, 2024. Motion carried 5/0.

## SUMTER COUNTY SHERIFF'S DEPARTMENT – LT. MICHAEL CASSIDY

### CITY COUNCIL COMMENTS AND INFORMATION

#### DEPARTMENT REPORTS

#### ADJOURN REGULAR CITY COUNCIL MEETING

Motion made by Councilman Swain, and seconded by Councilwoman Thies, to adjourn the City Council Meeting. Motion carried 5/0.

If any person decides to appeal any decision of the City Council, with respect to any matter considered at such meeting or hearing, he or she will need a record of such proceeding, and that, for such purpose, he or she may need to ensure that a verbatim record of the proceedings is made, which record includes the testimony and evidence upon which the appeal is to be based. Fla. Stat. Sec.



# **CONSENT AGENDA**

## ***ITEM # 2***

### ***APPROVAL OF THE FINANCIAL REPORTS.***

**CITY OF BUSHNELL**  
**SCHEDULE OF CHECKING ACCOUNTS**

<b>ACCOUNT NAMES</b>	<b>Oct-23</b>	<b>Nov-23</b>	<b>Dec-23</b>
	<b>11/27/2023</b>	<b>12/20/2023</b>	<b>1/22/2024</b>
<b><i>POOLED CASH</i></b>			
General	6,160,562.14	6,798,036.39	7,114,175.40
Electric	2,517,991.40	2,724,077.92	2,573,104.12
Water	1,874,933.52	1,889,908.69	1,897,173.45
Wastewater	616,865.04	495,728.89	326,530.81
Sanitation	716,551.79	741,522.03	755,682.89
Cemetery	79,442.13	77,581.50	82,021.92
<b>TOTAL POOLED ACCT BAL</b>	<b>11,966,346.02</b>	<b>12,726,855.42</b>	<b>12,748,688.59</b>
<b><i>RESTRICTED ACCOUNTS</i></b>			
Regular Employee Pension Plan	4,378,718.36	4,378,718.36	4,726,238.78
Community Trust Fund Reserve Acct.	513,432.03	513,432.03	513,432.03
Community Trust Fund Council Committed	1,358,618.57	1,358,618.57	1,358,618.57
League Fees	14,046.12	14,046.12	14,046.12
Other Special Event Fees	0.00	0.00	0.00
Cemetery Cert of Deposits	408,953.01	408,953.01	408,953.01
Wastewater Bond Reserve Accts	2,887.96	2,887.96	2,887.96
Wastewater CRC Reserve Account	399,187.00	399,187.00	399,187.00
Water CRC Reserve Account	142,875.00	142,875.00	142,875.00
Water SRF Loan Debt Service Acct.	12,770.85	12,770.85	12,770.85
Water Bond Reserve Accts	2,636.25	2,636.25	2,636.25
Meter Deposit Account	830,539.62	834,375.21	830,712.45
Electric Rate Stabilization	77,987.82	77,987.82	77,987.82
<b>TOTAL RESTRICTED BALANCE</b>	<b>8,142,652.59</b>	<b>8,146,488.18</b>	<b>8,490,345.84</b>
<b><i>STATE BOARD OF ADMINISTRATION</i></b>			
Electric Pool A	134,023.21	134,644.54	135,284.89
Utility Tax Pool A	659.29	662.34	665.49
R & R Investment Pool A	324,410.84	325,914.83	327,464.83
<b>TOTAL SBA ACCTS BAL</b>	<b>459,093.34</b>	<b>461,221.71</b>	<b>463,415.21</b>
<b>BALANCE FOR ALL ACCTS</b>	<b>20,568,091.95</b>	<b>21,334,565.31</b>	<b>21,702,449.64</b>

**City of Bushnell**  
**DECEMBER 2023 GENERAL FUND REVENUE-EXPENSE REPORT**

01/22/2024  
01:49 PM

**Revenue Account Range:** 001-311-1000 to 001-389-1000

**Include Non-Anticipated:** Yes

**Year To Date As Of:** 12/31/23

**Expend Account Range:** 001-1100-000-0000 to 001-8200-582-7213

**Include Non-Budget:** No

**Current Period:** 12/01/23 to 12/31/23

**Print Zero YTD Activity:** No

**Prior Year:** 12/01/22 to 12/31/22

<i>Description ( Revenue )</i>	<i>Prior Yr Rev</i>	<i>Anticipated</i>	<i>Curr Rev</i>	<i>YTD Rev</i>	<i>Excess/Deficit</i>	<i>% Real</i>
TAXES- REAL & PERSONAL PROPERTY	355,564.13	747,771.00	366,797.65	566,787.60	180,983.40 -	76
LOCAL GOVERNMENT SALES SUR TAX - DISC	38,163.15	561,792.00	34,670.36	95,139.83	466,652.17 -	17
FRANCHISE TAX - ELECTRIC	1,399.23	18,452.00	1,647.93	3,526.59	14,925.41 -	19
CITY UTILITIES SERVICE TAX	44,982.82	633,548.00	40,874.11	121,251.92	512,296.08 -	19
UTILITY SERVICE TAX - ELECTRIC	1,478.94	19,514.00	2,161.31	4,583.22	14,930.78 -	23
COMMUNICATION SERVICE TAX	12,432.77	125,259.00	11,602.40	23,225.19	102,033.81 -	19
UTILITY SERVICE TAX - GAS	5,088.20	61,624.00	1,691.05	5,720.79	55,903.21 -	9
LAND DEVELOPMENT FEES	30.00	17,177.00	620.00	2,762.50	14,414.50 -	16
LAND DEVELOPMENT FEES - BUILDING PERM	1,601.37	82,530.00	7,955.06	25,597.47	56,932.53 -	31
SAFETY GRANT PROCEEDS	0.00	1,500.00	0.00	0.00	1,500.00 -	0
INSURANCE PROCEEDS	0.00	0.00	0.00	440.25	440.25	0
FRDAP GRANT PROCEEDS	0.00	300,000.00	0.00	0.00	300,000.00 -	0
CDBG GRANT PROCEEDS	270,092.98	0.00	0.00	0.00	0.00	0
CDBG GRANT PROCEEDS - HOUSING GRANT	0.00	700,000.00	0.00	0.00	700,000.00 -	0
DEP VULNERABILITY STUDY GRANT PROCEE	0.00	34,000.00	0.00	0.00	34,000.00 -	0
STATE REVENUE SHARING	10,660.84	148,568.00	12,140.15	24,280.29	124,287.71 -	16
MOBILE HOME LICENSES	2,126.00	6,795.00	1,567.47	2,944.09	3,850.91 -	43
ALCOHOL BEVERAGE LICENSES	0.00	3,822.00	0.00	3,607.87	214.13 -	94
STATE OF FL 7 CENT SALES TAX	25,809.70	244,250.00	23,477.52	47,335.76	196,914.24 -	19
STATE HIGHWAY SIGNAL AND LIGHTING MAINT	0.00	16,232.00	0.00	0.00	16,232.00 -	0
SUMTER CO. LOCAL OPTION FUEL TAX	11,475.10	143,245.00	15,798.69	28,629.48	114,615.52 -	20
CONTRIBUTIONS FROM CITIZENS/ORGANIZA	151.15	0.00	0.00	0.00	0.00	0
SPECIAL EVENTS (FALL FEST)	0.00	24,287.00	0.00	19,150.00	5,137.00 -	79
OTHER SPECIAL EVENTS FEES	1,800.00	0.00	3,226.00	4,526.00	4,526.00	0
PARKS AND RECREATION LEAGUE FEE	150.00	6,595.00	360.00	2,102.50	4,492.50 -	32

**City of Bushnell**  
**DECEMBER 2023 GENERAL FUND REVENUE-EXPENSE REPORT**

01/22/2024  
01:49 PM

<i>Description ( Revenue )</i>	<i>Prior Yr Rev</i>	<i>Anticipated</i>	<i>Curr Rev</i>	<i>YTD Rev</i>	<i>Excess/Deficit</i>	<i>% Real</i>
FINES & FORFEITURES	980.73	12,198.00	348.90	1,648.04	10,549.96 -	14
POLICE EDUCATION	68.00	785.00	40.00	115.57	669.43 -	15
MISCELLANEOUS REVENUES	1,215.93	1,937.00	0.00	20.00	1,917.00 -	1
INTEREST	3,393.74	20,867.00	4,364.99	12,258.66	8,608.34 -	59
RENT - COMM BUILDING/BALL FIELDS	200.00	6,300.00	1,025.00	1,925.00	4,375.00 -	31
RENTAL - TOWER SPACE	0.00	41,200.00	3,433.33	6,866.66	34,333.34 -	17
COMMUNITY TRUST FUND FEES (ACMS)	0.00	2,098,966.00	0.00	0.00	2,098,966.00 -	0
<b>GENERAL FUND Revenue Totals</b>	<b>788,864.78</b>	<b>6,079,214.00</b>	<b>533,801.92</b>	<b>1,004,445.28</b>	<b>5,074,768.72 -</b>	<b>16</b>

<i>Description ( Expenditure )</i>	<i>Prior Yr Expd</i>	<i>Budgeted</i>	<i>Current Expd</i>	<i>YTD Expended</i>	<i>Unexpended</i>	<i>% Expd</i>
1100 LEGISLATIVE	3,737.42	36,867.00	3,498.92	8,667.86	28,199.14	24
1300 ADMINISTRATIVE	67,919.15	1,884,939.45	75,396.53	201,462.51	1,683,476.94	11
1400 LEGAL COUNCIL	2,010.75	25,553.00	2,129.38	6,388.14	19,164.86	25
2100 POLICE	66,805.34	651,989.00	54,315.76	162,947.28	489,041.72	25
2400 CODE COMPLIANCE	28,309.95	470,200.00	37,284.38	109,899.49	360,300.51	23
4100 STREET	43,002.65	565,997.00	23,513.39	81,870.33	484,126.67	14
7100 LIBRARY	126.92	1,930.00	182.47	517.23	1,412.77	27
7200 PARKS & RECREATION	26,109.85	1,007,583.00	39,662.67	107,409.51	900,173.49	11
7400 SPECIAL EVENTS	3,084.44	43,019.00	9,127.47	70,253.52	27,234.52 -	163
8200 REDEMPTION OF LONG TERM DEBT	0.00	234,832.00	0.00	110,836.62	123,995.38	47
<b>GENERAL FUND Expenditure Totals</b>	<b>241,106.47</b>	<b>4,922,909.45</b>	<b>245,110.97</b>	<b>860,252.49</b>	<b>4,062,656.96</b>	<b>17</b>

001 GENERAL FUND	Prior	Current	YTD
Revenues:	788,864.78	533,801.92	1,004,445.28
Expenditures:	241,106.47	245,110.97	860,252.49
Net Income:	547,758.31	288,690.95	144,192.79

**City of Bushnell**  
**DECEMBER 2023 CEMETERY FUND REVENUE-EXPENSE REPORT**

01/22/2024  
01:51 PM

**Revenue Account Range:** 131-360-0000 to 131-389-1000

**Expend Account Range:** 131-3900-000-0000 to 131-3900-539-6400

**Print Zero YTD Activity:** No

**Include Non-Anticipated:** Yes

**Include Non-Budget:** No

**Year To Date As Of:** 12/31/23

**Current Period:** 12/01/23 to 12/31/23

**Prior Year:** 12/01/22 to 12/31/22

<u>Description ( Revenue )</u>	<u>Prior Yr Rev</u>	<u>Anticipated</u>	<u>Curr Rev</u>	<u>YTD Rev</u>	<u>Excess/Deficit</u>	<u>% Real</u>
INTEREST	3,149.43	9,705.00	5,716.61	5,717.93	3,987.07 -	59
SALE OF CEMETERY LOTS	1,000.00	6,000.00	0.00	500.00	5,500.00 -	8
CONTRIBUTIONS	0.00	6,272.00	0.00	200.00	6,072.00 -	3
CASH CARRIED FORTH	0.00	73,051.00	0.00	0.00	73,051.00 -	0
<b>CEMETERY FUND Revenue Totals</b>	<b>4,149.43</b>	<b>95,028.00</b>	<b>5,716.61</b>	<b>6,417.93</b>	<b>88,610.07 -</b>	<b>6</b>

<u>Description ( Expenditure )</u>	<u>Prior Yr Expd</u>	<u>Budgeted</u>	<u>Current Expd</u>	<u>YTD Expended</u>	<u>Unexpended</u>	<u>% Expd</u>
CEMETERIES:	0.00	0.00	0.00	0.00	0.00	0
CONTRACTUAL SERVICES	1,400.00	28,578.00	770.00	3,605.00	24,973.00	13
POSTAGE AND FREIGHT	0.00	200.00	0.00	0.00	200.00	0
UTILITY SERVICES	208.85	3,000.00	222.38	669.20	2,330.80	22
REPAIR & MAINTENANCE	0.00	3,000.00	0.00	55.00	2,945.00	2
OTHER CURRENT CHARGES	0.00	50.00	0.00	0.00	50.00	0
OPERATING SUPPLIES	0.00	50.00	0.00	0.00	50.00	0
REPURCHASE OF LOTS	0.00	150.00	0.00	0.00	150.00	0
CAPITAL OUTLAY	0.00	60,000.00	0.00	0.00	60,000.00	0
<b>CEMETERY FUND Expenditure Totals</b>	<b>1,608.85</b>	<b>95,028.00</b>	<b>992.38</b>	<b>4,329.20</b>	<b>90,698.80</b>	<b>5</b>

<b>131 CEMETERY FUND</b>	<b>Prior</b>	<b>Current</b>	<b>YTD</b>
<b>Revenues:</b>	<b>4,149.43</b>	<b>5,716.61</b>	<b>6,417.93</b>
<b>Expenditures:</b>	<b>1,608.85</b>	<b>992.38</b>	<b>4,329.20</b>
<b>Net Income:</b>	<b>2,540.58</b>	<b>4,724.23</b>	<b>2,088.73</b>

**City of Bushnell**  
**DECEMBER 2023 ELECTRIC FUND REVENUE-EXPENSE REPORT**

01/22/2024  
01:53 PM

**Revenue Account Range:** 410-314-1200 to 410-389-7000

**Include Non-Anticipated:** Yes

**Year To Date As Of:** 12/31/23

**Expend Account Range:** 410-4120-000-0000 to 412-4120-582-7320

**Include Non-Budget:** No

**Current Period:** 12/01/23 to 12/31/23

**Print Zero YTD Activity:** No

**Prior Year:** 12/01/22 to 12/31/22

<u>Description ( Revenue )</u>	<u>Prior Yr Rev</u>	<u>Anticipated</u>	<u>Curr Rev</u>	<u>YTD Rev</u>	<u>Excess/Deficit</u>	<u>% Real</u>
CITY SURCHARGE	1,573.05	18,352.00	1,509.89	4,399.33	13,952.67 -	24
SAFETY GRANT PROCEEDS	0.00	1,500.00	0.00	0.00	1,500.00 -	0
INSURANCE PROCEEDS	0.00	0.00	1,160.94	0.00	0.00	0
RESIDENTIAL ELECTRIC SALES	78,588.60	1,269,804.00	88,133.51	254,211.72	1,015,592.28 -	20
P.C.A. RESIDENTIAL ELECT. SALES	51,699.39	653,214.00	25,244.30	85,266.15	567,947.85 -	13
COMMERCIAL NON-DEMAND SALES	90,930.21	1,356,313.00	98,150.63	297,536.91	1,058,776.09 -	22
P.C.A. COMM. NON-DEMAND SALES	64,846.81	678,458.00	30,076.55	106,005.26	572,452.74 -	16
COMMERCIAL KWH DEMAND SALES	121,858.24	1,738,419.00	156,199.03	468,782.26	1,269,636.74 -	27
P.C.A. COMMERCIAL KWH DEMAND SALES	146,365.10	1,525,514.00	63,507.36	220,034.99	1,305,479.01 -	14
HIGH LOAD CREDIT FACTOR	143.82 -	0.00	78.30 -	160.02 -	160.02 -	0
COMMERCIAL KW REVENUE	35,121.61	469,429.00	50,889.98	139,124.16	330,304.84 -	30
PRIVATE AREA LIGHTS	4,770.85	54,067.00	4,747.20	12,685.38	41,381.62 -	23
CONTRIBUTION IN AID OF CONSTRUCTION	0.00	0.00	0.00	354.75	354.75	0
PENALTIES AND RECONNECTS	3,378.61	44,556.00	2,265.76	6,505.65	38,050.35 -	15
MISCELLANEOUS REVENUES	30.00	360.00	30.00	90.00	270.00 -	25
MISCELLANEOUS - NSF FEE	60.00	260.00	60.00	100.00	160.00 -	38
MISC. REV. (SERVICE CHARGE)	50.00	275.00	0.00	0.00	275.00 -	0
MISC. REV. (POLE RENTAL)	0.00	17,279.00	0.00	0.00	17,279.00 -	0
INSTALLATION FEE	0.00	5,000.00	0.00	300.00	4,700.00 -	6
INTEREST	187.19	2,691.00	1,578.08	4,770.38	2,079.38	177
INTEREST SBA	1,598.69	19,111.00	2,190.35	6,487.47	12,623.53 -	34
INTEREST EARNED (FMPA POOLED LOAN)	0.00	0.00	1,394.84	1,394.84	1,394.84	0
<b>ELECTRIC UTILITY FUND Revenue Totals</b>	<b>600,914.53</b>	<b>7,854,602.00</b>	<b>527,060.12</b>	<b>1,607,889.23</b>	<b>6,246,712.77 -</b>	<b>20</b>

**City of Bushnell**  
**DECEMBER 2023 ELECTRIC FUND REVENUE-EXPENSE REPORT**

01/22/2024  
01:53 PM

<u>Description ( Expenditure )</u>	<u>Prior Yr Expd</u>	<u>Budgeted</u>	<u>Current Expd</u>	<u>YTD Expended</u>	<u>Unexpended</u>	<u>% Expd</u>
ELECTRIC:	0.00	0.00	0.00	0.00	0.00	0
EXECUTIVE SALARIES	0.00	95,128.00	7,668.60	20,213.65	74,914.35	21
REGULAR SALARIES	41,028.14	501,428.00	47,451.87	121,128.17	380,299.83	24
ON CALL SALARIES	0.00	13,803.00	0.00	0.00	13,803.00	0
OTHER SALARIES, OT, HOLIDAY	106.26	9,026.00	1,502.74	9,059.20	33.20 -	100
SPECIFIED COMPENSATION	0.00	4,500.00	0.00	0.00	4,500.00	0
FICA TAXES	2,579.11	38,681.00	3,506.70	9,956.95	28,724.05	26
MEDICARE TAXES	619.59	9,046.00	820.13	2,328.63	6,717.37	26
FRS RETIREMENT CONTRIBUTION	0.00	0.00	1,219.27	3,448.01	3,448.01 -	0
REGULAR EMPLOYEE PENSION PLAN REPP	2,692.53	33,808.00	3,353.70	10,061.10	23,746.90	30
DEFERRED COMP-CITY SHARE	46.21	721.00	148.92	254.81	466.19	35
REGULAR EMPLOYEE DEFINED CONTRIBUTI	1,245.44	25,156.00	2,109.05	4,513.96	20,642.04	18
GROUP INSURANCE	17,751.86	79,073.00	6,880.22	19,088.25	59,984.75	24
GROUP INSURANCE (DEPENDENT)	4,826.55	22,514.00	4,058.91	6,457.69	16,056.31	29
GROUP INSURANCE (RETIREEES)	906.03	6,246.00	498.47	1,495.41	4,750.59	24
GROUP INSURANCE HRA	1,297.88	18,000.00	1,712.10	2,778.38	15,221.62	15
WORKMEN'S COMPENSATION INSURANCE	865.89	5,200.00	1,296.51	2,593.02	2,606.98	50
PROFESSIONAL SERVICES	0.00	10,000.00	388.00	388.00	9,612.00	4
ACCOUNTING & AUDITING	0.00	29,475.00	0.00	5,906.25	23,568.75	20
CONTRACTUAL SERVICES	2,501.65	170,572.00	2,550.26	6,628.62	163,943.38	4
IT SUPPORT CONTRACTS	1,395.30	39,238.00	3,396.61	17,196.91	22,041.09	44
TRAVEL PER DIEM	85.88	5,500.00	149.48	567.63	4,932.37	10
COMMUNICATION SERVICES	434.68	6,500.00	437.17	1,269.12	5,230.88	20
POSTAGE AND FREIGHT	775.00	6,500.00	845.00	4,333.11	2,166.89	67
UTILITY SERVICES	419.95	10,000.00	478.27	1,533.74	8,466.26	15
RENTALS	0.00	5,000.00	0.00	0.00	5,000.00	0
GENERAL INSURANCE	4,483.71	29,858.00	7,137.98	14,275.96	15,582.04	48
REPAIR & MAINTENANCE	2,194.81	78,000.00	86.66	496.50	77,503.50	1

**City of Bushnell**  
**DECEMBER 2023 ELECTRIC FUND REVENUE-EXPENSE REPORT**

01/22/2024  
01:53 PM

<i>Description ( Expenditure )</i>	<i>Prior Yr Expd</i>	<i>Budgeted</i>	<i>Current Expd</i>	<i>YTD Expended</i>	<i>Unexpended</i>	<i>% Expd</i>
OTHER CURRENT CHARGES	298.80	8,000.00	1,204.66	4,133.21	3,866.79	52
OFFICE SUPPLIES	0.00	500.00	0.00	0.00	500.00	0
OPERATING SUPPLIES	2,813.38	30,575.00	1,003.93	9,814.44	20,760.56	32
IT OPERATING SUPPLIES	0.00	4,230.00	0.00	708.39	3,521.61	17
OPERATING SUPPLIES - FUEL	804.97	16,000.00	991.71	3,303.91	12,696.09	21
SMALL TOOLS AND EQUIPMENT	0.00	10,000.00	840.00	2,205.92	7,794.08	22
SAFETY EQUIPMENT	0.00	7,000.00	0.00	1,322.63	5,677.37	19
IT LICENSES	1,193.05	22,066.00	637.24	1,071.50	20,994.50	5
BOOKS, PUB, SUBS, & MEMBERSHIPS	0.00	10,000.00	0.00	9,387.00	613.00	94
TRAINING	750.24	15,000.00	396.35	1,864.05	13,135.95	12
DEMAND & ENERGY CHARGE	454,948.52	5,718,728.00	343,650.91	675,441.14	5,043,286.86	12
BAD DEBT EXPENSE	107.61 -	0.00	3.20 -	53.20 -	53.20	0
INTEREST (SECO PERMANENT FINANCING)	88,906.77	167,023.00	84,607.08	84,607.08	82,415.92	51
FMPA POOLED LOAN FEES	3,050.00	7,000.00	3,050.00	3,050.00	3,950.00	44
<b>ELECTRIC UTILITY FUND Expenditure Total</b>	<b>638,914.59</b>	<b>7,269,095.00</b>	<b>534,075.30</b>	<b>1,062,829.14</b>	<b>6,206,265.86</b>	<b>15</b>

<b>410 ELECTRIC UTILITY FUND</b>	<b>Prior</b>	<b>Current</b>	<b>YTD</b>
<b>Revenues:</b>	<b>600,914.53</b>	<b>527,060.12</b>	<b>1,607,889.23</b>
<b>Expenditures:</b>	<b>638,914.59</b>	<b>534,075.30</b>	<b>1,062,829.14</b>
<b>Net Income:</b>	<b>38,000.06 -</b>	<b>7,015.18 -</b>	<b>545,060.09</b>

<b>Grand Totals</b>	<b>Prior</b>	<b>Current</b>	<b>YTD</b>
<b>Revenues:</b>	<b>600,914.53</b>	<b>527,060.12</b>	<b>1,607,889.23</b>
<b>Expenditures:</b>	<b>638,914.59</b>	<b>534,075.30</b>	<b>1,062,829.14</b>

**City of Bushnell**  
**DECEMBER 2023 WATER FUND REVENUE-EXPENSE REPORT**

01/22/2024  
01:54 PM

**Revenue Account Range:** 420-314-1200 to 420-389-7000

**Include Non-Anticipated:** Yes

**Year To Date As Of:** 12/31/23

**Expend Account Range:** 420-4220-000-0000 to 420-4220-582-7208

**Include Non-Budget:** No

**Current Period:** 12/01/23 to 12/31/23

**Print Zero YTD Activity:** No

**Prior Year:** 12/01/22 to 12/31/22

<u>Description ( Revenue )</u>	<u>Prior Yr Rev</u>	<u>Anticipated</u>	<u>Curr Rev</u>	<u>YTD Rev</u>	<u>Excess/Deficit</u>	<u>% Real</u>
CITY UTILITIES SURCHARGE	1,331.17	20,070.00	1,765.49	5,669.65	14,400.35 -	28
SAFETY GRANT PROCEEDS	0.00	100.00	0.00	0.00	100.00 -	0
FDEP SRF DESIGN GRANT/LOAN	0.00	655,400.00	0.00	0.00	655,400.00 -	0
CONTRIBUTION IN AID OF CONSTRUCTION	0.00	0.00	0.00	1,925.50	1,925.50	0
RESIDENTIAL WATER SALES	22,681.34	346,966.00	26,242.44	76,773.48	270,192.52 -	22
COMMERCIAL WATER SALES	44,458.26	690,679.00	63,077.74	173,287.80	517,391.20 -	25
BACKFLOW PREVENTOR CHARGE	0.00	5,275.00	0.00	0.00	5,275.00 -	0
PENALTIES & RECONNECTION FEES	476.91	5,960.00	1,317.43	1,974.92	3,985.08 -	33
WATER CONNECTION FEES	361.55	4,000.00	0.00	1,261.16	2,738.84 -	32
OTHER WATER REVENUES	1,630.00	13,442.00	1,830.00	4,970.00	8,472.00 -	37
CAPACITY RESERVATION CHARGE	0.00	0.00	3,366.00	219,366.00	219,366.00	0
MISCELLANEOUS REVENUES	0.00	0.00	400.00	5,397.54	5,397.54	0
MISCELLANEOUS - NSF	0.00	60.00	0.00	0.00	60.00 -	0
INTEREST	1,094.51	12,041.00	1,164.89	3,461.68	8,579.32 -	29
<b>WATER UTILITY FUND Revenue Totals</b>	<b>72,033.74</b>	<b>1,753,993.00</b>	<b>99,163.99</b>	<b>494,087.73</b>	<b>1,259,905.27 -</b>	<b>28</b>

<u>Description ( Expenditure )</u>	<u>Prior Yr Expd</u>	<u>Budgeted</u>	<u>Current Expd</u>	<u>YTD Expended</u>	<u>Unexpended</u>	<u>% Expd</u>
WATER UTILITY:	0.00	0.00	0.00	0.00	0.00	0
REGULAR SALARIES	21,350.40	332,349.00	26,041.27	77,667.74	254,681.26	23
ON CALL SALARIES	0.00	5,423.00	0.00	0.00	5,423.00	0
OTHER SALARIES, OT. HOLIDAY	2,534.38	8,305.00	3,470.74	10,636.07	2,331.07 -	128
SPECIFIED COMPENSATION	0.00	7,160.00	0.00	0.00	7,160.00	0
FICA TAXES	1,095.94	21,457.00	1,415.51	4,632.21	16,824.79	22
MEDICARE TAXES	258.59	5,018.00	331.04	1,083.32	3,934.68	22
REGULAR EMPLOYEE PENSION PLAN REPP	458.94	7,739.00	737.68	2,213.04	5,525.96	29

**City of Bushnell**  
**DECEMBER 2023 WATER FUND REVENUE-EXPENSE REPORT**

01/22/2024  
01:54 PM

<i>Description ( Expenditure )</i>	<i>Prior Yr Expd</i>	<i>Budgeted</i>	<i>Current Expd</i>	<i>YTD Expended</i>	<i>Unexpended</i>	<i>% Expd</i>
DEFERRED COMP-CITY SHARE	46.23	814.00	118.82	256.24	557.76	31
REGULAR EMPLOYEE DEFINED CONTRIBUTI	1,067.10	7,739.00	6,089.34	12,366.19	4,627.19 -	160
GROUP INSURANCE	10,382.02	52,203.00	4,140.86	15,098.44	37,104.56	29
GROUP INSURANCE (DEPENDENT)	2,315.55	11,722.00	1,022.79	3,068.37	8,653.63	26
GROUP INSURANCE (RETIREE)	427.95	1,916.00	153.90	461.70	1,454.30	24
GROUP INSURANCE HRA	823.53	10,000.00	1,141.40	1,852.25	8,147.75	19
WORKMEN'S COMPENSATION INSURANCE	1,051.49	5,351.00	370.43	740.86	4,610.14	14
PROFESSIONAL SERVICES	0.00	10,000.00	0.00	0.00	10,000.00	0
PROFESSIONAL SERV FDEP SRF PLANNING	0.00	655,400.00	0.00	0.00	655,400.00	0
ACCOUNTING & AUDITING	0.00	4,595.00	0.00	918.75	3,676.25	20
CONTRACTUAL SERVICES	1,180.15	60,572.00	2,434.26	9,973.73	50,598.27	16
IT SUPPORT CONTRACTS	155.03	4,700.00	1,635.30	3,107.54	1,592.46	66
TRAVEL PER DIEM	85.88	1,800.00	0.00	0.00	1,800.00	0
COMMUNICATION SERVICES	288.99	6,000.00	431.54	1,336.06	4,663.94	22
POSTAGE AND FREIGHT	175.00	6,500.00	125.00	1,275.00	5,225.00	20
UTILITY SERVICES	3,405.87	55,000.00	2,853.77	9,598.34	45,401.66	17
RENTALS	0.00	1,000.00	0.00	0.00	1,000.00	0
GENERAL INSURANCE	1,281.06	8,531.00	2,039.42	4,357.78	4,173.22	51
REPAIR & MAINTENANCE	520.19	40,000.00	1,864.55	8,990.00	31,010.00	22
OTHER CURRENT CHARGES	4,138.56	29,085.00	889.24	3,011.63	26,073.37	10
OFFICE SUPPLIES	0.00	500.00	0.00	0.00	500.00	0
OPERATING SUPPLIES	2,129.06	32,575.00	1,700.99	8,096.12	24,478.88	25
IT OPERATING SUPPLIES	0.00	470.00	0.00	472.26	2.26 -	100
OPERATING SUPPLIES - FUEL	860.18	13,000.00	730.95	2,518.28	10,481.72	19
SMALL TOOLS AND EQUIPMENT	0.00	8,000.00	449.42	1,079.75	6,920.25	14
SAFETY EQUIPMENT	0.00	750.00	0.00	0.00	750.00	0
OPERATING SUPPLIES - WATER TREAT	4,046.03	45,000.00	2,979.25	12,755.26	32,244.74	28
IT LICENSES	132.55	2,452.00	70.81	889.07	1,562.93	36

**City of Bushnell**  
**DECEMBER 2023 WATER FUND REVENUE-EXPENSE REPORT**

01/22/2024  
01:54 PM

<u>Description ( Expenditure )</u>	<u>Prior Yr Expd</u>	<u>Budgeted</u>	<u>Current Expd</u>	<u>YTD Expended</u>	<u>Unexpended</u>	<u>% Expd</u>
BOOKS, PUB, SUBS, & MEMBERSHIPS	0.00	2,000.00	0.00	0.00	2,000.00	0
EDUCATION	0.00	9,550.00	0.00	325.00	9,225.00	3
BAD DEBT EXPENSE	61.92 -	0.00	0.00	0.00	0.00	0
SRF SR48 UTILITY RELOCATION INTEREST	0.00	3,484.00	0.00	1,773.23	1,710.77	51
DWSRF ELEV TK/COMPANION 600400/600401	0.00	1,215.00	0.00	0.00	1,215.00	0
2017 WATER & SEWER BOND INTEREST	0.00	20,249.00	0.00	10,254.30	9,994.70	51
SRF DW600430 INTEREST - FAC MASTER PL	0.00	0.00	0.00	764.78	764.78 -	0
SRF DW600430 SERVICE FEE EXPENSE	0.00	0.00	0.00	5,560.00	5,560.00 -	0
<b>WATER UTILITY FUND Expenditure Totals</b>	<b>60,148.75</b>	<b>1,499,624.00</b>	<b>63,238.28</b>	<b>217,133.31</b>	<b>1,282,490.69</b>	<b>14</b>

<b>420 WATER UTILITY FUND</b>	<b>Prior</b>	<b>Current</b>	<b>YTD</b>
<b>Revenues:</b>	<b>72,033.74</b>	<b>99,163.99</b>	<b>494,087.73</b>
<b>Expenditures:</b>	<b>60,148.75</b>	<b>63,238.28</b>	<b>217,133.31</b>
<b>Net Income:</b>	<b>11,884.99</b>	<b>35,925.71</b>	<b>276,954.42</b>

<b>Grand Totals</b>	<b>Prior</b>	<b>Current</b>	<b>YTD</b>
<b>Revenues:</b>	<b>72,033.74</b>	<b>99,163.99</b>	<b>494,087.73</b>
<b>Expenditures:</b>	<b>60,148.75</b>	<b>63,238.28</b>	<b>217,133.31</b>
<b>Net Income:</b>	<b>11,884.99</b>	<b>35,925.71</b>	<b>276,954.42</b>

**City of Bushnell**  
**DECEMBER 2023 WASTEWATER FUND REVENUE-EXPENSE REPO**

01/22/2024  
01:55 PM

**Revenue Account Range:** 425-314-1200 to 425-389-7000

**Include Non-Anticipated:** Yes

**Year To Date As Of:** 12/31/23

**Expend Account Range:** 425-4250-000-0000 to 425-4250-582-7208

**Include Non-Budget:** No

**Current Period:** 12/01/23 to 12/31/23

**Print Zero YTD Activity:** No

**Prior Year:** 12/01/22 to 12/31/22

<u>Description ( Revenue )</u>	<u>Prior Yr Rev</u>	<u>Anticipated</u>	<u>Curr Rev</u>	<u>YTD Rev</u>	<u>Excess/Deficit</u>	<u>% Real</u>
CITY SURCHARGE	2,246.28	0.00	2,890.08	7,832.13	7,832.13	0
WASTEWATER SURCHARGE	0.00	32,225.00	0.00	0.00	32,225.00 -	0
SAFETY GRANT PROCEEDS	0.00	799.00	0.00	0.00	799.00 -	0
SPECIAL APPROPRIATIONS	0.00	0.00	0.00	247,307.00 -	247,307.00 -	0
FDEP SRF PLANNING GRANT/LOAN	10,350.00	0.00	0.00	0.00	0.00	0
CDBG GRANT REVENUES	7,315.00	0.00	0.00	0.00	0.00	0
PENALTIES AND RECONNECTS	480.79	6,454.00	1,098.14	1,558.34	4,895.66 -	24
CAPACITY RESERVATION CHARGE	0.00	0.00	8,954.00	14,954.00	14,954.00	0
LEACHATE DISPOSAL FEES	0.00	0.00	4,525.00	17,183.35	17,183.35	0
RESIDENTIAL SALES	17,181.76	258,972.00	22,735.03	64,349.52	194,622.48 -	25
COMMERCIAL SALES	57,923.33	854,101.00	79,546.61	211,627.83	642,473.17 -	25
WHOLESALES SALES	8,248.17	112,855.00	11,916.16	31,384.47	81,470.53 -	28
EXCESS BOD - TSS	4,281.48	67,730.00	12,945.52	31,585.62	36,144.38 -	47
EONE MONTHLY FEE	817.50	9,310.00	828.40	2,186.40	7,123.60 -	23
EONE PUMP REPLACEMENT REVENUE	0.00	0.00	0.00	3,625.00	3,625.00	0
TRANSFER FROM GENERAL FUND	0.00	300,000.00	0.00	0.00	300,000.00 -	0
<b>WASTEWATER UTILITY FUND Revenue Totals</b>	<b>108,844.31</b>	<b>1,642,446.00</b>	<b>145,438.94</b>	<b>138,979.66</b>	<b>1,503,466.34 -</b>	<b>8</b>

<u>Description ( Expenditure )</u>	<u>Prior Yr Expd</u>	<u>Budgeted</u>	<u>Current Expd</u>	<u>YTD Expended</u>	<u>Unexpended</u>	<u>% Expd</u>
WASTEWATER UTILITY:	0.00	0.00	0.00	0.00	0.00	0
REGULAR SALARIES	8,010.10	90,081.00	8,808.82	22,608.75	67,472.25	25
ON CALL SALARIES	0.00	15,894.00	0.00	0.00	15,894.00	0
OTHER SALARIES, OT, HOLIDAY	1,001.99	20,313.00	1,602.36	4,824.98	15,488.02	24
SPECIFIED COMPENSATION	0.00	2,877.00	0.00	0.00	2,877.00	0
FICA TAXES	657.22	8,008.00	756.47	2,138.34	5,869.66	27

**City of Bushnell**  
**DECEMBER 2023 WASTEWATER FUND REVENUE-EXPENSE REPO**

01/22/2024  
01:55 PM

<i>Description ( Expenditure )</i>	<i>Prior Yr Expd</i>	<i>Budgeted</i>	<i>Current Expd</i>	<i>YTD Expended</i>	<i>Unexpended</i>	<i>% Expd</i>
MEDICARE TAXES	153.71	1,873.00	176.92	500.11	1,372.89	27
REGULAR EMPLOYEE PENSION PLAN REPP	916.31	10,118.00	327.46	982.38	9,135.62	10
DEFERRED COMP CITY SHARE	7.90	98.00	4.00	9.00	89.00	9
REGULAR EMPLOYEE DEFINED CONTRIBUTI	1,079.79	7,329.00	1,502.75	2,893.21	4,435.79	39
GROUP INSURANCE	5,304.68	23,628.00	1,421.92	4,267.85	19,360.15	18
GROUP INSURANCE (DEPENDENT)	1,841.79	8,252.00	599.70	1,799.10	6,452.90	22
GROUP INSURANCE HRA	496.43	7,000.00	380.46	617.41	6,382.59	9
WORKMEN'S COMP INSURANCE	677.76	3,449.00	555.65	1,111.30	2,337.70	32
PROFESSIONAL SERVICES	2,230.25	100,000.00	0.00	920.00	99,080.00	1
PROFESSIONAL SERVICES - CDBG	7,546.95	0.00	0.00	0.00	0.00	0
PROFESSIONAL SERVICES - WWTP EXPANSI	0.00	0.00	223,062.08	304,787.40	304,787.40 -	0
ACCOUNTING AND AUDITING	0.00	4,595.00	0.00	918.75	3,676.25	20
CONTRACTUAL SERVICES	6,209.86	144,572.00	38,807.45	85,651.94	58,920.06	59
IT SUPPORT CONTRACTS	155.03	4,700.00	377.39	1,849.63	2,850.37	39
CONTRACT SERV-FDEP SRF EMGY TANK REI	0.00	0.00	0.00	283,500.00	283,500.00 -	0
TRAVEL	85.87	2,000.00	0.00	0.00	2,000.00	0
COMMUNICATION SERVICES	452.96	7,900.00	571.40	1,971.39	5,928.61	25
POSTAGE AND FREIGHT	0.00	2,000.00	303.00	303.00	1,697.00	15
UTILITY SERVICES	12,589.02	170,000.00	9,840.59	31,945.74	138,054.26	19
RENTALS	1,325.00	15,000.00	0.00	442.87	14,557.13	3
GENERAL INSURANCE	1,921.59	12,796.00	3,059.14	6,397.22	6,398.78	50
REPAIR & MAINTENANCE	18,998.81	190,000.00	8,619.63	45,726.74	144,273.26	24
OTHER CURRENT CHARGES	82.00	2,835.00	90.00	90.00	2,745.00	3
COUNTY SHARE OF SURCHARGE	0.00	14,113.00	0.00	0.00	14,113.00	0
OFFICE SUPPLIES	0.00	500.00	0.00	0.00	500.00	0
OPERATING SUPPLIES	5,163.54	30,575.00	930.44	11,430.08	19,144.92	37
IT OPERATING SUPPLIES	0.00	470.00	0.00	472.26	2.26 -	100
CHEMICALS TREATMENT	3,751.46	70,000.00	3,843.70	14,306.75	55,693.25	20

**City of Bushnell**  
**DECEMBER 2023 WASTEWATER FUND REVENUE-EXPENSE REPO**

01/22/2024  
01:55 PM

<u>Description ( Expenditure )</u>	<u>Prior Yr Expd</u>	<u>Budgeted</u>	<u>Current Expd</u>	<u>YTD Expended</u>	<u>Unexpended</u>	<u>% Expd</u>
SMALL TOOLS	631.28	7,000.00	419.97	4,558.26	2,441.74	65
SAFETY EQUIPMENT	0.00	1,000.00	0.00	0.00	1,000.00	0
IT LICENSES	132.55	2,452.00	70.81	889.06	1,562.94	36
OPERATING SUPPLIES - FUEL	795.82	17,000.00	518.33	1,899.21	15,100.79	11
BOOKS, PUBS, AND SUBS	0.00	2,000.00	0.00	0.00	2,000.00	0
EDUCATION	0.00	12,000.00	0.00	100.00	11,900.00	1
BAD DEBT EXPENSE	93.52 -	0.00	19.73 -	19.73 -	19.73	0
2017 WATER & SEWER BOND INTEREST	0.00	52,070.00	0.00	26,368.20	25,701.80	51
INTEREST SRF 676060 WEBSTER	0.00	6,074.00	0.00	0.00	6,074.00	0
SRF WW600440 SERVICE FEE EXPENSE	0.00	0.00	0.00	4,225.00	4,225.00 -	0
<b>WASTEWATER UTILITY FUND Expenditure To</b>	<b>82,126.15</b>	<b>1,070,572.00</b>	<b>306,630.71</b>	<b>870,486.20</b>	<b>200,085.80</b>	<b>81</b>

<b>425 WASTEWATER UTILITY FUND</b>	<b>Prior</b>	<b>Current</b>	<b>YTD</b>
<b>Revenues:</b>	<b>108,844.31</b>	<b>145,438.94</b>	<b>138,979.66</b>
<b>Expenditures:</b>	<b>82,126.15</b>	<b>306,630.71</b>	<b>870,486.20</b>
<b>Net Income:</b>	<b>26,718.16</b>	<b>161,191.77 -</b>	<b>731,506.54 -</b>

<b>Grand Totals</b>	<b>Prior</b>	<b>Current</b>	<b>YTD</b>
<b>Revenues:</b>	<b>108,844.31</b>	<b>145,438.94</b>	<b>138,979.66</b>
<b>Expenditures:</b>	<b>82,126.15</b>	<b>306,630.71</b>	<b>870,486.20</b>
<b>Net Income:</b>	<b>26,718.16</b>	<b>161,191.77 -</b>	<b>731,506.54 -</b>

**City of Bushnell**  
**DECEMBER 2023 SANITATION FUND REVENUE-EXPENSE REPO**

01/22/2024  
01:55 PM

**Revenue Account Range:** 430-314-1200 to 430-389-1000

**Include Non-Anticipated:** Yes

**Year To Date As Of:** 12/31/23

**Expend Account Range:** 430-3400-000-0000 to 430-3400-582-7204

**Include Non-Budget:** No

**Current Period:** 12/01/23 to 12/31/23

**Print Zero YTD Activity:** No

**Prior Year:** 12/01/22 to 12/31/22

<u>Description ( Revenue )</u>	<u>Prior Yr Rev</u>	<u>Anticipated</u>	<u>Curr Rev</u>	<u>YTD Rev</u>	<u>Excess/Deficit</u>	<u>% Real</u>
CITY SURCHARGE	1,457.83	17,000.00	1,677.42	4,440.49	12,559.51 -	26
SAFETY GRANT PROCEEDS	0.00	500.00	0.00	0.00	500.00 -	0
PENALTIES AND RECONNECTS	385.69	4,423.00	418.06	1,331.41	3,091.59 -	30
MISCELLANEOUS - MOWING FEES	0.00	200.00	0.00	180.00	20.00 -	90
RESIDENTIAL GARBAGE	25,659.06	301,520.00	28,536.61	74,771.37	226,748.63 -	25
COMMERCIAL GARBAGE	36,359.74	420,667.00	38,484.41	101,216.56	319,450.44 -	24
EXTRAORDINARY GARBAGE	2,982.25	25,000.00	1,850.00	4,056.61	20,943.39 -	16
MISCELLANEOUS REVENUES	407.94	3,500.00	0.00	257.50	3,242.50 -	7
MISCELLANEOUS - NSF	0.00	0.00	20.00	40.00	40.00	0
INTEREST	373.69	250.00	463.53	1,352.66	1,102.66	541
<b>SANITATION FUND Revenue Totals</b>	<b>67,626.20</b>	<b>773,060.00</b>	<b>71,450.03</b>	<b>187,646.60</b>	<b>585,413.40 -</b>	<b>24</b>

<u>Description ( Expenditure )</u>	<u>Prior Yr Expd</u>	<u>Budgeted</u>	<u>Current Expd</u>	<u>YTD Expended</u>	<u>Unexpended</u>	<u>% Expd</u>
SANITATION:	0.00	0.00	0.00	0.00	0.00	0
EXECUTIVE SALARIES	2,309.44	30,074.00	2,438.34	6,775.81	23,298.19	23
REGULAR SALARIES	12,188.49	144,032.00	15,501.92	34,890.84	109,141.16	24
OTHER SALARIES, OT, HOLIDAY	1,803.04	5,678.00	985.87	5,477.55	200.45	96
SPECIFIED COMPENSATION	0.00	2,836.00	0.00	0.00	2,836.00	0
FICA TAXES	946.96	11,322.00	965.98	2,496.23	8,825.77	22
MEDICARE TAXES	221.47	2,648.00	225.93	583.82	2,064.18	22
REGULAR EMPLOYEE PENSION PLAN REPP	1,118.07	15,019.00	892.41	2,677.23	12,341.77	18
DEFERRED COMP-CITY SHARE	23.04	288.00	26.62	62.21	225.79	22
REGULAR EMPLOYEE DEFINED CONTRIBUTI	560.62	4,657.00	1,461.88	3,209.87	1,447.13	69
GROUP INSURANCE	7,109.64	30,008.00	1,861.89	5,587.19	24,420.81	19
GROUP INSURANCE (DEPENDENT)	3,398.43	12,215.00	799.96	2,399.88	9,815.12	20

**City of Bushnell**  
**DECEMBER 2023 SANITATION FUND REVENUE-EXPENSE REPO**

01/22/2024  
01:55 PM

<i>Description ( Expenditure )</i>	<i>Prior Yr Expd</i>	<i>Budgeted</i>	<i>Current Expd</i>	<i>YTD Expended</i>	<i>Unexpended</i>	<i>% Expd</i>
GROUP INSURANCE (RETIREEES)	137.89	4,892.00	137.89	2,002.29	2,889.71	41
GROUP INSURANCE HRA	661.90	9,000.00	570.70	926.13	8,073.87	10
WORKMEN'S COMPENSATION INSURANCE	1,535.42	7,814.00	740.87	1,481.74	6,332.26	19
ACCOUNTING & AUDITING	0.00	4,595.00	0.00	918.75	3,676.25	20
CONTRACTUAL SERVICES	0.00	572.00	0.00	0.00	572.00	0
IT SUPPORT CONTRACTS	310.06	8,175.00	754.79	3,699.28	4,475.72	45
TRAVEL PER DIEM	0.00	200.00	0.00	0.00	200.00	0
COMMUNICATION SERVICES	81.17 -	500.00	40.39	121.71	378.29	24
POSTAGE AND FREIGHT	0.00	857.00	0.00	0.00	857.00	0
RENTALS	0.00	1,500.00	0.00	0.00	1,500.00	0
GENERAL INSURANCE	2,562.12	18,062.00	4,078.85	8,157.70	9,904.30	45
REPAIR & MAINTENANCE	7,808.60	56,000.00	5,402.11	12,830.70	43,169.30	23
OTHER CURRENT CHARGES	1,120.39	7,000.00	353.84	1,173.28	5,826.72	17
LANDFILL CHARGES	17,144.03	180,000.00	15,400.42	40,551.57	139,448.43	23
OPERATING SUPPLIES	268.72	14,575.00	233.15	1,752.34	12,822.66	12
IT OPERATING SUPPLIES	0.00	940.00	0.00	157.42	782.58	17
OPERATING SUPPLIES - FUEL	5,280.28	58,000.00	4,929.27	15,024.03	42,975.97	26
IT LICENSES	265.13	4,904.00	141.62	238.14	4,665.86	5
EDUCATION	0.00	1,000.00	0.00	0.00	1,000.00	0
BAD DEBT EXPENSE	5.95 -	0.00	0.00	0.00	0.00	0
<b>SANITATION FUND Expenditure Totals</b>	<b>66,686.62</b>	<b>637,363.00</b>	<b>57,944.70</b>	<b>153,195.71</b>	<b>484,167.29</b>	<b>24</b>

<b>430 SANITATION FUND</b>	<b>Prior</b>	<b>Current</b>	<b>YTD</b>
<b>Revenues:</b>	<b>67,626.20</b>	<b>71,450.03</b>	<b>187,646.60</b>
<b>Expenditures:</b>	<b>66,686.62</b>	<b>57,944.70</b>	<b>153,195.71</b>
<b>Net Income:</b>	<b>939.58</b>	<b>13,505.33</b>	<b>34,450.89</b>

**City of Bushnell**  
**DECEMBER 2023 REPP FUND REVENUE-EXPENSE REPORT**

01/22/2024  
01:57 PM

**Revenue Account Range:** 630-360-0000 to 630-368-0001

**Expend Account Range:** 630-6300-000-0000 to 630-6300-518-5200

**Print Zero YTD Activity:** No

**Include Non-Anticipated:** Yes

**Include Non-Budget:** No

**Year To Date As Of:** 12/31/23

**Current Period:** 12/01/23 to 12/31/23

**Prior Year:** 12/01/22 to 12/31/22

<u>Description ( Revenue )</u>	<u>Prior Yr Rev</u>	<u>Anticipated</u>	<u>Curr Rev</u>	<u>YTD Rev</u>	<u>Excess/Deficit</u>	<u>% Real</u>
INTEREST	7,703.87	99,506.00	0.00	16,870.14	82,635.86 -	17
REALIZED GAIN	0.00	651,707.00	0.00	0.00	651,707.00 -	0
CONTRIBUTIONS - REG EMP PENSION	6,117.49	78,399.00	0.00	7,196.83	71,202.17 -	9
<b>REGULAR EMPLOYEE PENSION PLAN Reven</b>	<b>13,821.36</b>	<b>829,612.00</b>	<b>0.00</b>	<b>24,066.97</b>	<b>805,545.03 -</b>	<b>2</b>

<u>Description ( Expenditure )</u>	<u>Prior Yr Expd</u>	<u>Budgeted</u>	<u>Current Expd</u>	<u>YTD Expended</u>	<u>Unexpended</u>	<u>% Expd</u>
REPP PENSION:	0.00	0.00	0.00	0.00	0.00	0
PROFESSIONAL SERVICES	0.00	8,492.00	0.00	0.00	8,492.00	0
UNREALIZED LOSS ON INVESTMENT	172,982.94	0.00	0.00	207,543.00 -	207,543.00	0
OTHER CURRENT CHARGES	1,080.60	48,698.00	0.00	9,665.89	39,032.11	20
PAYMENTS TO RETIREES	8,185.39	101,930.00	0.00	16,861.90	85,068.10	17
<b>REGULAR EMPLOYEE PENSIO Expenditure T</b>	<b>182,248.93</b>	<b>159,120.00</b>	<b>0.00</b>	<b>181,015.21 -</b>	<b>340,135.21</b>	<b>114 -</b>

<b>630 REGULAR EMPLOYEE PENSION PLAN</b>	<b>Prior</b>	<b>Current</b>	<b>YTD</b>
<b>Revenues:</b>	<b>13,821.36</b>	<b>0.00</b>	<b>24,066.97</b>
<b>Expenditures:</b>	<b>182,248.93</b>	<b>0.00</b>	<b>181,015.21 -</b>
<b>Net Income:</b>	<b>168,427.57 -</b>	<b>0.00</b>	<b>205,082.18</b>

<b>Grand Totals</b>	<b>Prior</b>	<b>Current</b>	<b>YTD</b>
<b>Revenues:</b>	<b>13,821.36</b>	<b>0.00</b>	<b>24,066.97</b>
<b>Expenditures:</b>	<b>182,248.93</b>	<b>0.00</b>	<b>181,015.21 -</b>

City of Bushnell  
DECEMBER 2023 ALL FUNDS REVENUE-EXPENSE REPORT

Fund	Description	Prior Revenue	Curr Revenue	YTD Revenue	Prior Expended	Curr Expended	YTD Expended	Total Available Revenues
001	GENERAL FUND	788,864.78	533,801.92	1,004,445.28	241,106.47	245,110.97	860,252.49	144,192.79
131	CEMETERY FUND	4,149.43	5,716.61	6,417.93	1,608.85	992.38	4,329.20	2,088.73
410	ELECTRIC UTILITY FUND	600,914.53	527,060.12	1,607,889.23	638,914.59	534,075.30	1,062,829.14	545,060.09
420	WATER UTILITY FUND	72,033.74	99,163.99	494,087.73	60,148.75	63,238.28	217,133.31	276,954.42
425	WASTEWATER UTILITY FUND	108,844.31	145,438.94	138,979.66	82,126.15	306,630.71	870,486.20	-731,506.54
430	SANITATION FUND	67,626.20	71,450.03	187,646.60	66,686.62	57,944.70	153,195.71	34,450.89
630	REGULAR EMPLOYEE PENSION PLAN	13,821.36	0.00	24,066.97	182,248.93	0.00	-181,015.21	205,082.18
	<b>Final Total</b>	<b>1,656,254.35</b>	<b>1,382,631.61</b>	<b>3,463,533.40</b>	<b>1,272,840.36</b>	<b>1,207,992.34</b>	<b>2,987,210.84</b>	<b>476,322.56</b>



# **CITIZEN'S FORUM**

**(LIMITED TO 3 MINUTES PER PERSON)**



# **NEW BUSINESS**



# **NEW BUSINESS**

## ***ITEM # 1***

***SECOND AND FINAL READING OF  
ORDINANCE 2023-67, AN ORDINANCE  
OF THE CITY OF BUSHNELL, FLORIDA,  
IMPOSING A 3% CONVENIENCE FEE FOR  
CREDIT AND DEBIT CARD USE TO PAY CITY  
OF BUSHNELL FEES AND CHARGES; AND  
PROVIDING AN EFFECTIVE DATE.***

**ORDINANCE 2023-67**  
**AN ORDINANCE OF THE CITY OF BUSHNELL, FLORIDA,**  
**IMPOSING A 3% CONVENIENCE FEE FOR CREDIT AND**  
**DEBIT CARD USE TO PAY CITY OF BUSHNELL FEES AND CHARGES;**  
**AND PROVIDING AN EFFECTIVE DATE.**

**WHEREAS**, the City Council of the City of Bushnell, Florida, has reviewed the City's ordinances and policies pertaining to the methods used by citizens, residents, and other parties to pay City fees and charges for City of Bushnell services; and

**WHEREAS**, the City Council of the City of Bushnell, Florida, has determined that in order to promote and serve the best interest of the health, safety, and welfare of the citizens of the City of Bushnell, it is appropriate, expedient, and convenient to accept credit and debit cards for payment of the City's fees and charges for services; and

**WHEREAS**, the City Council of the City of Bushnell, has determined that a convenience fee of three (3%) percent is an appropriate fee to charge citizens, residents, and other parties and entities for using a credit or debit card to pay the City's fees and charges for services; and

**WHEREAS**, the City Council of the City of Bushnell, has determined that in order to reduce the expense and costs to the City of collecting the convenience fee of three (3%) percent, it is appropriate and in the best interest of the citizens and residents of the City to have such fee collected by the financial institution used by the City to process credit and debit card transactions.

**NOW THEREFORE, IN CONSIDERATION OF THE FOREGOING, BE IT ORDAINED AND ESTABLISHED BY THE CITY COUNCIL OF THE CITY OF BUSHNELL, FLORIDA; THAT:**

1. If a credit card or debit card is used to pay for City of Bushnell services, a convenience fee of three (3%) percent of the total fee charged for such services shall be imposed, charged, and added to the fees and charges for City services if payment of the fees and charges is paid by credit card or debit card.

2. As used in this Ordinance, City of Bushnell services, shall mean and include, but are not limited to, charges for utilities, installation, repair, maintenance, application, and review fees, and all other charges and fees charged by the City for services.

3. If any Section or portion of a Section of this Ordinance is determined by a court of competent jurisdiction to be invalid, unlawful, or unconstitutional, it shall not be held to invalidate or impair the validity, force, or effect of any other Section or part of this Ordinance.

4. All Ordinances or parts of Ordinances in conflict with this Ordinance are hereby repealed to the extent of such conflict.

5. This Ordinance shall take effect upon its enactment by the City Council of the City of Bushnell, Florida

**THE PROPOSED** Ordinance was read at the regularly scheduled meeting of the Bushnell City Council held on November 6, 2023. Upon motion made by Councilman Swain, and seconded by Councilwoman Davis, it was moved that the Ordinance be published in a newspaper of general circulation in the City of Bushnell, Sumter County, Florida, in accordance with the requirements of Florida Statutes, and that the Ordinance again be presented to the City Council for a second reading and a public hearing at a regular or special meeting of the City Council, such meeting to be held not sooner than ten (10) days from the date of publication. Upon the matter being submitted to a vote, the results were as follows:

Mayor/Councilman Jessie Simmons Jr.	Yea
Councilwoman Margaret A. Thies	Absent
Vice-Mayor/Councilman Lance D. Lowery	Absent
Councilwoman Karen Davis	Yea
Councilman Dale Swain	Yea

**THE ORDINANCE** having been passed on the first reading, it was moved by \_\_\_\_\_ that the Ordinance be passed and ordained on the second reading pursuant to notice of public hearing published on the \_\_\_\_ and \_\_\_\_ days of \_\_\_\_\_ 2024, in the Sumter Sun Times. This Motion was seconded by \_\_\_\_\_ and upon being submitted to a vote, the results were as follows:

Mayor/Councilman Jessie Simmons Jr.	_____
Councilwoman Margaret A. Thies	_____
Councilman Dale Barnes	_____
Vice-Mayor/Councilwoman Karen Davis	_____
Councilman Dale Swain	_____

Approved by me this \_\_\_\_ day of \_\_\_\_\_, 2024.

---

**HONORABLE JESSIE SIMMONS JR.**  
**Mayor - Councilman**

**ATTEST:**

---

**Christina Dixon - City Clerk**



# **NEW BUSINESS**

## ***ITEM # 2***

***SECOND AND FINAL READING OF  
ORDINANCE 2024-01, AN ORDINANCE OF  
THE CITY OF BUSHNELL, FLORIDA,  
PROVIDING FOR A SMALL-SCALE  
COMPREHENSIVE PLAN AMENDMENT  
DESIGNATING CERTAIN REAL PROPERTY  
ANNEXED INTO THE CITY AS G-COMM,  
GENERAL COMMERCIAL, ON THE FUTURE  
LAND USE MAP; AND PROVIDING AN  
EFFECTIVE DATE. PARCEL: PORTION OF  
PARCEL N08D002 OWNER: GREG MOSS  
REVOCABLE TRUST II***

**ORDINANCE NUMBER 2024-01**  
**Parcel Numbers: A Portion of N08D002**

**AN ORDINANCE OF THE CITY OF BUSHNELL, FLORIDA, PROVIDING FOR A SMALL-SCALE COMPREHENSIVE PLAN AMENDMENT DESIGNATING CERTAIN REAL PROPERTY ANNEXED INTO THE CITY AS G-COMM, GENERAL COMMERCIAL, ON THE FUTURE LAND USE MAP; AND PROVIDING AN EFFECTIVE DATE**

**WHEREAS**, the City of Bushnell, Florida, has previously adopted a Comprehensive Plan which incorporated a Future Land Use Map showing the land use classification of all property located within the City limits; and

**WHEREAS**, subsequent to the adoption of the Comprehensive Plan and Future Land Use Map, the following described real property owned by the Greg Moss Revocable Trust II, dated May 23, 2023, was annexed into the City:

**SEE EXHIBIT "A" ATTACHED HERETO AND INCORPORATED HEREIN BY REFERENCE;**

and

**WHEREAS**, the City Council of the City of Bushnell has determined that said land, as described in Exhibit “A” should be designated as G-COMM, General Commercial, land use category on the Future Land Use Map; and

**WHEREAS**, this amendment to the Comprehensive Plan is pursuant to the provisions for small scale amendments set forth in Chapter 163, Florida Statutes; and

**WHEREAS**, the Comprehensive Plan’s Future Land Use Map should be amended to reflect this change.

**NOW THEREFORE, BE IT ORDAINED AND ESTABLISHED BY THE CITY COUNCIL OF THE CITY OF BUSHNELL, FLORIDA, AS FOLLOWS:**

1. The Future Land Use Map of the Comprehensive Plan is hereby amended to designate the following described land as G-COMM, General Commercial, land use classification:

**SEE EXHIBIT “A” ATTACHED HERETO AND INCORPORATED HEREIN BY REFERENCE**

2. This Ordinance shall take effect upon its enactment by the City Council.

**THE PROPOSED** Ordinance was read at the regularly scheduled meeting of the Bushnell City Council held on January 8, 2024. Upon motion made by Vice-Mayor Davis, and seconded by Councilman Swain, it was moved that the ordinance be published in a newspaper of general circulation in the City of Bushnell, Sumter County, Florida, in accordance with the requirements of Florida Statutes, and that the ordinance again be presented to the City Council for a second reading and a public hearing at a regular or special meeting of the City Council, such meeting to be held not sooner than ten (10) days from the date of publication. Upon the matter being submitted to a vote, the results were as follows:

Mayor/Councilman Jessie Simmons, Jr.	Yea
Councilwoman Margaret A. Thies	Yea
Councilman Dale Barnes	Yea
Vice-Mayor/Councilwoman Karen Davis	Yea
Councilman Dale Swain	Yea

**THE ORDINANCE** having been passed on the first reading, it was moved by \_\_\_\_\_ that the ordinance be passed and ordained on second reading pursuant to notice of public hearing published on \_\_\_\_\_, 2024, in the Sumter Sun Times. This Motion was seconded by \_\_\_\_\_ and upon being submitted to a vote, the results were as follows:

Mayor/Councilman Jessie Simmons Jr. \_\_\_\_\_

Councilwoman Margaret A. Thies \_\_\_\_\_

Councilman Dale Barnes \_\_\_\_\_

Vice-Mayor/Councilwoman Karen Davis \_\_\_\_\_

Councilman Dale Swain \_\_\_\_\_

Approved by me this \_\_\_\_ day of \_\_\_\_\_, 2024.

**ATTEST:**

\_\_\_\_\_  
**HONORABLE JESSIE SIMMONS JR.**  
**Mayor – Councilman**

\_\_\_\_\_  
**Christina Dixon - City Clerk**

**EXHIBIT A:**

**ORDINANCE NUMBER 2024-01**

**Sumter County Property Appraiser Parcel Identification Number: A Portion of N08D002**

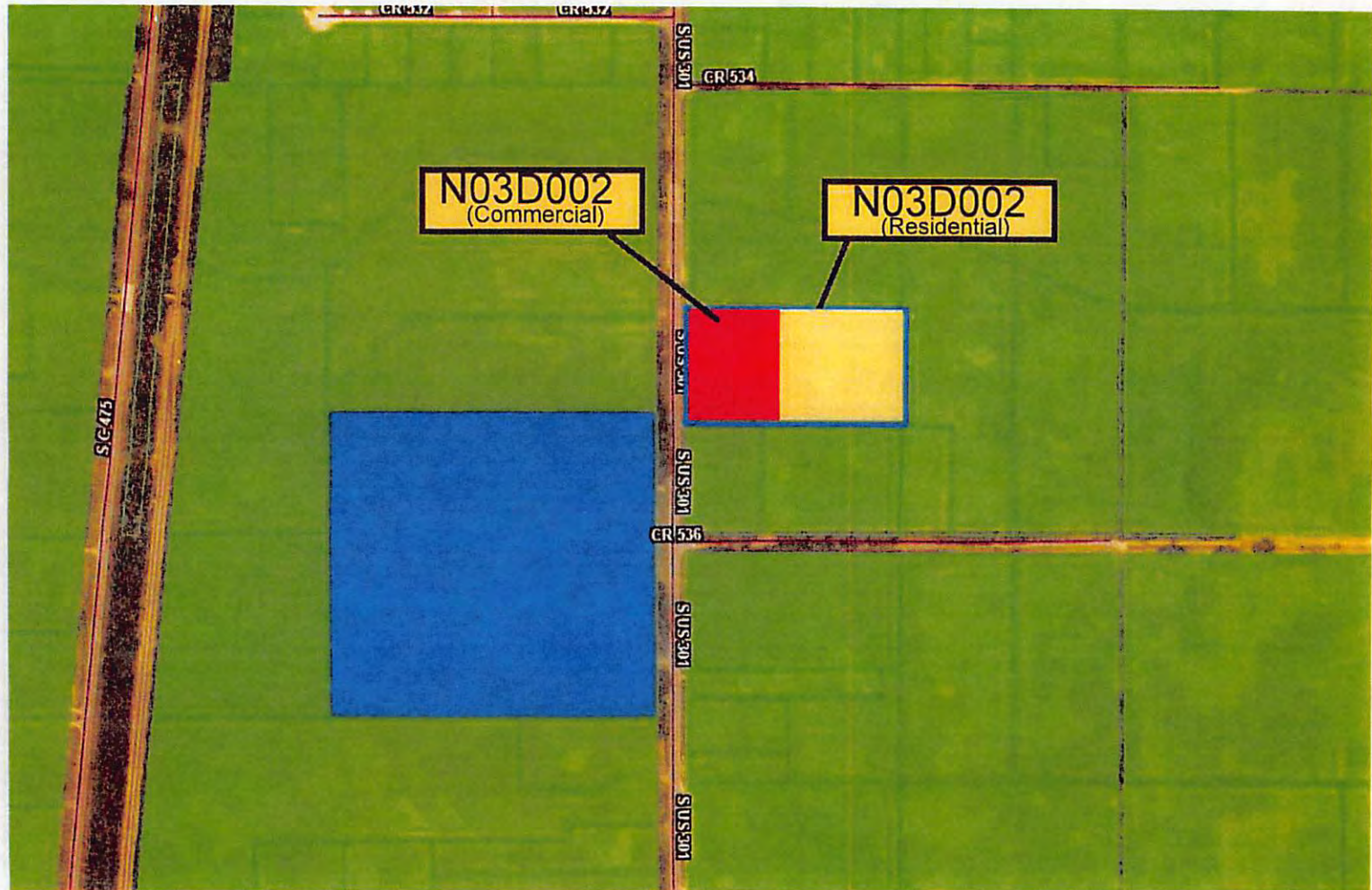
**THE WEST 241 FEET OF TRACT 2, SUMTER FARMS, PLAT NO. 4, ACCORDING TO THE MAP OR PLAT THEREOF, AS RECORDED IN PLAT BOOK 2, PAGE(S) 73, OF THE PUBLIC RECORDS OF SUMTER COUNTY, FLORIDA.**



# City of Bushnell Petition for Future Land Use and Zoning Map Amendments



- Legend**
- SUMTERGIS DBO Suter\_PA\_Parcel\_2\_14\_2020
  - SUMTERGIS DBO RoadCenterline\_Current
- Bushnell FLU**
- FLU Categories - 2015**
- Conservation
  - Ag-P: Agriculture Preserve
  - Ag: Agriculture
  - LDR - Low Density Residential
  - MLDR - Moderate Low Density Residential (2.1 du/acre)
  - MDR - Medium Density Residential (4.1 du/acre)
  - MHDR - Medium High Density Residential (6.1 du/acre)
  - MHDD - Multi-Family High Density (15.1 du/acre)
  - NLMU - Neighborhood Light Mixed Use (3.1 du/acre)
  - NMU - Neighborhood Mixed Use (4.1 du/acre)
  - CMU - Community Mixed Development (4.1 du/acre)
  - CBD - Central Business District
  - T - Transitional
  - CCOM - General Commercial
  - NCOM - Neighborhood Commercial
  - LIND - Light Industrial
  - QIND - General Industrial
  - P - Public
  - RFI - Public Facilities Infrastructure
  - RVP - RV Park
  - \* - Subject to Agency Determination
- Bushnell Zoning**
- RSF-1
  - A0
  - C-1
  - C-2
  - C-3
  - C-4
  - C-5
  - C-6
  - C-7
  - C-8
  - C-9
  - C-10
  - C-11
  - C-12
  - C-13
  - C-14
  - C-15
  - C-16
  - C-17
  - C-18
  - C-19
  - C-20
  - C-21
  - C-22
  - C-23
  - C-24
  - C-25
  - C-26
  - C-27
  - C-28
  - C-29
  - C-30
  - C-31
  - C-32
  - C-33
  - C-34
  - C-35
  - C-36
  - C-37
  - C-38
  - C-39
  - C-40
  - C-41
  - C-42
  - C-43
  - C-44
  - C-45
  - C-46
  - C-47
  - C-48
  - C-49
  - C-50
  - C-51
  - C-52
  - C-53
  - C-54
  - C-55
  - C-56
  - C-57
  - C-58
  - C-59
  - C-60
  - C-61
  - C-62
  - C-63
  - C-64
  - C-65
  - C-66
  - C-67
  - C-68
  - C-69
  - C-70
  - C-71
  - C-72
  - C-73
  - C-74
  - C-75
  - C-76
  - C-77
  - C-78
  - C-79
  - C-80
  - C-81
  - C-82
  - C-83
  - C-84
  - C-85
  - C-86
  - C-87
  - C-88
  - C-89
  - C-90
  - C-91
  - C-92
  - C-93
  - C-94
  - C-95
  - C-96
  - C-97
  - C-98
  - C-99
  - C-100
  - C-101
  - C-102
  - C-103
  - C-104
  - C-105
  - C-106
  - C-107
  - C-108
  - C-109
  - C-110
  - C-111
  - C-112
  - C-113
  - C-114
  - C-115
  - C-116
  - C-117
  - C-118
  - C-119
  - C-120
  - C-121
  - C-122
  - C-123
  - C-124
  - C-125
  - C-126
  - C-127
  - C-128
  - C-129
  - C-130
  - C-131
  - C-132
  - C-133
  - C-134
  - C-135
  - C-136
  - C-137
  - C-138
  - C-139
  - C-140
  - C-141
  - C-142
  - C-143
  - C-144
  - C-145
  - C-146
  - C-147
  - C-148
  - C-149
  - C-150
  - C-151
  - C-152
  - C-153
  - C-154
  - C-155
  - C-156
  - C-157
  - C-158
  - C-159
  - C-160
  - C-161
  - C-162
  - C-163
  - C-164
  - C-165
  - C-166
  - C-167
  - C-168
  - C-169
  - C-170
  - C-171
  - C-172
  - C-173
  - C-174
  - C-175
  - C-176
  - C-177
  - C-178
  - C-179
  - C-180
  - C-181
  - C-182
  - C-183
  - C-184
  - C-185
  - C-186
  - C-187
  - C-188
  - C-189
  - C-190
  - C-191
  - C-192
  - C-193
  - C-194
  - C-195
  - C-196
  - C-197
  - C-198
  - C-199
  - C-200
  - C-201
  - C-202
  - C-203
  - C-204
  - C-205
  - C-206
  - C-207
  - C-208
  - C-209
  - C-210
  - C-211
  - C-212
  - C-213
  - C-214
  - C-215
  - C-216
  - C-217
  - C-218
  - C-219
  - C-220
  - C-221
  - C-222
  - C-223
  - C-224
  - C-225
  - C-226
  - C-227
  - C-228
  - C-229
  - C-230
  - C-231
  - C-232
  - C-233
  - C-234
  - C-235
  - C-236
  - C-237
  - C-238
  - C-239
  - C-240
  - C-241
  - C-242
  - C-243
  - C-244
  - C-245
  - C-246
  - C-247
  - C-248
  - C-249
  - C-250
  - C-251
  - C-252
  - C-253
  - C-254
  - C-255
  - C-256
  - C-257
  - C-258
  - C-259
  - C-260
  - C-261
  - C-262
  - C-263
  - C-264
  - C-265
  - C-266
  - C-267
  - C-268
  - C-269
  - C-270
  - C-271
  - C-272
  - C-273
  - C-274
  - C-275
  - C-276
  - C-277
  - C-278
  - C-279
  - C-280
  - C-281
  - C-282
  - C-283
  - C-284
  - C-285
  - C-286
  - C-287
  - C-288
  - C-289
  - C-290
  - C-291
  - C-292
  - C-293
  - C-294
  - C-295
  - C-296
  - C-297
  - C-298
  - C-299
  - C-300
  - C-301
  - C-302
  - C-303
  - C-304
  - C-305
  - C-306
  - C-307
  - C-308
  - C-309
  - C-310
  - C-311
  - C-312
  - C-313
  - C-314
  - C-315
  - C-316
  - C-317
  - C-318
  - C-319
  - C-320
  - C-321
  - C-322
  - C-323
  - C-324
  - C-325
  - C-326
  - C-327
  - C-328
  - C-329
  - C-330
  - C-331
  - C-332
  - C-333
  - C-334
  - C-335
  - C-336
  - C-337
  - C-338
  - C-339
  - C-340
  - C-341
  - C-342
  - C-343
  - C-344
  - C-345
  - C-346
  - C-347
  - C-348
  - C-349
  - C-350
  - C-351
  - C-352
  - C-353
  - C-354
  - C-355
  - C-356
  - C-357
  - C-358
  - C-359
  - C-360
  - C-361
  - C-362
  - C-363
  - C-364
  - C-365
  - C-366
  - C-367
  - C-368
  - C-369
  - C-370
  - C-371
  - C-372
  - C-373
  - C-374
  - C-375
  - C-376
  - C-377
  - C-378
  - C-379
  - C-380
  - C-381
  - C-382
  - C-383
  - C-384
  - C-385
  - C-386
  - C-387
  - C-388
  - C-389
  - C-390
  - C-391
  - C-392
  - C-393
  - C-394
  - C-395
  - C-396
  - C-397
  - C-398
  - C-399
  - C-400
  - C-401
  - C-402
  - C-403
  - C-404
  - C-405
  - C-406
  - C-407
  - C-408
  - C-409
  - C-410
  - C-411
  - C-412
  - C-413
  - C-414
  - C-415
  - C-416
  - C-417
  - C-418
  - C-419
  - C-420
  - C-421
  - C-422
  - C-423
  - C-424
  - C-425
  - C-426
  - C-427
  - C-428
  - C-429
  - C-430
  - C-431
  - C-432
  - C-433
  - C-434
  - C-435
  - C-436
  - C-437
  - C-438
  - C-439
  - C-440
  - C-441
  - C-442
  - C-443
  - C-444
  - C-445
  - C-446
  - C-447
  - C-448
  - C-449
  - C-450
  - C-451
  - C-452
  - C-453
  - C-454
  - C-455
  - C-456
  - C-457
  - C-458
  - C-459
  - C-460
  - C-461
  - C-462
  - C-463
  - C-464
  - C-465
  - C-466
  - C-467
  - C-468
  - C-469
  - C-470
  - C-471
  - C-472
  - C-473
  - C-474
  - C-475
  - C-476
  - C-477
  - C-478
  - C-479
  - C-480
  - C-481
  - C-482
  - C-483
  - C-484
  - C-485
  - C-486
  - C-487
  - C-488
  - C-489
  - C-490
  - C-491
  - C-492
  - C-493
  - C-494
  - C-495
  - C-496
  - C-497
  - C-498
  - C-499
  - C-500
  - C-501
  - C-502
  - C-503
  - C-504
  - C-505
  - C-506
  - C-507
  - C-508
  - C-509
  - C-510
  - C-511
  - C-512
  - C-513
  - C-514
  - C-515
  - C-516
  - C-517
  - C-518
  - C-519
  - C-520
  - C-521
  - C-522
  - C-523
  - C-524
  - C-525
  - C-526
  - C-527
  - C-528
  - C-529
  - C-530
  - C-531
  - C-532
  - C-533
  - C-534
  - C-535
  - C-536
  - C-537
  - C-538
  - C-539
  - C-540
  - C-541
  - C-542
  - C-543
  - C-544
  - C-545
  - C-546
  - C-547
  - C-548
  - C-549
  - C-550
  - C-551
  - C-552
  - C-553
  - C-554
  - C-555
  - C-556
  - C-557
  - C-558
  - C-559
  - C-560
  - C-561
  - C-562
  - C-563
  - C-564
  - C-565
  - C-566
  - C-567
  - C-568
  - C-569
  - C-570
  - C-571
  - C-572
  - C-573
  - C-574
  - C-575
  - C-576
  - C-577
  - C-578
  - C-579
  - C-580
  - C-581
  - C-582
  - C-583
  - C-584
  - C-585
  - C-586
  - C-587
  - C-588
  - C-589
  - C-590
  - C-591
  - C-592
  - C-593
  - C-594
  - C-595
  - C-596
  - C-597
  - C-598
  - C-599
  - C-600
  - C-601
  - C-602
  - C-603
  - C-604
  - C-605
  - C-606
  - C-607
  - C-608
  - C-609
  - C-610
  - C-611
  - C-612
  - C-613
  - C-614
  - C-615
  - C-616
  - C-617
  - C-618
  - C-619
  - C-620
  - C-621
  - C-622
  - C-623
  - C-624
  - C-625
  - C-626
  - C-627
  - C-628
  - C-629
  - C-630
  - C-631
  - C-632
  - C-633
  - C-634
  - C-635
  - C-636
  - C-637
  - C-638
  - C-639
  - C-640
  - C-641
  - C-642
  - C-643
  - C-644
  - C-645
  - C-646
  - C-647
  - C-648
  - C-649
  - C-650
  - C-651
  - C-652
  - C-653
  - C-654
  - C-655
  - C-656
  - C-657
  - C-658
  - C-659
  - C-660
  - C-661
  - C-662
  - C-663
  - C-664
  - C-665
  - C-666
  - C-667
  - C-668
  - C-669
  - C-670
  - C-671
  - C-672
  - C-673
  - C-674
  - C-675
  - C-676
  - C-677
  - C-678
  - C-679
  - C-680
  - C-681
  - C-682
  - C-683
  - C-684
  - C-685
  - C-686
  - C-687
  - C-688
  - C-689
  - C-690
  - C-691
  - C-692
  - C-693
  - C-694
  - C-695
  - C-696
  - C-697
  - C-698
  - C-699
  - C-700
  - C-701
  - C-702
  - C-703
  - C-704
  - C-705
  - C-706
  - C-707
  - C-708
  - C-709
  - C-710
  - C-711
  - C-712
  - C-713
  - C-714
  - C-715
  - C-716
  - C-717
  - C-718
  - C-719
  - C-720
  - C-721
  - C-722
  - C-723
  - C-724
  - C-725
  - C-726
  - C-727
  - C-728
  - C-729
  - C-730
  - C-731
  - C-732
  - C-733
  - C-734
  - C-735
  - C-736
  - C-737
  - C-738
  - C-739
  - C-740
  - C-741
  - C-742
  - C-743
  - C-744
  - C-745
  - C-746
  - C-747
  - C-748
  - C-749
  - C-750
  - C-751
  - C-752
  - C-753
  - C-754
  - C-755
  - C-756
  - C-757
  - C-758
  - C-759
  - C-760
  - C-761
  - C-762
  - C-763
  - C-764
  - C-765
  - C-766
  - C-767
  - C-768
  - C-769
  - C-770
  - C-771
  - C-772
  - C-773
  - C-774
  - C-775
  - C-776
  - C-777
  - C-778
  - C-779
  - C-780
  - C-781
  - C-782
  - C-783
  - C-784
  - C-785
  - C-786
  - C-787
  - C-788
  - C-789
  - C-790
  - C-791
  - C-792
  - C-793
  - C-794
  - C-795
  - C-796
  - C-797
  - C-798
  - C-799
  - C-800
  - C-801
  - C-802
  - C-803
  - C-804
  - C-805
  - C-806
  - C-807
  - C-808
  - C-809
  - C-810
  - C-811
  - C-812
  - C-813
  - C-814
  - C-815
  - C-816
  - C-817
  - C-818
  - C-819
  - C-820
  - C-821
  - C-822
  - C-823
  - C-824
  - C-825
  - C-826
  - C-827
  - C-828
  - C-829
  - C-830
  - C-831
  - C-832
  - C-833
  - C-834
  - C-835
  - C-836
  - C-837
  - C-838
  - C-839
  - C-840
  - C-841
  - C-842
  - C-843
  - C-844
  - C-845
  - C-846
  - C-847
  - C-848
  - C-849
  - C-850
  - C-851
  - C-852
  - C-853
  - C-854
  - C-855
  - C-856
  - C-857
  - C-858
  - C-859
  - C-860
  - C-861
  - C-862
  - C-863
  - C-864
  - C-865
  - C-866
  - C-867
  - C-868
  - C-869
  - C-870
  - C-871
  - C-872
  - C-873
  - C-874
  - C-875
  - C-876
  - C-877
  - C-878
  - C-879
  - C-880
  - C-881
  - C-882
  - C-883
  - C-884
  - C-885
  - C-886
  - C-887
  - C-888
  - C-889
  - C-890
  - C-891
  - C-892
  - C-893
  - C-894
  - C-895
  - C-896
  - C-897
  - C-898
  - C-899
  - C-900
  - C-901
  - C-902
  - C-903
  - C-904
  - C-905
  - C-906
  - C-907
  - C-908
  - C-909
  - C-910
  - C-911
  - C-912
  - C-913
  - C-914
  - C-915
  - C-916
  - C-917
  - C-918
  - C-919
  - C-920
  - C-921
  - C-922
  - C-923
  - C-924
  - C-925
  - C-926
  - C-927
  - C-928
  - C-929
  - C-930
  - C-931
  - C-932
  - C-933
  - C-934
  - C-935
  - C-936
  - C-937
  - C-938
  - C-939
  - C-940
  - C-941
  - C-942
  - C-943
  - C-944
  - C-945
  - C-946
  - C-947
  - C-948
  - C-949
  - C-950
  - C-951
  - C-952
  - C-953
  - C-954
  - C-955
  - C-956
  - C-957
  - C-958
  - C-959
  - C-960
  - C-961
  - C-962
  - C-963
  - C-964
  - C-965
  - C-966
  - C-967
  - C-968
  - C-969
  - C-970
  - C-971
  - C-972
  - C-973
  - C-974
  - C-975
  - C-976
  - C-977
  - C-978
  - C-979
  - C-980
  - C-981
  - C-982
  - C-983
  - C-984
  - C-985
  - C-986
  - C-987
  - C-988
  - C-989
  - C-990
  - C-991
  - C-992
  - C-993
  - C-994
  - C-995
  - C-996
  - C-997
  - C-998
  - C-999
  - C-1000



**Petitioner: GREGORY A MOSS**

**Parcel Number(s): N03D002**

**Current County FLU: AG Requested City FLU: General Commercial/LDR**

**Current County Zoning: RR2.5C Requested City Zoning: C-2/RSF-1**



# **NEW BUSINESS**

## ***ITEM # 3***

***SECOND AND FINAL READING OF  
ORDINANCE 2024-02, AN ORDINANCE OF  
THE CITY OF BUSHNELL, FLORIDA,  
DESIGNATING CERTAIN REAL PROPERTY  
ANNEXED INTO THE CITY AS C-2, GENERAL  
COMMERCIAL, AND PROVIDING AN  
EFFECTIVE DATE. PARCEL: PORTION OF  
PARCEL N08D002 OWNER: GREG MOSS  
REVOCABLE TRUST II***

**ORDINANCE NUMBER 2024-02**  
**Parcel Numbers: A Portion of N08D002**

**AN ORDINANCE OF THE CITY OF BUSHNELL, FLORIDA, DESIGNATING CERTAIN  
REAL PROPERTY ANNEXED INTO THE CITY AS C-2, GENERAL COMMERCIAL,  
AND PROVIDING AN EFFECTIVE DATE**

**WHEREAS**, the City of Bushnell, Florida, has adopted a zoning ordinance assigning certain land use classification to all real property located within the City limits; and

**WHEREAS**, certain property, as described in Exhibit "A" attached hereto and incorporated herein, has been annexed into the City; and

**WHEREAS**, the City Council of the City of Bushnell, Florida, has determined that the most appropriate zoning classification for the property is C-2, General Commercial.

**NOW THEREFORE, BE IT ORDAINED AND ESTABLISHED BY THE CITY  
COUNCIL OF THE CITY OF BUSHNELL, FLORIDA, AS FOLLOWS:**

1. The zoning classification of the land described in Exhibit "A" and located within the City limits of the City of Bushnell, Florida, is hereby designated as C-2, General Commercial, zoning district.

2. This Ordinance shall take effect upon its enactment by the City Council.

**THE PROPOSED** Ordinance was read at the regularly scheduled meeting of the Bushnell City Council held on January 8, 2024. Upon motion made by Councilman Swain, and seconded by Vice-Mayor Davis, it was moved that the ordinance be published in a newspaper of general circulation in the City of Bushnell, Sumter County, Florida, in accordance with the requirements of Florida Statutes, and that the ordinance again be presented to the City Council for a second reading and a public hearing at a regular or special meeting of the City Council, such meeting to be held not sooner than ten (10) days from the date of publication. Upon the matter being submitted to a vote, the results were as follows:

Mayor/Councilman Jessie Simmons Jr.	Yea
Councilwoman Margaret A. Thies	Yea
Councilman Dale Barnes	Yea
Vice-Mayor/Councilwoman Karen Davis	Yea
Councilman Dale Swain	Yea

**THE ORDINANCE** having been passed on the first reading, it was moved by \_\_\_\_\_ that the ordinance be passed and ordained on second reading pursuant to notice of public hearing published on \_\_\_\_\_, 2024, in the Sumter Sun Times. This Motion was seconded by \_\_\_\_\_, and upon being submitted to a vote, the results were as follows:

Mayor/Councilman Jessie Simmons Jr.	_____
Councilwoman Margaret A. Thies	_____
Councilman Dale Barnes	_____
Vice-Mayor/Councilwoman Karen Davis	_____
Councilman Dale Swain	_____

Approved by me this \_\_\_\_ day of \_\_\_\_\_, 2024.

**ATTEST:**

\_\_\_\_\_  
**HONORABLE JESSIE SIMMONS JR.**  
**Mayor – Councilman**

\_\_\_\_\_  
**Christina Dixon - City Clerk**

**EXHIBIT A:**

**ORDINANCE NUMBER 2024-02**

**Sumter County Property Appraiser Parcel Identification Number: A Portion of N08D002**

**THE WEST 241 FEET OF TRACT 2, SUMTER FARMS, PLAT NO. 4, ACCORDING TO THE MAP OR PLAT THEREOF, AS RECORDED IN PLAT BOOK 2, PAGE(S) 73, OF THE PUBLIC RECORDS OF SUMTER COUNTY, FLORIDA.**



# **NEW BUSINESS**

## ***ITEM # 4***

***SECOND AND FINAL READING OF  
ORDINANCE 2024-03, AN ORDINANCE OF  
THE CITY OF BUSHNELL, FLORIDA,  
PROVIDING FOR A SMALL-SCALE  
COMPREHENSIVE PLAN AMENDMENT  
DESIGNATING CERTAIN REAL PROPERTY  
ANNEXED INTO THE CITY AS LDR, LOW  
DENSITY RESIDENTIAL, ON THE FUTURE  
LAND USE MAP; AND PROVIDING AN  
EFFECTIVE DATE. PARCEL: PORTION OF  
N08D002 OWNER: GREG MOSS REVOCABLE  
TRUST II***

**ORDINANCE NUMBER 2024-03**  
**Parcel Numbers: A Portion of N08D002**

**AN ORDINANCE OF THE CITY OF BUSHNELL, FLORIDA, PROVIDING FOR A SMALL-SCALE COMPREHENSIVE PLAN AMENDMENT DESIGNATING CERTAIN REAL PROPERTY ANNEXED INTO THE CITY AS LDR, LOW DENSITY RESIDENTIAL, ON THE FUTURE LAND USE MAP; AND PROVIDING AN EFFECTIVE DATE**

**WHEREAS**, the City of Bushnell, Florida, has previously adopted a Comprehensive Plan which incorporated a Future Land Use Map showing the land use classification of all property located within the City limits; and

**WHEREAS**, subsequent to the adoption of the Comprehensive Plan and Future Land Use Map, the following described real property owned by the Greg Moss Revocable Trust II, dated May 23, 2023, was annexed into the City:

**SEE EXHIBIT "A" ATTACHED HERETO AND INCORPORATED HEREIN BY REFERENCE;**

and

**WHEREAS**, the City Council of the City of Bushnell has determined that said land, as described in Exhibit “A” should be designated as LDR, Low Density Residential, land use category on the Future Land Use Map; and

**WHEREAS**, this amendment to the Comprehensive Plan is pursuant to the provisions for small scale amendments set forth in Chapter 163, Florida Statutes; and

**WHEREAS**, the Comprehensive Plan’s Future Land Use Map should be amended to reflect this change.

**NOW THEREFORE, BE IT ORDAINED AND ESTABLISHED BY THE CITY COUNCIL OF THE CITY OF BUSHNELL, FLORIDA, AS FOLLOWS:**

1. The Future Land Use Map of the Comprehensive Plan is hereby amended to designate the following described land as LDR, Low Density Residential, land use classification:

**SEE EXHIBIT “A” ATTACHED HERETO AND INCORPORATED HEREIN BY REFERENCE**

2. This Ordinance shall take effect upon its enactment by the City Council.

**THE PROPOSED** Ordinance was read at the regularly scheduled meeting of the Bushnell City Council held on January 8, 2024. Upon motion made by Vice-Mayor Davis, and seconded by Councilman Swain, it was moved that the ordinance be published in a newspaper of general circulation in the City of Bushnell, Sumter County, Florida, in accordance with the requirements of Florida Statutes, and that the ordinance again be presented to the City Council for a second reading and a public hearing at a regular or special meeting of the City Council, such meeting to be held not sooner than ten (10) days from the date of publication. Upon the matter being submitted to a vote, the results were as follows:

Mayor/Councilman Jessie Simmons, Jr.	Yea
Councilwoman Margaret A. Thies	Yea
Councilman Dale Barnes	Yea
Vice-Mayor/Councilwoman Karen Davis	Yea
Councilman Dale Swain	Yea

**THE ORDINANCE** having been passed on the first reading, it was moved by \_\_\_\_\_ that the ordinance be passed and ordained on second reading pursuant to notice of public hearing published on \_\_\_\_\_, 2024, in the Sumter Sun Times. This Motion was seconded by \_\_\_\_\_ and upon being submitted to a vote, the results were as follows:

Mayor/Councilman Jessie Simmons Jr. \_\_\_\_\_

Councilwoman Margaret A. Thies \_\_\_\_\_

Councilman Dale Barnes \_\_\_\_\_

Vice-Mayor/Councilwoman Karen Davis \_\_\_\_\_

Councilman Dale Swain \_\_\_\_\_

Approved by me this \_\_\_\_ day of \_\_\_\_\_, 2024.

**ATTEST:**

\_\_\_\_\_  
**HONORABLE JESSIE SIMMONS JR.**  
**Mayor – Councilman**

\_\_\_\_\_  
**Christina Dixon - City Clerk**

**EXHIBIT A:**

**ORDINANCE NUMBER 2024-03**

**Sumter County Property Appraiser Parcel Identification Number: A Portion of N08D002**

**THE EAST 368.2 FEET OF TRACT 2, SUMTER FARMS, PLAT NO. 4, ACCORDING TO THE MAP OR PLAT THEREOF, AS RECORDED IN PLAT BOOK 2, PAGE(S) 73, OF THE PUBLIC RECORDS OF SUMTER COUNTY, FLORIDA.**

**Legend**

■ BLM/REG is DBO Summer, PA, Parcels\_2\_14\_2020  
■ BLM/REG is DBO Road/Emmings\_Current

**Bushnell FLU**

**FLU Categories - 2055**

- Residential
  - Conservation\*
  - Ag-P - Agriculture Preserve
  - Ag - Agriculture
  - LDH - Low Density Residential
  - MDH - Moderate Low Density Residential (2.1 du/ac)
  - MDR - Medium Density Residential (4.1 du/ac)
  - MHdH - Medium High Density Residential (6.1 du/ac)
  - MHdV - Medium Very High Density (15.1 du/ac)
  - HEMU - Neighborhood Light Mixed Use (3.1 du/ac)
  - MMU - Neighborhood Mixed Use (4.1 du/ac)
  - CMU - Community Mixed Development (4.1 du/ac)
  - CEB - Central Business District
- T - Transitional
  - T - Commercial
  - T-Campus - Campus Commercial
  - T-Campus - Neighborhood Commercial
  - Light-1/2 Light Industrial
  - GenI - General Industrial
  - P - Public
    - PEI - Public Facilities Infrastructure
    - RVP - RV Park
  - \* - Subject to Agency Determination

**Bushnell Zoning**

- RSF-1
- A-0
- C-1
- C-2
- C-3
- C-B-D
- C-M
- C-O
- M-1
- LSCPA
- MPD
- P
- Pending Annex
- RI-1
- RI-1-A
- RI-2
- RI-3
- RI-4H
- RI-5H
- RI-6H
- RI-7H
- RI-8H
- RI-9H
- RI-10H
- RI-11H
- RI-12H
- RI-13H
- RI-14H
- RI-15H
- RI-16H
- RI-17H
- RI-18H
- RI-19H
- RI-20H
- RI-21H
- RI-22H
- RI-23H
- RI-24H
- RI-25H
- RI-26H
- RI-27H
- RI-28H
- RI-29H
- RI-30H
- RI-31H
- RI-32H
- RI-33H
- RI-34H
- RI-35H
- RI-36H
- RI-37H
- RI-38H
- RI-39H
- RI-40H
- RI-41H
- RI-42H
- RI-43H
- RI-44H
- RI-45H
- RI-46H
- RI-47H
- RI-48H
- RI-49H
- RI-50H
- RI-51H
- RI-52H
- RI-53H
- RI-54H
- RI-55H
- RI-56H
- RI-57H
- RI-58H
- RI-59H
- RI-60H
- RI-61H
- RI-62H
- RI-63H
- RI-64H
- RI-65H
- RI-66H
- RI-67H
- RI-68H
- RI-69H
- RI-70H
- RI-71H
- RI-72H
- RI-73H
- RI-74H
- RI-75H
- RI-76H
- RI-77H
- RI-78H
- RI-79H
- RI-80H
- RI-81H
- RI-82H
- RI-83H
- RI-84H
- RI-85H
- RI-86H
- RI-87H
- RI-88H
- RI-89H
- RI-90H
- RI-91H
- RI-92H
- RI-93H
- RI-94H
- RI-95H
- RI-96H
- RI-97H
- RI-98H
- RI-99H
- RI-100H
- RI-101H
- RI-102H
- RI-103H
- RI-104H
- RI-105H
- RI-106H
- RI-107H
- RI-108H
- RI-109H
- RI-110H
- RI-111H
- RI-112H
- RI-113H
- RI-114H
- RI-115H
- RI-116H
- RI-117H
- RI-118H
- RI-119H
- RI-120H
- RI-121H
- RI-122H
- RI-123H
- RI-124H
- RI-125H
- RI-126H
- RI-127H
- RI-128H
- RI-129H
- RI-130H
- RI-131H
- RI-132H
- RI-133H
- RI-134H
- RI-135H
- RI-136H
- RI-137H
- RI-138H
- RI-139H
- RI-140H
- RI-141H
- RI-142H
- RI-143H
- RI-144H
- RI-145H
- RI-146H
- RI-147H
- RI-148H
- RI-149H
- RI-150H
- RI-151H
- RI-152H
- RI-153H
- RI-154H
- RI-155H
- RI-156H
- RI-157H
- RI-158H
- RI-159H
- RI-160H
- RI-161H
- RI-162H
- RI-163H
- RI-164H
- RI-165H
- RI-166H
- RI-167H
- RI-168H
- RI-169H
- RI-170H
- RI-171H
- RI-172H
- RI-173H
- RI-174H
- RI-175H
- RI-176H
- RI-177H
- RI-178H
- RI-179H
- RI-180H
- RI-181H
- RI-182H
- RI-183H
- RI-184H
- RI-185H
- RI-186H
- RI-187H
- RI-188H
- RI-189H
- RI-190H
- RI-191H
- RI-192H
- RI-193H
- RI-194H
- RI-195H
- RI-196H
- RI-197H
- RI-198H
- RI-199H
- RI-200H
- RI-201H
- RI-202H
- RI-203H
- RI-204H
- RI-205H
- RI-206H
- RI-207H
- RI-208H
- RI-209H
- RI-210H
- RI-211H
- RI-212H
- RI-213H
- RI-214H
- RI-215H
- RI-216H
- RI-217H
- RI-218H
- RI-219H
- RI-220H
- RI-221H
- RI-222H
- RI-223H
- RI-224H
- RI-225H
- RI-226H
- RI-227H
- RI-228H
- RI-229H
- RI-230H
- RI-231H
- RI-232H
- RI-233H
- RI-234H
- RI-235H
- RI-236H
- RI-237H
- RI-238H
- RI-239H
- RI-240H
- RI-241H
- RI-242H
- RI-243H
- RI-244H
- RI-245H
- RI-246H
- RI-247H
- RI-248H
- RI-249H
- RI-250H
- RI-251H
- RI-252H
- RI-253H
- RI-254H
- RI-255H
- RI-256H
- RI-257H
- RI-258H
- RI-259H
- RI-260H
- RI-261H
- RI-262H
- RI-263H
- RI-264H
- RI-265H
- RI-266H
- RI-267H
- RI-268H
- RI-269H
- RI-270H
- RI-271H
- RI-272H
- RI-273H
- RI-274H
- RI-275H
- RI-276H
- RI-277H
- RI-278H
- RI-279H
- RI-280H
- RI-281H
- RI-282H
- RI-283H
- RI-284H
- RI-285H
- RI-286H
- RI-287H
- RI-288H
- RI-289H
- RI-290H
- RI-291H
- RI-292H
- RI-293H
- RI-294H
- RI-295H
- RI-296H
- RI-297H
- RI-298H
- RI-299H
- RI-300H
- RI-301H
- RI-302H
- RI-303H
- RI-304H
- RI-305H
- RI-306H
- RI-307H
- RI-308H
- RI-309H
- RI-310H
- RI-311H
- RI-312H
- RI-313H
- RI-314H
- RI-315H
- RI-316H
- RI-317H
- RI-318H
- RI-319H
- RI-320H
- RI-321H
- RI-322H
- RI-323H
- RI-324H
- RI-325H
- RI-326H
- RI-327H
- RI-328H
- RI-329H
- RI-330H
- RI-331H
- RI-332H
- RI-333H
- RI-334H
- RI-335H
- RI-336H
- RI-337H
- RI-338H
-



# NEW BUSINESS

## *ITEM # 5*

*SECOND AND FINAL READING OF  
ORDINANCE 2024-04, AN ORDINANCE OF  
THE CITY OF BUSHNELL, FLORIDA,  
DESIGNATING CERTAIN REAL PROPERTY  
ANNEXED INTO THE CITY AS RSF-1, SINGLE  
-FAMILY LOW DENSITY RESIDENTIAL, AND  
PROVIDING AN EFFECTIVE DATE. PARCEL:  
PORTION OF PARCEL N08D002 OWNER:  
GREG MOSS REVOCABLE TRUST II*

**ORDINANCE NUMBER 2024-04**  
**Parcel Numbers: A Portion of N08D002**

**AN ORDINANCE OF THE CITY OF BUSHNELL, FLORIDA, DESIGNATING CERTAIN  
REAL PROPERTY ANNEXED INTO THE CITY AS RSF-1, SINGLE-FAMILY LOW  
DENSITY RESIDENTIAL, AND PROVIDING AN EFFECTIVE DATE**

**WHEREAS**, the City of Bushnell, Florida, has adopted a zoning ordinance assigning certain land use classification to all real property located within the City limits; and

**WHEREAS**, certain property, as described in Exhibit "A" attached hereto and incorporated herein, has been annexed into the City; and

**WHEREAS**, the City Council of the City of Bushnell, Florida, has determined that the most appropriate zoning classification for the property is RSF-1, Single-Family Low Density Residential.

**NOW THEREFORE, BE IT ORDAINED AND ESTABLISHED BY THE CITY  
COUNCIL OF THE CITY OF BUSHNELL, FLORIDA, AS FOLLOWS:**

1. The zoning classification of the land described in Exhibit "A" and located within the City limits of the City of Bushnell, Florida, is hereby designated as RSF-1, Single-Family Low Density Residential, zoning district.

2. This Ordinance shall take effect upon its enactment by the City Council.

**THE PROPOSED** Ordinance was read at the regularly scheduled meeting of the Bushnell City Council held on January 8, 2024. Upon motion made by Councilman Swain, and seconded by Vice-Mayor Davis, it was moved that the ordinance be published in a newspaper of general circulation in the City of Bushnell, Sumter County, Florida, in accordance with the requirements of Florida Statutes, and that the ordinance again be presented to the City Council for a second reading and a public hearing at a regular or special meeting of the City Council, such meeting to be held not sooner than ten (10) days from the date of publication. Upon the matter being submitted to a vote, the results were as follows:

Mayor/Councilman Jessie Simmons Jr.	Yea
Councilwoman Margaret A. Thies	Yea
Councilman Dale Barnes	Yea
Vice-Mayor/Councilwoman Karen Davis	Yea
Councilman Dale Swain	Yea

**THE ORDINANCE** having been passed on the first reading, it was moved by \_\_\_\_\_ that the ordinance be passed and ordained on second reading pursuant to notice of public hearing published on \_\_\_\_\_, 2024, in the Sumter Sun Times. This Motion was seconded by \_\_\_\_\_, and upon being submitted to a vote, the results were as follows:

Mayor/Councilman Jessie Simmons Jr.	_____
Councilwoman Margaret A. Thies	_____
Councilman Dale Barnes	_____
Vice-Mayor/Councilwoman Karen Davis	_____
Councilman Dale Swain	_____

Approved by me this \_\_\_\_ day of \_\_\_\_\_, 2024.

**ATTEST:**

\_\_\_\_\_  
**HONORABLE JESSIE SIMMONS JR.**  
**Mayor – Councilman**

\_\_\_\_\_  
**Christina Dixon - City Clerk**

**EXHIBIT A:**

**ORDINANCE NUMBER 2024-04**

**Sumter County Property Appraiser Parcel Identification Number: A Portion of N08D002**

**THE EAST 368.2 FEET OF TRACT 2, SUMTER FARMS, PLAT NO. 4, ACCORDING TO THE MAP OR PLAT THEREOF, AS RECORDED IN PLAT BOOK 2, PAGE(S) 73, OF THE PUBLIC RECORDS OF SUMTER COUNTY, FLORIDA.**



# NEW BUSINESS

## *ITEM # 6*

*SECOND AND FINAL READING OF  
ORDINANCE 2024-05, AN ORDINANCE  
OF THE CITY OF BUSHNELL, FLORIDA  
ADOPTING AND AMENDING THE CITY OF  
BUSHNELL FEE SCHEDULE SETTING  
FORTH FEES AND CHARGES FOR VARIOUS  
SERVICES PROVIDED BY THE CITY'S  
PLANNING AND ZONING DEPARTMENT,  
INCLUDING REIMBURSEMENT OF  
INCIDENTAL CHARGES INCURRED BY THE  
CITY IN PROVIDING SUCH SERVICES;  
PROVIDING FOR CONFLICTS; AND  
PROVIDING FOR AN EFFECTIVE DATE.*

## **ORDINANCE 2024-05**

**AN ORDINANCE OF THE CITY OF BUSHNELL, FLORIDA ADOPTING AND AMENDING THE CITY OF BUSHNELL FEE SCHEDULE SETTING FORTH FEES AND CHARGES FOR VARIOUS SERVICES PROVIDED BY THE CITY'S PLANNING AND ZONING DEPARTMENT, INCLUDING REIMBURSEMENT OF INCIDENTAL CHARGES INCURRED BY THE CITY IN PROVIDING SUCH SERVICES; PROVIDING FOR CONFLICTS; AND PROVIDING FOR AN EFFECTIVE DATE.**

**WHEREAS**, the City of Bushnell provides various services to the citizens and residents of the City and to owners of real property lying within the municipal limits of the City of Bushnell, as well as to businesses and other persons and entities desiring, requesting, or requiring such services, including, but not limited to, services associated with building inspections, development plan review, review of applications for annexation, zoning changes, future land use plan amendments, and code enforcement; and

**WHEREAS**, the City of Bushnell is authorized by laws of Florida, the City's Charter and ordinance to assess fees for such various services and to recover incidental costs and expenses associated with providing such services; and

**WHEREAS**, the City of Bushnell has reviewed the time, costs, and expense expended by the City's employees, agents, consultants, and contract professional in providing various services as herein set forth; and

**WHEREAS**, the City Council of the City of Bushnell, Florida, has determined that in order to promote and serve the best interest of the health, safety, and welfare of the citizens of the City of Bushnell, Florida, it is appropriate and proper to adopt a schedule setting forth the fees the City will charge for various services and the charges to recover costs and expenses incurred by the City in providing the services.

**NOW THEREFORE, BE IT ORDAINED AND ESTABLISHED BY THE CITY COUNCIL OF THE CITY OF BUSHNELL, FLORIDA, THAT THE FOLLOWING CITY OF BUSHNELL LAND DEVELOPMENT REGULATIONS FEE SCHEDULE IS HEREBY ADOPTED:**

1. **SEE EXHIBIT "A" ATTACHED HERETO AND INCORPORATED HEREIN BY REFERENCE.**
2. All ordinances or parts of ordinances, resolutions or parts of resolutions, which are in conflict with this ordinance are hereby repealed, to the extent necessary to alleviate the conflict, but shall continue in effect insofar as they are not in conflict herewith.
3. This Ordinance shall take effect upon its enactment by the City Council.

**THE PROPOSED** Ordinance was read at the regularly scheduled meeting of the Bushnell City Council held on January 8, 2024. Upon motion made by Councilman Swain, and seconded by Councilwoman Thies, it was moved that the Ordinance be published in a newspaper of general circulation in the City of Bushnell, Sumter County, Florida, in accordance with the requirements of Florida Statutes, and that the Ordinance again be presented to the City Council for a second reading and a public hearing at a regular or special meeting of the City Council, such meeting to be held not sooner than ten (10) days from the date of publication. Upon the matter being submitted to a vote, the results were as follows:

Mayor/Councilman Jessie Simmons Jr.	Yea
Councilwoman Margaret A. Thies	Yea
Councilman Dale Barnes	Yea
Vice-Mayor/Councilwoman Karen Davis	Yea
Councilman Dale Swain	Yea

**THE ORDINANCE** having been passed on the first reading, it was moved by \_\_\_\_\_ that the Ordinance be passed and ordained on the second reading pursuant to notice of public hearing published on the \_\_\_\_ and \_\_\_\_ days of \_\_\_\_\_ 2024, in the Sumter Sun Times. This Motion was seconded by \_\_\_\_\_ and upon being submitted to a vote, the results were as follows:

Mayor/Councilman Jessie Simmons Jr.	_____
Councilwoman Margaret A. Thies	_____
Councilman Dale Barnes	_____
Vice-Mayor/Councilwoman Karen Davis	_____
Councilman Dale Swain	_____

Approved by me this \_\_\_\_ day of \_\_\_\_\_, 2024.

---

**HONORABLE JESSIE SIMMONS JR.**  
**Mayor - Councilman**

**ATTEST:**

---

**Christina Dixon - City Clerk**

Exhibit A

City of Bushnell

Land Development Regulations Fee Schedule

Application	Fee
<b>Comprehensive Plan Amendments</b>	
Large Scale	\$5,075
Small Scale	\$2,575
Text Amendment	\$1,075
<b>Rezoning</b>	
Rezoning with Concurrent Comp. Plan Amend.	\$0
Rezoning – Non PD	\$575
Planned Development	\$2,675
PD Amendments	\$600
PD Extension Request	\$100
<b>Site Plan – Non-Residential &amp; Institutional</b>	
Site Plan & One Resubmittal	\$2,000
3 <sup>rd</sup> & Subsequent Site Plan Resubmittals*	\$1,000 each
Minor Site Plan & One Resubmittal	\$250
3 <sup>rd</sup> & Subsequent Minor Site Plan Resubmittals*	\$125
<b>Site Plan – Residential</b>	
Site Plan	\$35
<b>Subdivisions</b>	
Preliminary Plan & One Resubmittal	\$1,075
3 <sup>rd</sup> & Subsequent Preliminary Plan Resubmittals*	\$537.50 each
Improvement Plan & One Resubmittal	\$1,075
3 <sup>rd</sup> & Subsequent Improvement Plan Resubmittals*	\$537.50 each
Final Plat & One Resubmittal	\$700
3 <sup>rd</sup> & Subsequent Final Plat Resubmittals*	\$350 each
Re-Plat of Subdivision & One Resubmittal	\$700
3 <sup>rd</sup> & Subsequent Re-Plant of Subdivision Resubmittals*	\$350 each
Minor Lot Split & One Resubmittal	\$300
3 <sup>rd</sup> & Subsequent Minor Lot Split Resubmittals*	\$150 each
<b>Concurrency – Non-Residential</b>	
Concurrency Reservation	\$200
<b>Concurrency – Residential</b>	
Concurrency Reservation	\$50
<b>Vacate</b>	
Right-of-Way	\$325
Plat	\$825
<b>Accessory Structures</b>	
Residential Compliance Review	\$35
<b>Development of Regional Impact</b>	
Application for Development Approval	\$10,075

DRI Substantial Deviation	\$8,075
Community Development District Petitions	\$15,000
CDD Boundary Amendment	\$1,500
Notice of Proposed Change	\$2,000
<b>Appeals</b>	
Appeal	\$375
<b>Other</b>	
Final Clearance Package	\$1,200
Partial Clearance Package	\$1,200
Phased Clearance Package	\$1,200 each phase
Annexation	\$1,000
Conditional Use Permit	\$6,000
Special Exception or Variance	\$575
Temporary Use	\$100
Internet Café Operating Permit	\$6,000
Sign Permit	\$50
Tree Removal Permit	\$50
Commercial Paint Application	\$0
Business Registration / Occupational License	\$0
<b>Printed Copies</b>	
Comprehensive Plan	\$75
Land Development Regulations	\$75
Design District Standards	\$50
<b>Miscellaneous Services</b>	
Alcohol & Tobacco Sign-Off	\$35
Zoning Compliance Letter	\$35
Additional research to support land use/rezoning compliance.	\$60 per hour
<b>Additional Services</b>	
Copies (8.5" x 11")	\$0.15 per page
Research	\$30 per hour – 1 hour minimum
<b>Utility Department Services</b>	
Inspection Fee for Electric/Water/Sewer, New Construction	\$25 per hour not to exceed 1.5% of improvements
Maps (24" x 35")	\$10
Maps (11" x 17")	\$5



# **NEW BUSINESS**

## **ITEM # 7**

### ***FIRST READING OF ORDINANCE***

***2024-06, AN ORDINANCE OF THE CITY OF BUSHNELL, FLORIDA GRANTING CONSENT FOR THE INCLUSION OF ALL OF ITS INCORPORATED AREA MUNICIPAL SERVICE BENEFIT OR TAXING UNITS FOR FIRE PREVENTION AND SUPPRESSION AND NON-TRANSPORT AND TRANSPORT EMERGENCY MEDICAL SERVICE; APPROVING AN AMENDMENT OF THE INTERLOCAL SERVICE BOUNDARY AGREEMENT AND AMENDMENT AND RESTATEMENT OF THE INTERLOCAL SERVICE BOUNDARY AGREEMENT; RENEWING THE INTERLOCAL SERVICE BOUNDARY AGREEMENT FOR A PERIOD OF TWENTY (20) YEARS; PROVIDING FOR RESOLUTION OF CONFLICTS; AND PROVIDING FOR AN EFFECTIVE DATE.***

## **ORDINANCE 2024-06**

**AN ORDINANCE OF THE CITY OF BUSHNELL, FLORIDA GRANTING CONSENT FOR THE INCLUSION OF ALL OF ITS INCORPORATED AREA MUNICIPAL SERVICE BENEFIT OR TAXING UNITS FOR FIRE PREVENTION AND SUPPRESSION AND NON-TRANSPORT AND TRANSPORT EMERGENCY MEDICAL SERVICE; APPROVING AN AMENDMENT OF THE INTERLOCAL SERVICE BOUNDARY AGREEMENT AND AMENDMENT AND RESTATEMENT OF THE INTERLOCAL BOUNDARY AGREEMENT FIRE SERVICES SUB-AGREEMENT; RENEWING THE INTERLOCAL SERVICE BOUNDARY AGREEMENT FOR A PERIOD OF TWENTY (20) YEARS; PROVIDING FOR RESOLUTION OF CONFLICTS; AND PROVIDING FOR AN EFFECTIVE DATE.**

### **RECITALS:**

**WHEREAS**, the City of Bushnell ("City") possesses Home Rule powers pursuant to Article VIII, Section 2(b), Florida Constitution and Section 166.021, Florida Statutes; and,

**WHEREAS**, the Sumter County Board of County Commissioners ("County") possesses powers of self-government as provided by general or special law, so long as such acts are in the common interest of the people of the County, said powers being held and exercised pursuant to Article VIII, Section 1 (f), Florida Constitution and Section 125.01, Florida Statutes; and

**WHEREAS**, the Florida Interlocal Cooperation Act of 1969, Section 163.01, Florida Statutes, encourages and empowers local governments to cooperate with one another on matters of mutual interest and advantage, and provides for interlocal agreements on matters such as annexation, joint planning, and service provision; and,

**WHEREAS**, the Municipal Annexation or Contraction Act, Chapter 171, Part I, Florida Statutes, and the Interlocal Service Boundary Agreement Act, Chapter 171, Part II, Florida Statutes, recognize the use of interlocal service boundary agreements and joint planning agreements to coordinate future land use and public facilities and services, and,

**WHEREAS**, the Local Government Comprehensive Planning and Land Development Regulation Act, Chapter 163, Part II, Florida Statutes, requires that counties and cities include in their respective planning efforts intergovernmental coordination and mechanisms for identifying and implementing joint planning areas and service provision; and,

**WHEREAS**, the City adopted Ordinance No. 2010-21, as amended, on December 6, 2010 and the County adopted Ordinance 2010-12 on December 5, 2010, as amended, establishing the Interlocal Services Boundary Agreement and Joint Planning Area to memorialize and codify the consolidated and coordinated effort to efficiently and effectively provide public facilities and services; and

**WHEREAS**, Sumter County continued a countywide Municipal Service Benefit Unit (MSBU) during the term of this Interlocal Service Boundary Agreement and the City acknowledges and consents to its continuation including along fire prevention and suppression and non-transport and transport emergency medical services ("Fire and EMS Services"); and

**WHEREAS**, Sumter County had a project-based fire impact fee prior to and during the term of this Interlocal Service Boundary Agreement and the City acknowledges and consents to Sumter County creating a fire impact fee within the City's jurisdiction to meet the capital capacity needs of the Fire and EMS Services; and

**WHEREAS**, Section 125.01(q), Florida Statutes requires consent by ordinance of the governing body of the affected municipality where the County establishes municipal services taxing units (MSTUs); and

**WHEREAS**, the Fire Services Sub-Agreement requires updating to, among other things, grant consent to the County to include all of the incorporated area of the City in MSBUs, and/or MSTUs to provide Fire and EMS Services and other properties located within the municipal limits of the City; and

**WHEREAS**, the City and County have found a necessity for an Amendment and Restatement of the Interlocal Service Boundary Agreement and Fire Sub-Agreement between the City and the County, a fully executed copy of which is attached hereto and made a part of this ordinance as "Exhibit A", to be codified in full.

**NOW THEREFORE**, be it ordained by the City Council of the City of Bushnell, Florida, as follows:

**SECTION 1. FIRE SUB-AGREEMENT:** The Amendment and Restatement of the Interlocal Service Boundary Agreement Fire Services Sub-Agreement between the City of Bushnell and Sumter County, attached hereto as "Exhibit A", is hereby adopted and incorporated herein, to be codified as a provision of the City of Bushnell Code of Ordinances, along with the terms of this Ordinance.

**SECTION 2. CONSENT TO THE CONTINUATION OF MUNICIPAL SERVICE BENEFIT UNIT(S) (MSBUs):** The City Council of the City of Bushnell hereby formally consents to the continuation of the imposition municipal benefit unit(s) (MSBUs) within its jurisdiction and incorporated area for Fire and EMS Services purposes only. Such consent shall be for a term of twenty (20) years.

**SECTION 3. CONSENT TO ESTABLISH MUNICIPAL SERVICE TAXING UNIT(S) (MSTUs):** The City Council of the City of Bushnell hereby formally consents to the inclusion of all of the incorporated area of the City of Bushnell in the establishment by Sumter County of municipal service taxing units (MSTUs) for Fire and EMS Services within its jurisdiction. Such consent shall be for a term of twenty (20) years.

**SECTION 4. CONFLICT:** All ordinances or parts of ordinances in conflict herewith are hereby repealed.

**SECTION 5. SEVERABILITY:** If any section, subsection, sentence, clause, phrase of this ordinance, or any particular application thereof shall be held invalid by any court, administrative agency, or other body with appropriate jurisdiction, the remaining section, subsection, sentences, clauses, or phrases under application shall not be affected thereby.

**SECTION 6. EFFECTIVE DATE** This ordinance shall take effect upon final approval by the City Council of the City of Bushnell and final approval by the Sumter County Board of County Commissioners of an ordinance adopting the attached Amended and Restated Interlocal Service Boundary Agreement Fire Sub-Agreement, whichever date is later.

**SECTION 7. TERM.** The term of the Interlocal Service Boundary Agreement shall renew for a period of twenty (20) years commencing on the effective date of this Ordinance. The effective date of this ordinance shall be the date of final adoption by the City or County, whichever is later. All other provisions of the Interlocal Service Boundary Agreement not otherwise expressly modified herein shall remain in full force and effect

**THE PROPOSED** Ordinance was read at the regularly scheduled meeting of the Bushnell City Council held on February 5, 2024. Upon motion made by \_\_\_\_\_, and seconded by \_\_\_\_\_, it was moved that the Ordinance be published in a newspaper of general circulation in the City of Bushnell, Sumter County, Florida, in accordance with the requirements of Florida Statutes, and that the Ordinance again be presented to the City Council for a second reading and a public hearing at a regular or special meeting of the City Council, such meeting to be held not sooner than ten (10) days from the date of publication. Upon the matter being submitted to a vote, the results were as follows:

Mayor/Councilman Jessie Simmons Jr. \_\_\_\_\_

Vice-Mayor/Councilwoman Karen Davis \_\_\_\_\_

Councilwoman Margaret A. Thies \_\_\_\_\_

Councilman Dale Barnes \_\_\_\_\_

Councilman Dale Swain \_\_\_\_\_

**THE ORDINANCE** having been passed on the first reading, it was moved by \_\_\_\_\_ that the Ordinance be passed and ordained on the second reading pursuant to notice of public hearing published on the \_\_\_\_ and \_\_\_\_ days of \_\_\_\_\_ 2024, in the Sumter Sun Times. This Motion was seconded by \_\_\_\_\_ and upon being submitted to a vote, the results were as follows:

Mayor/Councilman Jessie Simmons Jr. \_\_\_\_\_

Vice-Mayor/Councilwoman Karen Davis

\_\_\_\_\_

Councilwoman Margaret A. Thies

\_\_\_\_\_

Councilman Dale Barnes

\_\_\_\_\_

Councilman Dale Swain

\_\_\_\_\_

Approved by me this \_\_\_\_ day of \_\_\_\_\_, 2024.

\_\_\_\_\_  
**HONORABLE JESSIE SIMMONS JR.**  
**Mayor - Councilman**

**ATTEST:**

\_\_\_\_\_  
**Christina Dixon - City Clerk**

## **EXHIBIT A**

### **SECOND AMENDMENT AND RESTATEMENT OF THE INTERLOCAL SERVICE BOUNDARY AGREEMENT FIRE SERVICE SUB-AGREEMENT BETWEEN SUMTER COUNTY, FLORIDA AND THE CITY OF BUSHNELL, FLORIDA**

**THIS AMENDMENT AND RESTATEMENT OF THE INTERLOCAL SERVICE BOUNDARY AGREEMENT FIRE SERVICE SUB-AGREEMENT** is made and entered into on this \_\_\_\_ day of \_\_\_\_\_ 2024, by and between the Sumter County Board of County Commissioners, a political subdivision of the State of Florida (hereinafter “COUNTY”) and the City of Bushnell a municipal corporation of the State of Florida (hereinafter “CITY”), both of whom understand and agree as follows:

WHEREAS, the City possesses Municipal Home Rule Powers pursuant to Article VIII, Section 2 (b), Florida Constitution and Section 166.021, Florida Statutes; and

WHEREAS, the County possesses powers of self-government as provided by general or special law, so long as such acts are in the common interest of the people of the County, said powers being held and exercised pursuant to Article VIII, Section 1 (f), Florida Constitution and Section 125.01, Florida Statutes: and

WHEREAS, the County provides fire prevention and suppression and non-transport and transport emergency medical services (“Fire and EMS Services”) in the unincorporated and incorporated areas of the county; and

WHEREAS, the County provides funding through September 30, 2024 for Fire and EMS Services through federal and state grants, County General Fund, Sumter County Fire Impact Fees, Sumter County Fire District Municipal Services Benefit Unit(s) (MSBUs) Assessment; and

WHEREAS, the County and City recognize the most efficient approach to assuring adequate Fire and EMS Services is a coordinated and unified approach between the County and the City; and

WHEREAS, the County and City acknowledge increased coordination in Fire and EMS Services systems planning, construction, and maintenance will result in a more efficient expenditure of funds and provide enhanced level of service within the City; and

WHEREAS, the Florida Interlocal Cooperation Act of 1969, Section 163.01, Florida Statutes, encourages and empowers local government to cooperate on matters of mutual interest and advantage, and provides for interlocal agreements between local governments on matters such as roads; and

WHEREAS, the State Comprehensive Plan requires local governments to protect the substantial investment in public facilities that already exist and to plan for and finance new facilities in a timely, orderly, and efficient manner; and

WHEREAS, the County may consider effective October 1, 2024, to no longer fund the Fire and EMS Services from its General Fund for the two (2) recognized fire departments operating in Sumter County; and

WHEREAS, the County and City agree that the direct funding for Fire and EMS Services, including fire impact fees, charges for services, special assessment from the MSBUs, and municipal service taxing units (MSTUs) are required to provide the most efficient and effective fire prevention and suppression and non-transport and transport emergency medical services; and

WHEREAS, the County and City agree that the County's creation of a dependent district requires the creation of separate MSBUs and MSTUs with only Sumter County Fire & EMS serving in the City's jurisdiction and incorporated area;

NOW, THEREFORE, in consideration of the mutual covenants set forth in this Agreement, the receipt and sufficiency of which are hereby acknowledged, the City and the County agree that a coordinated and unified approach to Fire and EMS Services results in a more efficient and effective method of service and promotes the safety and welfare for all of the citizens of Sumter County and agree a need exists to continue said service delivery arrangements in the following manner:

1. Service Delivery Agreement. The County shall continue to serve as the single, unified point of service for Fire and EMS Services for the City of Bushnell.
2. Funding.
  - a) The County may establish a Municipal Services Benefit Units (MSBUs) and Municipal Services Taxing Units (MSTUs) to levy special assessments or ad-valorem taxes to fund County Fire and EMS Services as authorized by Florida Statutes. The City hereby consents and grants authority to the County to include all of the incorporated area of the City of Bushnell a municipal service benefit or taxing unit created by the County for Fire and EMS Services. The term of this consent and authorization shall be consistent with the term of the Interlocal Service Boundary Agreement and set by ordinance in compliance with Section 125.01(q), Florida Statutes.
  - b) The County shall collect one-hundred percent (100%) of any applicable County fire impact fees within any affected areas of the City, to mitigate for capital capacity impacts to County Fire and EMS Services, and
  - c) City and County will work together on funding sources for capital improvements relative to Fire and EMS Services within the MSA.

3. Fire Inspections and Plan Review. Consistent with the existing interlocal agreement(s), the County, shall, pursuant to Section 633.0215, Florida Statutes, and Section 901 of Florida Building Code, utilize the Florida Fire Prevention Code in providing all fire prevention/safety inspections and complete all fire building plans reviews within the City and unincorporated areas.
4. Classification of properties within the Joint Planning Area of Bushnell and Sumter County. All property within the Joint Planning Area of Bushnell and Sumter County shall be classified as “urbanized development” under the NFPA 1141:1.3.1 (2017, ed.) as part of the 7th (2020) edition of the Florida Fire Prevention Code.

**End of Fire Service Sub-Agreement**



# **NEW BUSINESS**

## ***ITEM # 8***

***FIRST READING OF ORDINANCE  
2024-07, AN ORDINANCE OF THE CITY OF  
BUSHNELL, FLORIDA, ANNEXING CERTAIN  
REAL PROPERTY INTO THE CORPORATE  
LIMITS OF THE CITY BY VOLUNTARY  
ANNEXATION, REDEFINING THE  
BOUNDARIES OF THE CITY TO INCLUDE  
SUCH LANDS, AND PROVIDING AN  
EFFECTIVE DATE. PARCEL: N15-067 OWNERS:  
DAVID AND JENNIFER JOHNSON AND  
DEBORAH HAGIN***

**ORDINANCE NUMBER 2024-07**  
**Parcel Number: N15-067**

**AN ORDINANCE OF THE CITY OF BUSHNELL, FLORIDA, ANNEXING CERTAIN REAL PROPERTY INTO THE CORPORATE LIMITS OF THE CITY BY VOLUNTARY ANNEXATION, REDEFINING THE BOUNDARIES OF THE CITY TO INCLUDE SUCH LANDS, AND PROVIDING AN EFFECTIVE DATE**

**WHEREAS**, Chapter 171, Florida Statutes, provides procedures whereby a municipality may annex real property reasonably compact and contiguous to the boundaries of the municipality upon petition of the owners of the real property; and

**WHEREAS**, David Johnson, and Jennifer Johnson, husband and wife, and Deborah Hayes Hagin, a single woman, are the owners (hereinafter “Owner”) of certain real property described below, that is situated outside of the municipal limits of the City of Bushnell, Sumter County, Florida, and the Owner has petitioned that the described property be annexed to and become a part of the City of Bushnell. Said property being more particularly described as follows:

**SEE LEGAL DESCRIPTION AND MAP ATTACHED HERETO AS EXHIBIT “A”  
AND INCORPORATED HEREIN BY REFERENCE;**

and

**WHEREAS**, the City Council of the City of Bushnell, Florida, has determined that the subject property is the proper subject of annexation; and

**WHEREAS**, the Owner has formally petitioned the City Council for such voluntary annexation and that said petition bears the signature of the Owner or Owner’s representative; and

**WHEREAS**, it has been determined by the City Council that it is in the best interest of the City of Bushnell, Florida, to have such property incorporated into the City limits; that the property is reasonably compact and contiguous to the boundaries of the City; that the requested annexation will not result in the creation of enclaves within the corporate boundaries of the City of Bushnell; and that the future use of the property to be annexed is for urban purposes.

**NOW THEREFORE BE IT ORDAINED BY THE CITY COUNCIL OF THE CITY OF BUSHNELL, FLORIDA, AS FOLLOWS:**

1. The following described property:

**SEE EXHIBIT “A” ATTACHED HERETO AND INCORPORATED  
HEREIN BY REFERENCE**

is hereby annexed to and is made part of the territorial boundaries of the City of Bushnell, Florida, a municipal corporation.

2. That the corporate limits and the territorial boundaries of the City of Bushnell, Sumter County, Florida, shall embrace, include, and contain the following real property lying in Sumter County, Florida, to-wit:

**SEE EXHIBIT “A” ATTACHED HERETO AND INCORPORATED  
HEREIN BY REFERENCE**

3. This ordinance shall take effect upon its enactment by the City Council.

**THE PROPOSED** Ordinance was read at the regularly scheduled meeting of the Bushnell City Council held on February 5, 2024. Upon motion made by \_\_\_\_\_, and seconded by \_\_\_\_\_, it was moved that the ordinance be published in a newspaper of general circulation in the City of Bushnell, Sumter County, Florida, in accordance with the requirements of Florida Statutes, and that the ordinance again be presented to the City Council for a second reading and a public hearing at a regular or special meeting of the City Council, such meeting to be held not sooner than ten (10) days from the date of publication. Upon the matter being submitted to a vote, the results were as follows:

Mayor/Councilman Jessie Simmons Jr.	_____
Vice-Mayor/Councilwoman Karen Davis	_____
Councilwoman Margaret A. Thies	_____
Councilman Dale Barnes	_____
Councilman Dale Swain	_____

**THIS ORDINANCE** having been passed on the first reading, it was moved by \_\_\_\_\_ that the ordinance be passed and ordained on second reading pursuant to notice of public hearing,

published on the \_\_\_\_ day of \_\_\_\_\_, 2024, in the Sumter County Times. This Motion was seconded by \_\_\_\_\_ and upon being submitted to a vote, the results were as follows:

Mayor/Councilman Jessie Simmons Jr. \_\_\_\_\_

Vice-Mayor/Councilwoman Karen Davis \_\_\_\_\_

Councilwoman Margaret A. Thies \_\_\_\_\_

Councilman Dale Barnes \_\_\_\_\_

Councilman Dale Swain \_\_\_\_\_

That upon being finally passed and becoming an ordinance of the City of Bushnell, Florida, the ordinance so adopted, or a certified copy thereof, shall be filed with the Clerk of the Circuit Court in Sumter County, Florida, the Chief Administrative Office of Sumter County, and with the Department of State, State of Florida.

Approved by me this \_\_\_\_ day of \_\_\_\_\_, 2024.

**ATTEST:**

\_\_\_\_\_  
**HONORABLE JESSIE SIMMONS JR.**  
**Mayor – Councilman**

\_\_\_\_\_  
**Christina Dixon - City Clerk**

**EXHIBIT “A”**

**ORDINANCE NUMBER 2024-07**

**Sumter County Property Appraiser Parcel Identification Number: N15-067**

**The Southeast ¼ of the Northwest ¼ of the Southeast ¼, Section 15, Township 21 South,  
Range 22 East, Sumter County, Florida.**

PETITION FOR VOLUNTARY ANNEXATION

TO: THE BUSHNELL CITY COUNCIL  
City of Bushnell  
State of Florida

Come now the Owner or Legal Representative whose name(s) appear below:

Legal Owner

Name(s): David & Jennifer Johnson & Deborah Hagin

Mail Address: 641 SE 67th Ave

City, State, Zip: Bushnell, FL 33513

Phone No. ( 386 ) 466-7084

| Home | Cell | Business

being all of the owner(s) of the following described property:

PARCEL NUMBER: 013-067 SEC. 15 TWP. 21 RGE. 22

I warrant: The City of Bushnell is not responsible for the accuracy of the jurisdictional or associated legal description of the real property that is subject of this annexation application. It is the responsibility of the applicant to provide a true and correct legal description of the property that is to be annexed into the City of Bushnell.

• CURRENT COUNTY ZONING RP4D

CURRENT COUNTY LANDUSE

As Rural Residential

• REQUESTED CITY ZONING: RSF-2

REQUESTED CITY LANDUSE

As RSF-2

Do hereby petition the City council for the City of Bushnell, Florida, to annex the described property into the City of Bushnell, and to re-define the City limits of the City of Bushnell in such manner as to include such property.

Petitioner(s) hereby state:

I understand that all rules, ordinances, land development regulations and taxation of the City will apply upon annexation to the City of Bushnell. I have been provided a summary of above mentioned information.

This petition has been executed on

December 22

20 23

OWNER(S) OR LEGAL REPRESENTATIVE

SIGNATURE

David Johnson

Printed Name

SIGNATURE

Jennifer L. Johnson

Printed Name

Deborah L. Hagin Deborah L. Hagin

SWORN TO ME AND SUBSCRIBED BEFORE ME THIS

22

DAY OF

22

20 23


PERSONALLY KNOWN TO ME ☒ OR

OR

IDENTIFICATION PROVIDED DL NO.

SIGNATURE OF NOTARY

Angela Haybron



COPY OF DRIVER LICENSE ATTACHED ☒

COPY OF PROPERTY DEED ATTACHED ☒

LAND USE VERIFIED ☒

ZONING VERIFIED ☒

CONFIRMED BY APPLICANT ☒

APPLICATION RECEIVED BY THE CITY OF BUSHNELL, FLORIDA, ON

January 4 20 24

**RSF-1 "Single-Family Low Density Residential"** This district is established to implement comprehensive plan policies for managing low-density, single-family residential development at a density not to exceed one (1) single-family dwelling unit per acre. The RSF-1 district is established to provide conventional single-family residential home sites on larger parcels, preserve open space, and manage future densities in order to protect areas adjacent to rural land uses and environmentally sensitive areas.

1) Permitted uses.

- A) Single-family conventional detached dwelling units.
- B) Guest/servant quarters not to exceed thirty (30) percent of living area of the principal dwelling unit pursuant to Supplemental Regulations chapter of this Code.
- C) Customary accessory structures and uses incidental to the principal structure. Accessory structures shall be limited in size to a maximum of thirty-five (35) percent of the square footage of the principal structure.
- D) Licensed community residential homes with one to six (1—6) residents provided that a minimum of one thousand feet (1,000') separation is maintained from any other community residential home with 1-6 residents. F.S.419.001 (1)(a) F.S. 419.001(2)
- E) Bed and breakfast inns.
- F) Home occupations pursuant to Section 65.28 of this Code.
- G) Neighborhood recreational facilities.
- H) Agriculture. A minimum of five (5) acres is required for the keeping, harboring or maintaining of livestock or fowl. Accessory structures and uses incidental to agricultural activity shall maintain a setback of two-hundred (200) feet from any lot line.
- I) Family child care homes subject F.S. requirements.
- J) Boarding and rooming houses provided the total number of boarders and rooms does not exceed two (2) and that any state law governing such use is complied with.
- K) Equestrian facilities.
- L) Wholesale nursery utilizing field grown plants, shrubs, and/or trees.
- M) Tents.

2) Uses expressly prohibited.

- A) Single-family attached dwelling units.
- B) Multi-family residential dwelling units.
- C) Two-family (duplex) dwelling units.
- D) Commercial land uses.
- E) Industrial land uses.
- F) Any use prohibited by city, state or federal law.
- G) Manufactured homes.

3) Design standards.

- A) Minimum lot area shall be one (1) acre (forty-three thousand five hundred sixty (43,560) square feet). Subdivisions may be designed to allow clustering of residential dwelling units; however, overall density may not exceed one (1) dwelling unit per acre.
- B) Minimum lot width at the building setback line shall be one hundred (100) feet. Minimum lot widths may be reduced to sixty (60) feet if clustering of units is provided.
- C) Maximum building height shall not exceed forty (40) feet.
- D) Minimum setback requirements:
  - 1. Front yard setback:
    - a. Local roadway: Twenty-five (25) feet.
    - b. Collector roadway: Thirty (30) feet.
    - c. Arterial roadway: Thirty five (35) feet.
  - 2. Side yard setback when adjoining:
    - a. Another lot: Ten (10) feet.
    - b. Local roadway: Twenty-five (25) feet.
    - c. Collector roadway: Thirty (30) feet.
    - d. Arterial roadway: Thirty five (35) feet.
  - 3. Rear yard setback: Twenty (20) feet

4. Where a front yard of lesser depth than required exists in front of dwellings on more than sixty (60) percent of lots of record on one (1) side of the street in any one (1) block in an RSF-1 district, the depth of the front yard for any building hereafter erected or replaced on any lot in such block need not be greater than the average depth of front yards of existing buildings.
- E) Minimum accessory uses and structures setback requirements. All accessory use buildings and uses shall be located only in the rear yard except that parking may be located in a side and front yard.
    - 1. Rear yard setback: Twenty (20) feet
  - F) The maximum impervious surface ratio (which includes building coverage) shall not exceed thirty-five (35) percent.
  - G) Minimum floor area shall not be less than eight hundred (800) square feet which does not include porches, garages, utility rooms, etc.



# City of Bushnell Petition for Annexation Petition for Future Land Use and Zoning Map Amendment



**Legend**  
SUMTERGIS DBO Sumter\_PA\_Parcels\_2\_14\_2020  
SUMTERGIS DBO RoadCentelines\_Current

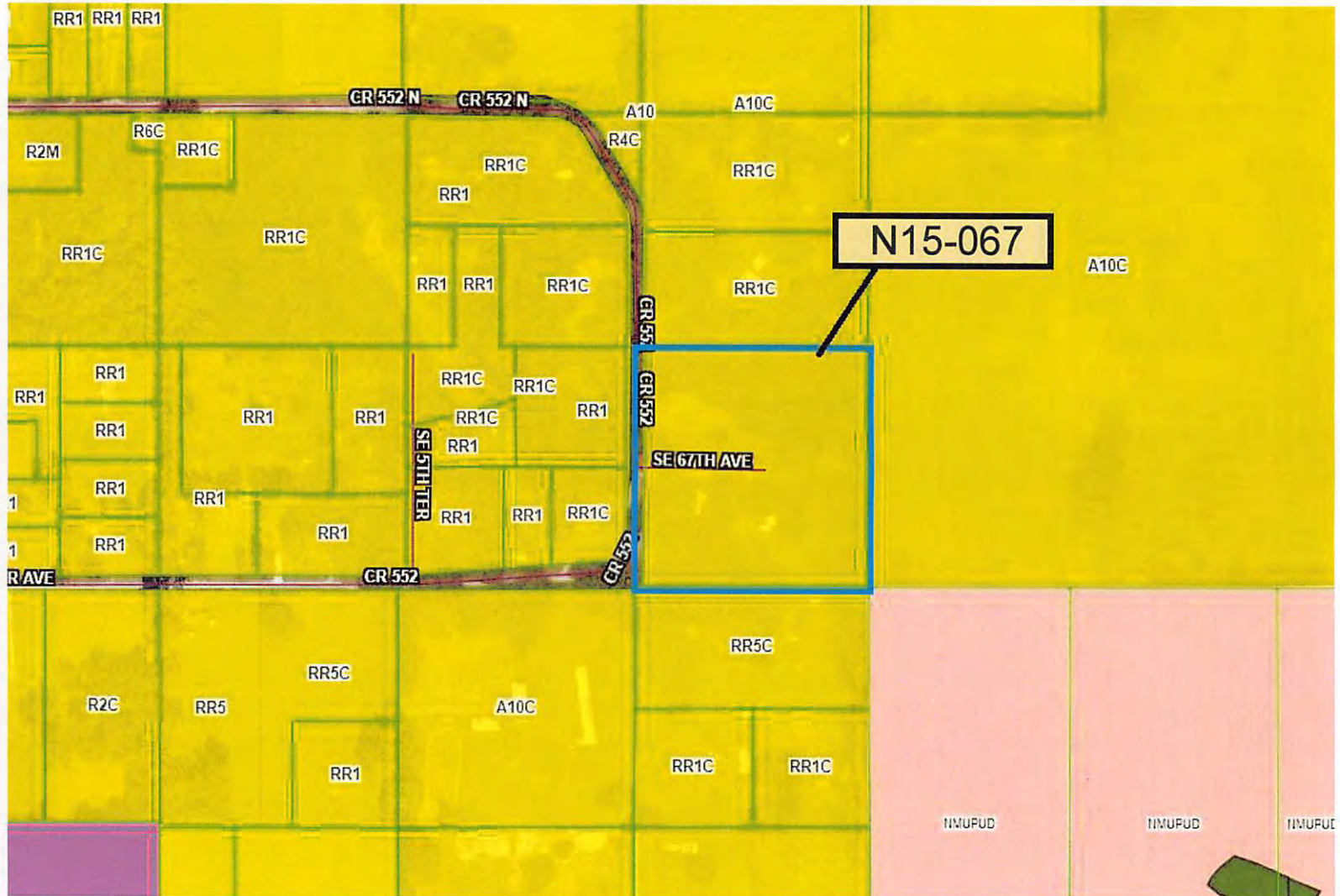
## Bushnell FLU

### FLU Categories - 2035

- Conservation\*
- Ag-P - Agriculture Preserve
- Ag - Agriculture
- LDLDR - Low Density Residential (2.1 du/ac)
- MOR - Medium Density Residential (4.1 du/ac)
- MHDR - Medium High Density Residential (6.1 du/ac)
- NMHD - Multi-Family High Density (15.1 du/ac)
- NLMU - Neighborhood Light Mixed Use (3.1 du/ac)
- NMU - Neighborhood Mixed Use (4.1 du/ac)
- CMU - Community Mixed Development (4.1 du/ac)
- CBD - Central Business District
- T - Transitional
- G-Comm - General Commercial
- N-Comm - Neighborhood Commercial
- L-Ind - Light Industrial
- G-Ind - General Industrial
- P - Public
- PF1 - Public Facilities Infrastructure
- RVP - RV Park
- \* - Subject to Agency Determination

## Bushnell Zoning

- RSF-1
- A0
- C-1
- C-2
- C-3
- C-B-D
- CM
- C-O
- I-1
- LSCPA
- MPD
- P
- Pending Annex
- R-1
- R-1-A
- R-2
- R-3
- RMH
- RVP
- WRA
- RSF-4 (EQUIV R-1) RSF-4
- CFD (EQUIV P) Comm Facilities District
- PPD (EQUIV P) Public Facilities District
- PUO (EQUIV MPD) Public Utility District
- RSF-4 (EQUIV R-1-A) RSF-4
- RSF-6 (EQUIV R-2) RSF-6
- RSF-10 (EQUIV R-2) RSF-10
- RVP-12 (EQUIV RVP) RVP-12
- C-3 (EQUIV CM)
- RSF-6 (EQUIV R-3) RSF-6
- RSF-10 (EQUIV R-3) RSF-10
- RSF-6 (EQUIV RMH) RSF-6
- RMH-6 (EQUIV RMH) RMH-6
- RMF-15 (EQUIV R-3) RMF-15
- I-2
- NMUPUD
- RSF-2
- Agricultural: one unit per ten acres
- Conservation
- Rural Residential: one unit per acre
- Low Density Residential: Two units per acre
- Medium Density Residential: Four units per acre
- High Density Residential: Six units per acre
- Commercial
- Industrial
- Municipalities
- Public: Institutional, Educational
- Recreation
- Mixed Use Overlay-subject to restrictions
- Mixed Use Overlay-subject to Development Order
- N.L.L.



**Petitioner: JOHNSON DAVID & JENNIFER & HAGIN DEBORAH HAYES**

**Parcel Number(s): N15-067**

**Current County Zoning: RPUD Requested City Zoning: RSF-1**

**County FLU: RURAL RESIDENTIAL Requested City FLU: LOW DENSITY RESIDENTIAL**



# NEW BUSINESS

## *ITEM # 9*

*FIRST READING OF ORDINANCE  
2024-08, AN ORDINANCE OF THE CITY OF  
BUSHNELL, FLORIDA, PROVIDING FOR A  
SMALL-SCALE COMPREHENSIVE PLAN  
AMENDMENT DESIGNATING CERTAIN  
REAL PROPERTY ANNEXED INTO THE CITY  
AS LDR, LOW DENSITY RESIDENTIAL, ON  
THE FUTURE LAND USE MAP; AND  
PROVIDING AN EFFECTIVE DATE. PARCEL:  
N15-067 OWNERS: DAVID AND JENNIFER  
JOHNSON AND DEBORAH HAGIN*

**ORDINANCE NUMBER 2024-08**  
**Parcel Numbers: N15-067**

**AN ORDINANCE OF THE CITY OF BUSHNELL, FLORIDA, PROVIDING FOR A SMALL-SCALE COMPREHENSIVE PLAN AMENDMENT DESIGNATING CERTAIN REAL PROPERTY ANNEXED INTO THE CITY AS LDR, LOW DENSITY RESIDENTIAL, ON THE FUTURE LAND USE MAP; AND PROVIDING AN EFFECTIVE DATE**

**WHEREAS**, the City of Bushnell, Florida, has previously adopted a Comprehensive Plan which incorporated a Future Land Use Map showing the land use classification of all property located within the City limits; and

**WHEREAS**, subsequent to the adoption of the Comprehensive Plan and Future Land Use Map, the following described real property owned by David Johnson, and Jennifer Johnson, husband and wife, and Deborah Hayes Hagin, a single woman, was annexed into the City:

**SEE EXHIBIT "A" ATTACHED HERETO AND INCORPORATED HEREIN BY REFERENCE;**

and

**WHEREAS**, the City Council of the City of Bushnell has determined that said land, as described in Exhibit "A" should be designated as LDR, Low Density Residential, land use category on the Future Land Use Map; and

**WHEREAS**, this amendment to the Comprehensive Plan is pursuant to the provisions for small scale amendments set forth in Chapter 163, Florida Statutes; and

**WHEREAS**, the Comprehensive Plan's Future Land Use Map should be amended to reflect this change.

**NOW THEREFORE, BE IT ORDAINED AND ESTABLISHED BY THE CITY COUNCIL OF THE CITY OF BUSHNELL, FLORIDA, AS FOLLOWS:**

1. The Future Land Use Map of the Comprehensive Plan is hereby amended to designate the following described land as LDR, Low Density Residential, land use classification:

**SEE EXHIBIT "A" ATTACHED HERETO AND INCORPORATED HEREIN BY REFERENCE**

2. This Ordinance shall take effect upon its enactment by the City Council.

**THE PROPOSED** Ordinance was read at the regularly scheduled meeting of the Bushnell City Council held on February 5, 2024. Upon motion made by \_\_\_\_\_, and seconded by \_\_\_\_\_, it was moved that the ordinance be published in a newspaper of general circulation in the City of Bushnell, Sumter County, Florida, in accordance with the requirements of Florida Statutes, and that the ordinance again be presented to the City Council for a second reading and a public hearing at a regular or special meeting of the City Council, such meeting to be held not sooner than ten (10) days from the date of publication. Upon the matter being submitted to a vote, the results were as follows:

Mayor/Councilman Jessie Simmons Jr. \_\_\_\_\_

Vice-Mayor/Councilwoman Karen Davis \_\_\_\_\_

Councilwoman Margaret A. Thies \_\_\_\_\_

Councilman Dale Barnes \_\_\_\_\_

Councilman Dale Swain \_\_\_\_\_

**THE ORDINANCE** having been passed on the first reading, it was moved by \_\_\_\_\_ that the ordinance be passed and ordained on second reading pursuant to notice of public hearing published on \_\_\_\_\_, 2024, in the Sumter Sun Times. This Motion was seconded by \_\_\_\_\_ and upon being submitted to a vote, the results were as follows:

Mayor/Councilman Jessie Simmons Jr. \_\_\_\_\_

Vice-Mayor/Councilwoman Karen Davis \_\_\_\_\_

Councilwoman Margaret A. Thies \_\_\_\_\_

Councilman Dale Barnes \_\_\_\_\_

Councilman Dale Swain \_\_\_\_\_

Approved by me this \_\_\_ day of \_\_\_\_\_, 2024.

**ATTEST:**

**HONORABLE JESSIE SIMMONS JR.**

**Mayor – Councilman**

**Christina Dixon - City Clerk**

**EXHIBIT A:**

**ORDINANCE NUMBER 2024-08**

**Sumter County Property Appraiser Parcel Identification Number: N15-067**

**The Southeast  $\frac{1}{4}$  of the Northwest  $\frac{1}{4}$  of the Southeast  $\frac{1}{4}$ , Section 15, Township 21 South,  
Range 22 East, Sumter County, Florida.**



# **NEW BUSINESS**

## *ITEM # 10*

***FIRST READING OF ORDINANCE  
2024-09, AN ORDINANCE OF THE CITY OF  
BUSHNELL, FLORIDA, DESIGNATING  
CERTAIN REAL PROPERTY ANNEXED INTO  
THE CITY AS RSF-1, SINGLE-FAMILY LOW  
DENSITY RESIDENTIAL, AND PROVIDING  
AN EFFECTIVE DATE. PARCEL: N15-067  
OWNERS: DAVID AND JENNIFER JOHNSON  
AND DEBORAH HAGIN***

**ORDINANCE NUMBER 2024-09**  
**Parcel Numbers: N15-067**

**AN ORDINANCE OF THE CITY OF BUSHNELL, FLORIDA, DESIGNATING CERTAIN REAL PROPERTY ANNEXED INTO THE CITY AS RSF-1, SINGLE-FAMILY LOW DENSITY RESIDENTIAL, AND PROVIDING AN EFFECTIVE DATE**

**WHEREAS**, the City of Bushnell, Florida, has adopted a zoning ordinance assigning certain land use classification to all real property located within the City limits; and

**WHEREAS**, certain property, as described in Exhibit "A" attached hereto and incorporated herein, has been annexed into the City; and

**WHEREAS**, the City Council of the City of Bushnell, Florida, has determined that the most appropriate zoning classification for the property is RSF-1, Single-Family Low Density Residential.

**NOW THEREFORE, BE IT ORDAINED AND ESTABLISHED BY THE CITY COUNCIL OF THE CITY OF BUSHNELL, FLORIDA, AS FOLLOWS:**

1. The zoning classification of the land described in Exhibit "A" and located within the City limits of the City of Bushnell, Florida, is hereby designated as RSF-1, Single-Family Low Density Residential, zoning district.

2. This Ordinance shall take effect upon its enactment by the City Council.

**THE PROPOSED** Ordinance was read at the regularly scheduled meeting of the Bushnell City Council held on February 5, 2024. Upon motion made by \_\_\_\_\_, and seconded by \_\_\_\_\_, it was moved that the ordinance be published in a newspaper of general circulation in the City of Bushnell, Sumter County, Florida, in accordance with the requirements of Florida Statutes, and that the ordinance again be presented to the City Council for a second reading and a public hearing at a regular or special meeting of the City Council, such meeting to be held not sooner than ten (10) days from the date of publication. Upon the matter being submitted to a vote, the results were as follows:

Mayor/Councilman Jessie Simmons Jr. \_\_\_\_\_

Vice-Mayor/Councilwoman Karen Davis \_\_\_\_\_

Councilwoman Margaret A. Thies \_\_\_\_\_

Councilman Dale Barnes \_\_\_\_\_

Councilman Dale Swain \_\_\_\_\_

**THE ORDINANCE** having been passed on the first reading, it was moved by \_\_\_\_\_ that the ordinance be passed and ordained on second reading pursuant to notice of public hearing published on \_\_\_\_\_, 2024, in the Sumter Sun Times. This Motion was seconded by \_\_\_\_\_, and upon being submitted to a vote, the results were as follows:

Mayor/Councilman Jessie Simmons Jr. \_\_\_\_\_

Vice-Mayor/Councilwoman Karen Davis \_\_\_\_\_

Councilwoman Margaret A. Thies \_\_\_\_\_

Councilman Dale Barnes \_\_\_\_\_

Councilman Dale Swain \_\_\_\_\_

Approved by me this \_\_\_\_ day of \_\_\_\_\_, 2024.

**ATTEST:**

\_\_\_\_\_  
**HONORABLE JESSIE SIMMONS JR.**  
**Mayor – Councilman**

\_\_\_\_\_  
**Christina Dixon - City Clerk**

**EXHIBIT A:**

**ORDINANCE NUMBER 2024-09**

**Sumter County Property Appraiser Parcel Identification Number: N15-067**

**The Southeast  $\frac{1}{4}$  of the Northwest  $\frac{1}{4}$  of the Southeast  $\frac{1}{4}$ , Section 15, Township 21 South,  
Range 22 East, Sumter County, Florida.**



# NEW BUSINESS

## *ITEM # 11*

*FIRST READING OF ORDINANCE  
2024-10, AN ORDINANCE OF THE CITY OF  
BUSHNELL, FLORIDA, ANNEXING CERTAIN  
REAL PROPERTY INTO THE CORPORATE  
LIMITS OF THE CITY BY VOLUNTARY  
ANNEXATION, REDEFINING THE  
BOUNDARIES OF THE CITY TO INCLUDE  
SUCH LANDS, AND PROVIDING AN  
EFFECTIVE DATE. PARCELS: N15A072,  
N15A073, AND N15A074 OWNERS: JESSICA  
MITCHELL AND JOHN MITCHELL JR.*

**ORDINANCE NUMBER 2024-10**  
**Parcel Numbers: N15A072, N15A073, and N15A074**

**AN ORDINANCE OF THE CITY OF BUSHNELL, FLORIDA, ANNEXING CERTAIN REAL PROPERTY INTO THE CORPORATE LIMITS OF THE CITY BY VOLUNTARY ANNEXATION, REDEFINING THE BOUNDARIES OF THE CITY TO INCLUDE SUCH LANDS, AND PROVIDING AN EFFECTIVE DATE**

**WHEREAS**, Chapter 171, Florida Statutes, provides procedures whereby a municipality may annex real property reasonably compact and contiguous to the boundaries of the municipality upon petition of the owners of the real property; and

**WHEREAS**, John Mitchell, Jr., and Jessica Mitchell, husband and wife, are the owners (hereinafter “Owner”) of certain real property described below, that is situated outside of the municipal limits of the City of Bushnell, Sumter County, Florida, and the Owner has petitioned that the described property be annexed to and become a part of the City of Bushnell. Said property being more particularly described as follows:

**SEE LEGAL DESCRIPTION AND MAP ATTACHED HERETO AS EXHIBIT “A”  
AND INCORPORATED HEREIN BY REFERENCE;**

and

**WHEREAS**, the City Council of the City of Bushnell, Florida, has determined that the subject property is the proper subject of annexation; and

**WHEREAS**, the Owner has formally petitioned the City Council for such voluntary annexation and that said petition bears the signature of the Owner or Owner’s representative; and

**WHEREAS**, it has been determined by the City Council that it is in the best interest of the City of Bushnell, Florida, to have such property incorporated into the City limits; that the property is reasonably compact and contiguous to the boundaries of the City; that the requested annexation will not result in the creation of enclaves within the corporate boundaries of the City of Bushnell; and that the future use of the property to be annexed is for urban purposes.

**NOW THEREFORE BE IT ORDAINED BY THE CITY COUNCIL OF THE CITY OF BUSHNELL, FLORIDA, AS FOLLOWS:**

1. The following described property:

**SEE EXHIBIT “A” ATTACHED HERETO AND INCORPORATED  
HEREIN BY REFERENCE**

is hereby annexed to and is made part of the territorial boundaries of the City of Bushnell, Florida, a municipal corporation.

2. That the corporate limits and the territorial boundaries of the City of Bushnell, Sumter County, Florida, shall embrace, include, and contain the following real property lying in Sumter County, Florida, to-wit:

**SEE EXHIBIT “A” ATTACHED HERETO AND INCORPORATED  
HEREIN BY REFERENCE**

3. This ordinance shall take effect upon its enactment by the City Council.

**THE PROPOSED** Ordinance was read at the regularly scheduled meeting of the Bushnell City Council held on February 5, 2024. Upon motion made by \_\_\_\_\_, and seconded by \_\_\_\_\_, it was moved that the ordinance be published in a newspaper of general circulation in the City of Bushnell, Sumter County, Florida, in accordance with the requirements of Florida Statutes, and that the ordinance again be presented to the City Council for a second reading and a public hearing at a regular or special meeting of the City Council, such meeting to be held not sooner than ten (10) days from the date of publication. Upon the matter being submitted to a vote, the results were as follows:

Mayor/Councilman Jessie Simmons Jr. \_\_\_\_\_

Vice-Mayor/Councilwoman Karen Davis \_\_\_\_\_

Councilwoman Margaret A. Thies \_\_\_\_\_

Councilman Dale Barnes \_\_\_\_\_

Councilman Dale Swain \_\_\_\_\_

**THIS ORDINANCE** having been passed on the first reading, it was moved by \_\_\_\_\_ that the ordinance be passed and ordained on second reading pursuant to notice of public hearing,

published on the \_\_\_\_ day of \_\_\_\_\_, 2024, in the Sumter County Times. This Motion was seconded by \_\_\_\_\_ and upon being submitted to a vote, the results were as follows:

Mayor/Councilman Jessie Simmons Jr. \_\_\_\_\_

Vice-Mayor/Councilwoman Karen Davis \_\_\_\_\_

Councilwoman Margaret A. Thies \_\_\_\_\_

Councilman Dale Barnes \_\_\_\_\_

Councilman Dale Swain \_\_\_\_\_

That upon being finally passed and becoming an ordinance of the City of Bushnell, Florida, the ordinance so adopted, or a certified copy thereof, shall be filed with the Clerk of the Circuit Court in Sumter County, Florida, the Chief Administrative Office of Sumter County, and with the Department of State, State of Florida.

Approved by me this \_\_\_\_ day of \_\_\_\_\_, 2024.

**ATTEST:**

\_\_\_\_\_  
**HONORABLE JESSIE SIMMONS JR.**  
**Mayor – Councilman**

\_\_\_\_\_  
**Christina Dixon - City Clerk**

**EXHIBIT “A”**

**ORDINANCE NUMBER 2024-10**

**Sumter County Property Appraiser Parcel Identification Number: N15A072, N15A073, and N15A074**

**Parcel N15A072:**

**Lot 12, Block C, Carver’s Subdivision, according to the plat thereof, as recorded in Plat Book 2, Page(s) 47 ½, of the Public Records of Sumter County, Florida.**

**Parcel N15A073:**

**Lot 13, Block C, Carver’s Subdivision, according to the plat thereof, as recorded in Plat Book 2, Page(s) 47 ½, of the Public Records of Sumter County, Florida.**

**N15A074:**

**Lots 14, and 15, Block C, Carver’s Subdivision, according to the plat thereof, as recorded in Plat Book 2, Page(s) 47 ½, of the Public Records of Sumter County, Florida.**

**PETITION FOR VOLUNTARY ANNEXATION**

TO: THE BUSHNELL CITY COUNCIL  
City of Bushnell  
State of Florida

Come now the Owner or Legal Representative whose name(s) appear below:

Legal Owner  
Name(s): Jessica Mitchell and John Mitchell Jr.

Mail Address: 1537 E C 48  
City, State, Zip: Bushnell Florida 33513  
Phone No. ( )                      [ ] Home [ ] Cell [ ] Business

being all of the owner(s) of the following described property:

**PARCEL NUMBER:** N15A072, N15A073 & N15A074 **SEC.** 15 **TWP.** 21 **RGE.** 22

Disclaimer: The City of Bushnell is not responsible for the accuracy of the parcel number or its associated legal description of the real property that is subject of this annexation application. If you are uncertain as to the legal description of the property, you should retain the services of a licensed surveyor to prepare the legal description of the property that is to be annexed into the City of Bushnell.

- **CURRENT COUNTY ZONING** Residential **CURRENT COUNTY LANDUSE** Residential
- **REQUESTED CITY ZONING** RMF-15 **REQUESTED CITY LANDUSE** RMF-15

Do hereby petition the City council for the City of Bushnell, Florida, to annex the described property into the City of Bushnell, and to re-define the City limits of the City of Bushnell in such manner as to include such property.

Petitioner(s) hereby state:

I understand that all rules, ordinances, land development regulations and taxation of the City will apply upon annexation to the City of Bushnell. I have been provided a summary of above-mentioned information.

This petition has been executed on December 18, 2023.

OWNER(S) OR LEGAL REPRESENTATIVE:

Mindy Rudd Lycans  
SIGNATURE

Mindy Rudd Lycans  
Printed Name

WITNESS

Title (If Applicable)

SIGNATURE

Printed Name

WITNESS

Title (If Applicable)

SWORN TO ME AND SUBSCRIBED BEFORE ME THIS 18 DAY OF December, 20 23.

PERSONALLY KNOWN TO ME [ ☒ ] OR IDENTIFICATION PROVIDED: DL NO.                     

Kristen Held  
SIGNATURE OF NOTARY



COPY OF DRIVER LICENSE ATTACHED ☒ COPY OF WARRANTY DEED ATTACHED ☒  
LAND USE VERIFIED ☒ ZONING VERIFIED ☒ CONFIRMED BY APPLICANT ☒  
APPLICATION RECEIVED BY THE CITY OF BUSHNELL, FLORIDA, ON December 20, 2023.

DS  
JM DS  
JM

**RMF-15 "Multiple Family High Density Residential"** This district is established to implement comprehensive plan policies for managing high density residential development at a density not to exceed fifteen (15) units per acre. The RMF-15 district is established for residential high density development in the most urbanized areas that have adequate facilities in place to support the development, and where the majority of housing is within walking distance, defined as a ¼ mile radius of the City center.

1) Permitted uses.

- A) Single-family conventional detached dwelling units.
- B) Single-family attached conventional dwelling units.
- C) Two-family (duplex) dwellings.
- D) Multiple family dwellings.
- E) Guest/servant quarters not to exceed thirty (30) percent of living area of the principal dwelling unit pursuant to Miscellaneous Regulations chapter of this Code.
- F) Customary accessory structures and uses incidental to the principal structure. Accessory structures shall be limited in size to a maximum of thirty-five (35) percent of the square footage of the principal structure.
- G) Licensed community residential homes with one to six (1—6) residents provided that a minimum of one thousand feet (1,000') separation is maintained from any other community residential home. F.S.419.001 (1)(a) F.S. 419.001(2)
- H) Home occupations pursuant to Section 65.28 of this Code.
- I) Neighborhood recreational facilities.
- J) Adult congregate living facilities.
- K) Licensed community residential homes with more than six (6) residents provided that a minimum of one thousand feet (1,000') separation is maintained from any other community residential home.
- L) Public use recreation facilities, including marinas.
- M) Bed and breakfast inns.
- N) Day care center.
- O) Public and private schools.
- P) Community centers.
- Q) Churches-parsonage.
- R) Clubs, lodges and fraternal organizations.
- S) Tents.

2) Uses expressly prohibited.

- A) Manufactured homes.
- B) Commercial land uses.
- C) Industrial land uses.
- D) Any use prohibited by city, state or federal law.

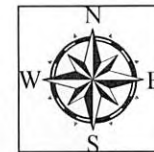
3) Design standards.

- A) Minimum lot area shall be two thousand nine hundred four (2,904) square feet. Subdivisions may be designed to allow clustering of residential dwelling units; however, overall density may not exceed fifteen (15) dwelling units per acre.
- B) Minimum lot width at the building setback line shall be sixty (60) feet. Minimum lot widths may be waived if clustering of units is provided.
- C) Maximum building height shall not exceed forty (40) feet.
- D) Minimum setback requirements:
  - 1. Front yard setback:
    - a. Local roadway: Twenty-five (25) feet.
    - b. Collector roadway: Thirty (30) feet.
    - c. Arterial roadway: Thirty five (35) feet.
  - 2. Side yard setback when adjoining:
    - a. Another lot: Ten (10) feet.
    - b. Local roadway: Twenty-five (25) feet.
    - c. Collector roadway: Thirty (30) feet.
    - d. Arterial roadway: Thirty five (35) feet.

3. Rear yard setback: Ten (10) feet
  4. Where a front yard of lesser depth than required exists in front of dwellings on more than sixty (60) percent of lots of record on one (1) side of the street in any one (1) block in an RSF-15 district, the depth of the front yard for any building hereafter erected or replaced on any lot in such block need not be greater than the average depth of front yards of existing buildings.
  - E) Minimum accessory uses and structures setback requirements. All accessory use buildings and uses shall be located only in the rear yard except that parking may be located in a side and front yard.
    1. Rear yard setback: Ten (10) feet
  - F) The maximum impervious surface ratio (which includes building coverage) shall not exceed thirty-five (35) percent.
  - G) Minimum floor area shall not be less than six hundred (600) square feet which does not include porches, garages, utility rooms, etc.
- 4) New development areas. New development areas shall be developed with neighborhoods that create a sense of place and incorporate the following features:
- A) Supported by mixed use developments which incorporate schools, parks and open spaces and civic spaces.
  - B) Developed with an orderly transportation network that includes new collector roads and a recreational trail system.
  - C) Provision for facilities to support the development of a public transit system.
  - D) The enhanced conservation of lakes and wetlands through conservation designations, recreation areas and trails.
  - E) The identification and reservation of land, or provision of appropriate mitigation for the following public facilities and services, if it is determined that the proposed new development has an impact on the public facilities and services:
    1. Right-of-way for limited access, collector and local roads, bikeways and recreational trails.
    2. Water and wastewater treatment facility sites.
    3. Community and neighborhood parks.
    4. School sites.
    5. Police, EMS and fire station sites.
    6. Other facilities used to deliver public service.



# City of Bushnell Petition for Annexation Petition for Future Land Use and Zoning Map Amendment



**Petitioner: JESSICA MITCHELL & JOHN MITCHELL JR**  
**Parcel Number(s): N15A072, N15A073, N15A074**  
**Current County Zoning: R4C Requested City Zoning: RMF-15**  
**County FLU: URBAN RESIDENTIAL Requested City FLU: MFHDR**



## **NEW BUSINESS**

### ***ITEM # 12***

***FIRST READING OF ORDINANCE  
2024-11, AN ORDINANCE OF THE CITY OF  
BUSHNELL, FLORIDA, PROVIDING FOR A  
SMALL-SCALE COMPREHENSIVE PLAN  
AMENDMENT DESIGNATING CERTAIN  
REAL PROPERTY ANNEXED INTO THE CITY  
AS MFHD, MULTI-FAMILY HIGH DENSITY,  
ON THE FUTURE LAND USE MAP; AND  
PROVIDING AN EFFECTIVE DATE. PARCELS:  
N15A072, N15A073, AND N15A074 OWNERS:  
JESSICA MITCHELL AND JOHN  
MITCHELL JR.***

**ORDINANCE NUMBER 2024-11**  
**Parcel Numbers: N15A072, N15A073, and N15A074**

**AN ORDINANCE OF THE CITY OF BUSHNELL, FLORIDA, PROVIDING FOR A SMALL-SCALE COMPREHENSIVE PLAN AMENDMENT DESIGNATING CERTAIN REAL PROPERTY ANNEXED INTO THE CITY AS MFHD, MULTI-FAMILY HIGH DENSITY, ON THE FUTURE LAND USE MAP; AND PROVIDING AN EFFECTIVE DATE**

**WHEREAS**, the City of Bushnell, Florida, has previously adopted a Comprehensive Plan which incorporated a Future Land Use Map showing the land use classification of all property located within the City limits; and

**WHEREAS**, subsequent to the adoption of the Comprehensive Plan and Future Land Use Map, the following described real property owned by John Mitchell, Jr., and Jessica Mitchell, husband and wife, was annexed into the City:

**SEE EXHIBIT "A" ATTACHED HERETO AND INCORPORATED HEREIN BY REFERENCE;**

and

**WHEREAS**, the City Council of the City of Bushnell has determined that said land, as described in Exhibit "A" should be designated as MFHD, Multi-Family High Density, land use category on the Future Land Use Map; and

**WHEREAS**, this amendment to the Comprehensive Plan is pursuant to the provisions for small scale amendments set forth in Chapter 163, Florida Statutes; and

**WHEREAS**, the Comprehensive Plan's Future Land Use Map should be amended to reflect this change.

**NOW THEREFORE, BE IT ORDAINED AND ESTABLISHED BY THE CITY COUNCIL OF THE CITY OF BUSHNELL, FLORIDA, AS FOLLOWS:**

1. The Future Land Use Map of the Comprehensive Plan is hereby amended to designate the following described land as MFHD, Multi-Family High Density, land use classification:

**SEE EXHIBIT "A" ATTACHED HERETO AND INCORPORATED HEREIN BY**

## REFERENCE

2. This Ordinance shall take effect upon its enactment by the City Council.

**THE PROPOSED** Ordinance was read at the regularly scheduled meeting of the Bushnell City Council held on February 5, 2024. Upon motion made by \_\_\_\_\_, and seconded by \_\_\_\_\_, it was moved that the ordinance be published in a newspaper of general circulation in the City of Bushnell, Sumter County, Florida, in accordance with the requirements of Florida Statutes, and that the ordinance again be presented to the City Council for a second reading and a public hearing at a regular or special meeting of the City Council, such meeting to be held not sooner than ten (10) days from the date of publication. Upon the matter being submitted to a vote, the results were as follows:

Mayor/Councilman Jessie Simmons Jr. \_\_\_\_\_

Vice-Mayor/Councilwoman Karen Davis \_\_\_\_\_

Councilwoman Margaret A. Thies \_\_\_\_\_

Councilman Dale Barnes \_\_\_\_\_

Councilman Dale Swain \_\_\_\_\_

**THE ORDINANCE** having been passed on the first reading, it was moved by \_\_\_\_\_ that the ordinance be passed and ordained on second reading pursuant to notice of public hearing published on \_\_\_\_\_, 2024, in the Sumter Sun Times. This Motion was seconded by \_\_\_\_\_ and upon being submitted to a vote, the results were as follows:

Mayor/Councilman Jessie Simmons Jr. \_\_\_\_\_

Vice-Mayor/Councilwoman Karen Davis \_\_\_\_\_

Councilwoman Margaret A. Thies \_\_\_\_\_

Councilman Dale Barnes \_\_\_\_\_

Councilman Dale Swain \_\_\_\_\_

Approved by me this \_\_\_ day of \_\_\_\_\_, 2024.

**ATTEST:**

\_\_\_\_\_  
**HONORABLE JESSIE SIMMONS JR.**  
**Mayor – Councilman**

\_\_\_\_\_  
**Christina Dixon - City Clerk**

**EXHIBIT A:**  
**ORDINANCE NUMBER 2024-11**

**Sumter County Property Appraiser Parcel Identification Numbers: N15A072, N15A073, and N15A074**

**Parcel N15A07:**

**Lot 12, Block C, Carver's Subdivision, according to the plat thereof, as recorded in Plat Book 2, Page(s) 47 ½, of the Public Records of Sumter County, Florida.**

**Parcel N15A073:**

**Lot 13, Block C, Carver's Subdivision, according to the plat thereof, as recorded in Plat Book 2, Page(s) 47 ½, of the Public Records of Sumter County, Florida.**

**N15A074:**

**Lots 14, and 15, Block C, Carver's Subdivision, according to the plat thereof, as recorded in Plat Book 2, Page(s) 47 ½, of the Public Records of Sumter County, Florida.**



## NEW BUSINESS

### *ITEM # 13*

*FIRST READING OF ORDINANCE  
2024-12, AN ORDINANCE OF THE CITY OF  
BUSHNELL, FLORIDA, DESIGNATING  
CERTAIN REAL PROPERTY ANNEXED INTO  
THE CITY AS RMF-15, MULTIPLE FAMILY  
HIGH DENSITY RESIDENTIAL, AND  
PROVIDING AN EFFECTIVE DATE. PARCELS:  
N15A072, N15A073, AND N15A074 OWNERS:  
JESSICA MITCHELL AND JOHN  
MITCHELL JR.*

**ORDINANCE NUMBER 2024-12**  
**Parcel Numbers: N15A072, N15A073, and N15A074**

**AN ORDINANCE OF THE CITY OF BUSHNELL, FLORIDA, DESIGNATING CERTAIN REAL PROPERTY ANNEXED INTO THE CITY AS RMF-15, MULTIPLE FAMILY HIGH DENSITY RESIDENTIAL, AND PROVIDING AN EFFECTIVE DATE**

**WHEREAS**, the City of Bushnell, Florida, has adopted a zoning ordinance assigning certain land use classification to all real property located within the City limits; and

**WHEREAS**, certain property, as described in Exhibit "A" attached hereto and incorporated herein, has been annexed into the City; and

**WHEREAS**, the City Council of the City of Bushnell, Florida, has determined that the most appropriate zoning classification for the property is RMF-15, Multiple Family High Density Residential.

**NOW THEREFORE, BE IT ORDAINED AND ESTABLISHED BY THE CITY COUNCIL OF THE CITY OF BUSHNELL, FLORIDA, AS FOLLOWS:**

1. The zoning classification of the land described in Exhibit "A" and located within the City limits of the City of Bushnell, Florida, is hereby designated as RMF-15, Multiple Family High Density Residential, zoning district.

2. This Ordinance shall take effect upon its enactment by the City Council.

**THE PROPOSED** Ordinance was read at the regularly scheduled meeting of the Bushnell City Council held on February 5, 2024. Upon motion made by \_\_\_\_\_, and seconded by \_\_\_\_\_, it was moved that the ordinance be published in a newspaper of general circulation in the City of Bushnell, Sumter County, Florida, in accordance with the requirements of Florida Statutes, and that the ordinance again be presented to the City Council for a second reading and a public hearing at a regular or special meeting of the City Council, such meeting to be held not sooner than ten (10) days from the date of publication. Upon the matter being submitted to a vote, the results were as follows:

Mayor/Councilman Jessie Simmons Jr. \_\_\_\_\_

Vice-Mayor/Councilwoman Karen Davis \_\_\_\_\_

Councilwoman Margaret A. Thies \_\_\_\_\_

Councilman Dale Barnes

\_\_\_\_\_

Councilman Dale Swain

\_\_\_\_\_

**THE ORDINANCE** having been passed on the first reading, it was moved by \_\_\_\_\_ that the ordinance be passed and ordained on second reading pursuant to notice of public hearing published on \_\_\_\_\_, 2024, in the Sumter Sun Times. This Motion was seconded by \_\_\_\_\_, and upon being submitted to a vote, the results were as follows:

Mayor/Councilman Jessie Simmons Jr.

\_\_\_\_\_

Vice-Mayor/Councilwoman Karen Davis

\_\_\_\_\_

Councilwoman Margaret A. Thies

\_\_\_\_\_

Councilman Dale Barnes

\_\_\_\_\_

Councilman Dale Swain

\_\_\_\_\_

Approved by me this \_\_\_\_ day of \_\_\_\_\_, 2024.

**ATTEST:**

\_\_\_\_\_  
**HONORABLE JESSIE SIMMONS JR.**  
**Mayor – Councilman**

\_\_\_\_\_  
**Christina Dixon - City Clerk**

**EXHIBIT A:**

**ORDINANCE NUMBER 2024-12**

**Sumter County Property Appraiser Parcel Identification Numbers: N15A072, N15A073, and N15A074**

**Parcel N15A07:**

**Lot 12, Block C, Carver's Subdivision, according to the plat thereof, as recorded in Plat Book 2, Page(s) 47 ½, of the Public Records of Sumter County, Florida.**

**Parcel N15A073:**

**Lot 13, Block C, Carver's Subdivision, according to the plat thereof, as recorded in Plat Book 2, Page(s) 47 ½, of the Public Records of Sumter County, Florida.**

**N15A074:**

**Lots 14, and 15, Block C, Carver's Subdivision, according to the plat thereof, as recorded in Plat Book 2, Page(s) 47 ½, of the Public Records of Sumter County, Florida.**



# **NEW BUSINESS**

## ***ITEM # 14***

***REQUEST FOR APPROVAL OF  
PROCLAMATION, A PROCLAMATION OF  
THE CITY OF BUSHNELL, FLORIDA  
RECOGNIZING THE IMPORTANCE OF THE  
2024 CONVOCATION OF SEMINOLE WAR  
HISTORIANS.***



## **A PROCLAMATION OF THE CITY OF BUSHNELL, FLORIDA RECOGNIZING THE IMPORTANCE OF THE 2024 CONVOCATION OF SEMINOLE WAR HISTORIANS**

**WHEREAS**, the Seminole People consider their struggles with the Government of the United States to be a continual conflict in Florida from 1817 to 1858; and

**WHEREAS**, the portion of the conflict occurring between 1835 and 1842, a period which historians characterize as the Second Seminole War, was the longest and costliest war in which the United States was involved for the first 195 years of its existence; and

**WHEREAS**, that war began on December 28, 1835, on land that later would become Dade Battlefield Historic State Park in Bushnell, Florida; and

**WHEREAS**, the 2024 Convocation of Seminole War Historians allows the City of Bushnell to acknowledge and reflect on the battle that occurred here and the impact it had on the history of Bushnell, Sumter County, Florida, and the United States of America, and the continued influence it has on our present; and

**WHEREAS**, the Dade Battlefield Society, the nonprofit Citizen Support Organization of Dade Battlefield Historic State Park, planned a multi-day event in and around Bushnell that will attract domestic and international attendees to study and discuss topics relevant to the Seminole struggle and early Florida history, and

**NOW THEREFORE**, I, Jessie Simmons, Jr., Mayor of the City of Bushnell, Sumter County, Florida, to hereby proclaim the period of April 26 through 28, 2024, as

### **THE CONVOCATION OF SEMINOLE WAR HISTORIANS WEEKEND**

**IN WITNESS WHEREOF**, I have hereunto set my hand and caused the Seal of the City of Bushnell, Florida, to be affixed this 5<sup>th</sup> day of February in the year Two Thousand Twenty-Four.

---

Jessie Simmons, Jr., Mayor



## **NEW BUSINESS**

### ***ITEM # 15***

***RECOMMENDATION TO APPOINT WYNDOL  
MUSE TO FILL THE BACE (BOARD OF  
ADJUSTMENT AND CODE ENFORCEMENT)  
VACANCY CHAIR THREE (VICE-MAYOR  
KAREN DAVIS'S APPOINTEE).***



# **NEW BUSINESS**

*ITEM # 16*

*APPROVAL TO SURPLUS CITY MATERIALS  
AND EQUIPMENT.*

## **2024 Administration Surplus**

**Item: File/Desk Organizer**

Quantity: 1

Description: One file/desk organizer with 12 cubbies. Outside is made of wood. Interior shelves are cardboard.

**Item: Folding Machine**

Quantity: 1

Description: One folding machine.

Working Condition: Operable

**Item: Copy Machine**

Quantity: 1

Description: One CopyCentre C20 Copy Machine.

Working Condition: Unknown

**Item: Easter Bunny Costume**

Quantity: 1

Description: One Easter Bunny Costume.

**Item: Printer**

Quantity: 1

Description: One Xerox Phaser 6500 printer.

Working Condition: Unknown

**Item: Desk Hole Puncher**

Quantity: 1

Description: One Swingline desk hole puncher.

Working Condition: Operable

**Item: Electric Desktop Stapler**

Quantity: 1

Description: One Stanley-Bostich electric desktop stapler.

Working Condition: Operable

**Item: Desk**

Quantity: 1

Description: One metal desk (broken).

**Item: Police Department Motorcycle Cubby/Lights**

Quantity: 1

Description: One police motorcycle cubby with lights.

Working Condition: Unknown

**Item: Supply Organizer/Storage**

Quantity: 1

Description: One supply organizer/storage.

**Item: Shredder**

Quantity: 1

Description: One Aurora AS662C shredder.

Working Condition: Operable

**Item: HP Xerox Printer**

Quantity: 1

Description: One HP Xerox Designjet T610 Sonic Blu plotter/printer.

Working Condition: Operable with issues.

**Item: Signature2000 Video Camera**

Quantity: 1

Description: One Signature2000 VHS video camera from Police Department.

Working Condition: Unknown

**Item: Receipt Printer Tape**

Quantity: 50 rolls

Description: Fifty rolls of receipt printer tape.

**Item: Xerox 3030 Printer**

Quantity: 1

Description: One Xerox 3030 map plotter/printer.

Working Condition: Operable

**Item: Motorola Radio M1225**

Quantity: 1

Description: One Motorola Radio M1225 from police department.

Working Condition: Unknown

**Item: Door Handles**

Quantity: 2

Description: Two, unused door handles (keys not included).

**Item: Desk Hardware**

Quantity: Multiple

Description: Various desk hardware/pulls.

**Item: HP Officejet 6962 with Printer Cartridges**

Quantity: 1 Printer, 3 Cartridges

Description: One HP Officejet 6962 (print, fax, scan, copy) with three cartridges.

Working Condition: Operable

**Item: Desk Organizer**

Quantity: 1

Description: One desk organizer with 7 cubbies.

**Item: Tables**

Quantity: 3

Description: Three 6 ft tables.

**Item: File/Desk Organizer**

Quantity: 1

Description: One file/desk organizer.

**Item: HP Deskjet 3052A**

Quantity: 1

Description: One HP Deskjet 3052A (print, scan, copy).

Working Condition: Unknown

**Item: Clock**

Quantity: 1

Description: One Acu-Rite wall clock.

**Item: Typewriter**

Quantity: 1

Description: One Brother ML300 typewriter.

Working Condition: Operable

**Item: Brother MFC-7420**

Quantity: 1

Description: One Brother MFC-7420 (fax, scan, copy).

Working Condition: Operable

**Item: HP Officejet 4622**

Quantity: 1

Description: One HP Officejet 4622 (print, fax, scan, copy).

Working Condition: Unknown

**Item: HP Scanjet 3970**

Quantity: 1

Description: One HP Scanjet 3970.

Working Condition: Unknown

**Item: Adding Machine**

Quantity: 1

Description: One Canon MP250 adding machine.

Working Condition: Operable

**Item: Brother IntelliFAX 1270e**

Quantity: 1

Description: One Brother IntelliFAX 1270e.

Working Condition: Unknown

**Item: Labtec Speaker**

Quantity: 1

Description: One Labtec speaker.

Working Condition: Unknown

**Item: Set of 4 Chairs**

Quantity: 4

Description: Four dark blue/chambray chairs.

**Item: Various Chairs**

Quantity: 4

Description: Three rolling chairs and two burgundy office chairs.

**Item: Desk Organizer**

Quantity: 1

Description: One desk organizer.

**Item: 6 ft Christmas Tree**

Quantity: 1

Description: One 6 ft Christmas Tree with stand and decorations.

**Item: 9 ft Christmas Tree**

Quantity: 1

Description: One 9 ft Christmas Tree with stand and tree bag.

**Item: Police Motorcycle Siren**

Quantity: 1

Description: One motorcycle siren from police department.

Working Condition: Unknown

## 2024 Electric Surplus

1. Assortment of 5 dial single phase meters - used
2. Flood lights 2—250 Watt
3. Dynatel 2273 Locate machine
4. Wand and a-frame
5. Fisher locate machine
6. Assortments of climber gear with bag
7. Unitest Wire Sorter
8. Milwaukee battery chargers with bag
9. Bucket tool bags
10. Hydraulic drill
11. Stihl blower
12. Husky weed eater
13. Assortment of street lights

## 2024 Public Works Surplus List

2008 Dodge Ram 1500

2008 Ford Crown Victoria

1990 Ford Bucket Truck

1997 Ford F-Series Derrick Digger

2-2014 Gravely 460 Pro-Turn Mower

2012 Gravely 460 Pro-Turn Mower

2- Husqvarna Push Mower

Honda Pressure Washer

Husqvarna Blower

STIL Street Saw

2- STIL Chain Saw

STIL Pole Saw

Vanguard Water Pump

Monarch Water Pump

John Deere 1200 A

## 2024 Water/Wastewater Surplus

1. 35- E-1 Pumps (non-working condition)
2. 1 box miscellaneous PVC pieces



# INFORMATION

## *ITEM # 1*

***COUNCILWOMAN MARGE THIES – CITY  
OF BUSHNELL RECREATION ADVISORY  
COMMITTEE UPDATE.***



# CORRESPONDENCE

*ITEM # 1*

*THANK-YOU LETTER- FIRST BAPTIST  
CHURCH OF BUSHNELL*



# FIRST BAPTIST BUSHNELL

"We are Kingdom People impacting His Kingdom by loving God and others."

December 27, 2021

City of Bushnell – Town Council  
117 E. Joe P. Strickland Jr. Ave  
Bushnell, FL 33513

Honorable Town Council,

We at First Baptist Church of Bushnell wish to extend our heartfelt gratitude to you for allowing us to have our Drive Thru Living Nativity the weekend of December 16 & 17, 2023. We could not do this each year without the cooperation and assistance of the City of Bushnell and its employees.

We wish to thank Isaac with the Electric Department, and his crew, for turning off the area lights around the church, and for helping put up and take down the arch at Bethlehem.

We also wish to thank Mike Eastburn and his employees for bringing cones for us to close off streets.

Again, we thank you from the bottom of our hearts for your cooperation and assistance, and may God bless each one of you in the coming year.

Craig Allen  
Living Nativity Coordinator  
First Baptist Church of Bushnell



# **CITY CLERK REPORT & REQUEST**

**CHRISTINA DIXON**



**CITY MANAGER  
PUBLIC WORKS DIRECTOR  
REPORT & REQUEST**

**MIKE EASTBURN**

***ITEM # 1***

***CHARITABLE DONATION POLICY  
DISCUSSION***



# **CITY ATTORNEY REPORT & REQUEST**

**FELIX ADAMS**



# **STAFF REPORT AND REQUEST**



# **CUSTOMER SERVICE AND INFORMATION SYSTEMS DIRECTOR**

**CHRISTINA SIMMONS**

*ITEM # 1*

*CHILI COOKOFF AND CLASSIC CAR SHOW  
TO BE HELD ON SATURDAY, FEBRUARY 10,  
2024 FROM 12:30 P.M. TO 4:00 P.M.*

City of Bushnell Special  
Events presents:

*Chili*

COOK OFF

3 - \$200 1ST PLACE PRIZES

1 - \$200 "BEST CHILI THEMED  
DECORATED" BOOTH PRIZE

\$5 ARMBANDS TO TASTE ALL CHILI

AND

*Classic*

CAR SHOW



ENTERTAINMENT  
BY



*Nolan  
Hamm*

FEBRUARY 10, 2024  
12:30 P.M. - 4:00 P.M.

BUSHNELL PLAZA PARK (DOWNTOWN BUSHNELL)  
117 E. JOE P. STRICKLAND, JR. AVENUE  
BUSHNELL, FL

QUESTIONS: CONTACT KELLI 352-303-0382 (PHONE OR TEXT)  
KELLIBARNES@CFL.RR.COM



# **CUSTOMER SERVICE AND INFORMATION SYSTEMS DIRECTOR**

**CHRISTINA SIMMONS**

*ITEM # 2*

***CUSTOMER SERVICE APPRECIATION  
EVENT TO BE HELD ON WEDNESDAY,  
FEBRUARY 21, 2024 FROM 11:00 A.M. TO  
2:00 P.M.***



2024  
*Customer*  
DAY  
*Appreciation*

FREE FOOD

FELLOWSHIP

DOOR PRIZES

FEBRUARY 21, 2024  
11:00 A.M. - 2:00 P.M.  
BUSHNELL PLAZA PARK  
117 E. JOE P. STRICKLAND JR. AVE.



# **FINANCE DIRECTOR**

**SHELLEY RAGAN**



# **HUMAN RESOURCES DIRECTOR**

**RICARDO LAFONT**

A decorative graphic consisting of a dark gray semi-circle and a lighter gray semi-circle, both positioned on the left side of the page.

# **ELECTRIC UTILITY DIRECTOR**

**RONALD STRICKLAND**




# **DIRECTOR OF ZONING & CODE COMPLIANCE**

**KRISTIN GREEN**


*ITEM # 1*

*NEXT BACE MEETING TO BE HELD ON  
TUESDAY, FEBRUARY 13, 2024 AT  
5:30 P.M.*



**SUMTER COUNTY  
SHERIFF'S DEPT.**

**LT. MICHAEL CASSIDY**



# **CITY COUNCIL COMMENTS & INFORMATION**



# **DEPARTMENT REPORTS**

**CITY OF BUSHNELL MONTHLY REPORT**  
**ADMINISTRATION AND CUSTOMER RELATED SERVICES**  
**FOR PERIOD DECEMBER TO JANUARY FOR FEBRUARY COUNCIL REPORT**

<b>WATER</b>				
<b>MONTHLY</b>	<b>RES.</b>	<b>3,283,000 GALS.</b>	<b>994 # OF CUSTOMERS</b>	
<b>COMM.</b>		<b>11,280,000 GALS.</b>	<b>355 # OF CUSTOMERS</b>	
<b>MONTHLY</b>	<b>RES.</b>	<b>835,166 KWH</b>	<b>1204 # OF CUSTOMERS</b>	
<b>ELECTRIC</b>	<b>COMM.</b>	<b>3,092,277 KWH</b>	<b>403 # OF CUSTOMERS</b>	
<b>DEMAND</b>		<b>6,831 KW</b>	<b>46 # OF CUSTOMERS</b>	
		<b>640 Solar</b>	<b>11 CUSTOMER</b>	
<b>MONTHLY</b>	<b>RES.</b>	<b>1,759,000 GALS</b>	<b>524 # OF CUSTOMERS</b>	
<b>SEWER</b>	<b>COMM.</b>	<b>9,733,000 GAL</b>	<b>236 # OF CUSTOMERS</b>	
<b>WHOLESALE</b>		<b>1,736,000 GALS.</b>	<b>1 CUST. (WEBSTER)</b>	
<b>LEACHATE</b>		<b>90,000 GALS</b>	<b>1 CUST.</b>	
<b>MONTHLY</b>	<b>RES.</b>		<b>1206 # OF CUSTOMERS</b>	
<b>SANITATION</b>	<b>COMM.</b>		<b>220 # OF CUSTOMERS</b>	

**Power Cost Adjustment: 0.030 In JAN- (FEB Bills)**

**Total Number of Community Center Rentals to Public: 6 Rentals**

**Total Number of Service Orders processed by Customer Service staff: 381**

**BOARD OF ADJUSTMENT & CODE ENFORCEMENT:**

**Number of Applications and Actions addressed to BACE:**

**REZONING: 2      SPECIAL EXCEPTIONS: 0      VARIANCES: 0**  
**LAND USE CHANGES: 2      CODE ENFORCEMENT: 0      ANNEXATIONS: 3**  
**LARGE SCALE COMP. PLAN AMENDMENT: 0      ODOR/LANDFILL COMPLAINT: 0**  
**LAND DEVELOPMENT REGULATIONS TEXT AMENDMENTS: 1**  
**SUBDIVISION: 0**

**Number of Building Permits issued for month: 25**

**ADMINISTRATIVE PROJECTS IN PROGRESS**

**DOCUMENTATION AND FINANCIAL REPORTING:**

- **Fiscal Year 2022-23 Financial Closeout in Progress**

**TRAINING AND PROJECTS:**

- **Staff coordination of FEMA Request for Public Assistance – Funds Received**
- **Staff coordination of the 2024-2028 Strategic Plan in progress**
- **Staff coordination of the 2023-2024 FRDAP Splash Pad Grant in progress**
- **Staff coordination of the American Rescue Plan Act Grant**
- **Staff coordination of Trademark Metals Recycling Facility Project**
- **Staff coordination of Hanson WWTP Basin 4 Repair – Construction in progress**
- **Staff coordination of Electric GIS Map Updates in progress**
- **Staff attended FMPA Board of Directors & Executive Committee meetings**
- **Staff attended FMEA Board of Directors meeting**
- **Staff attended FGFOA training**
- **Staff attended Certified Public Manager training**
- **Staff attended Florida League of Cities Legislative Action Days**
- **Staff attended supervisory training**
- **Staff attended various meetings with developers regarding future City development projects**

**PLANNED PUBLIC EVENTS & PAST EVENTS UPDATE:**

- **Chili Cookoff and Classic Car and Jeep Show – February 10, 2024, 12:30 – 4:00 p.m.**
- **Customer Appreciation Day – February 21, 2024, 11:00 a.m. - 2:00 p.m.**

## Electric Monthly Report

### February 2024 Council Meeting

#### Electric

- Completed Meter reading.
- Completed 66 locates various locations.
- Completed 69 Service orders.

#### Annual Projects

- Osmose rejects poles scheduled. Only one left and must be scheduled on a Saturday.
- New GIS Budget Proposal, Small Municipal GIS Activated
- Monthly Vehicle Inspection Completed
- Transformers changed out at Paradise Oaks for upgraded voltage.
- Received bids back from SPE Group, Fishel. Bids delivered. Still no word back. Pike working with Heart of Florida
- Prevention Maintenance and Inspection Checklist on all trucks.
- Feeder right outs info compiled, and clean-up work began.  
Nine new services installed at Tranquility.



# PUBLIC WORKS DEPARTMENT

## Monthly Report January 2024

(December 21<sup>st</sup>, 2023 to January 20<sup>th</sup>, 2024)

### Administrative:

- Estimated Sheriff's Department Inmate Man-Hours: 0 Hours
- Estimated Sumter Correctional Institute Inmate Man-hours: 0 Hours
- Refuse Tonnage 391.65 Tons
- Brush / Miscellaneous Yardage: 164 yards
- Service Orders Completed: 133 Service Orders
- Major Maintenance
- Training: Slade training on commercial routes.

### Sanitation Department:

- Refuse collected from routine residential & commercial routes
- Serviced trucks and equipment and replaced tires as needed (on-going)
- 6 New residential customers.

### Streets:

- Mowed and maintained city properties, street right-of-ways & R/R property (on-going)
- Removed trees around City as needed (on-going)
- Edged streets throughout Bushnell City limits (on-going)
- Potholes filled: 15 Potholes on City Streets
- Replaced 4 Stop Sign(s) around City
- Put in new school zone signs around Bushnell Elementary

### Parks and Recreation:

- Mowed and maintained all City parks (on-going)
- Prepared ball fields for league usage (on-going)

## **Water & Wastewater Monthly Report**

### ***From January 2024 for February 2024 Council Meeting***

#### **Water**

- Read all water meters.
- Completed approximately 87 service orders between December 16<sup>th</sup> to January 15<sup>th</sup>.
- Water plant one is currently having the electrical upgraded.
- Required compliance sampling and testing was performed.
- Water flushing continues to be performed per consent order, and to maintain water freshness.
- Water pumping amounted to 15,951,000 gallons

#### **Wastewater**

- Hanson wastewater treatment plant (WWTP) average daily flow for December was 0.307MGD (million gallons per day) influent and 0.297MGD Effluent.
- CBOD and TSS testing of restaurants.
- Required routine compliance sampling and testing was performed.
- Woodard & Curran are actively working in design planning at the wastewater treatment plant on the next iteration
- SBR4 emergency repairs have begun

#### **Miscellaneous**

- We continue to perform preventative flushing around the city to address water complaints
- We continue to perform preventative maintenance with the collections and transmissions systems
- We are working closely with the County and School Board on future water and wastewater extensions that will eventually benefit the City

Incident Number	Primary Unit	Date Time Recieved	Complaint Type	Address	DispCode1	DispCode2	DispCode22	Offense Number
SCSO23CAD135412	RACHEL MALESKE, 234	12/24/2023 02:39:05	DISTURBANCE-NOISE	6233 LOWERY ST	2501	C4		
SCSO23CAD135424	ARIEL TORRES, 191	12/24/2023 05:04:05	ALARM-COMRCL	2217 W C 48	1402	C4		
SCSO23CAD135495	ROBERT VACHON, 246	12/24/2023 12:09:43	BATTERY	219 E ANDERSON AVE	1801	R1		SCSO23OFF007651
SCSO23CAD135532		12/24/2023 15:02:17	SICK/INJURED	100 N WEST ST	6301	M8		
SCSO23CAD135545	ARIEL TORRES, 191	12/24/2023 16:01:41	OBSTRUCTION ON HWY	W SEMINOLE AVE	2501	C1		
SCSO23CAD135553	RACHEL MALESKE, 234	12/24/2023 16:41:31	TRAFFIC PARKING	1122 N MAIN ST	7204	R6		
SCSO23CAD135592	RACHEL MALESKE, 234	12/24/2023 18:46:13	STOLEN VEHICLE	2055 W C 48	6603	C4		
SCSO23CAD135602	RACHEL MALESKE, 234	12/24/2023 19:22:56	RECKLESS DRIVER	W C 48	7202	R2		SCSO23OFF007656
SCSO23CAD135628	HECTOR OTERO JR, S54	12/24/2023 21:00:41	DISTURBANCE-NOISE	S YORK ST	2501	R6		
SCSO23CAD135631	HECTOR OTERO JR, S54	12/24/2023 21:24:21	SUSPICIOUS VEH	1814 W C 48	6601	C4		
SCSO23CAD135633	CONOR GARRITY, K115	12/24/2023 21:33:57	DISTURBANCE-VERBAL	6233 LOWERY ST 344	3102	C4		
SCSO23CAD135637	ERICA HILLMAN, 205	12/24/2023 21:41:06	MISSING PERSON	412 S PINE ST	5204	R1		SCSO23OFF007658
SCSO23CAD135649	RACHEL MALESKE, 234	12/24/2023 22:40:44	SICK/INJURED	310 W PARKHILL AVE	7301	M8		
SCSO23CAD135653	RACHEL MALESKE, 234	12/24/2023 23:08:45	ANIMAL COMPLAINT	310 W PARKHILL AVE	1601	M6		
SCSO23CAD135657	RACHEL MALESKE, 234	12/24/2023 23:57:01	INFORMATION	219 E ANDERSON AVE	8501	R2		SCSO23OFF007659
SCSO23CAD135766		12/25/2023 13:47:53	SICK/INJURED	6233 LOWERY ST 329	6301	M8		
SCSO23CAD135788	JOSEPH TRIA, 202	12/25/2023 16:10:19	CITIZENS ASSIST	1794 NEBRASKA LOOP	2501	C1		
SCSO23CAD135822	DANIEL FLOYD, 229	12/25/2023 18:52:07	TRAFFIC STOP	N MAIN ST	2501	C1		
SCSO23CAD135845		12/25/2023 20:08:41	SICK/INJURED	2192 W C 48	6301	M8		
SCSO23CAD135875	CHRISTOPHER MCPETERS, S55	12/25/2023 22:22:02	SUSPICIOUS VEH	1122 N MAIN ST	6603	C4		
SCSO23CAD135909	DANIEL FLOYD, 229	12/26/2023 03:03:37	TRAFFIC STOP	N MAIN ST	5404	R2	A2	SCSO23OFF007668
SCSO23CAD135928	KAELIN NEIGER, 211	12/26/2023 06:24:10	ACCIDENT W/ INJURIES	315 N I-75	7102	M6		
SCSO23CAD135958	CHRISTIAN CALLAWAY, 204	12/26/2023 08:51:57	VIN VERIFICATION	6233 LOWERY ST	7704	C1		
SCSO23CAD135967	JASON VOIGT, 201	12/26/2023 09:09:45	SUSPICIOUS PERSON	125 W BELT AVE	6603	C4		
SCSO23CAD135969	KAELIN NEIGER, 211	12/26/2023 09:16:37	THEFT	205 E MCCOLLUM AVE	6601	R1		SCSO23OFF007670
SCSO23CAD135981	CHRISTIAN CALLAWAY, 204	12/26/2023 09:44:20	VIN VERIFICATION	609 N WEST ST	7704	C1		
SCSO23CAD136010	JASON VOIGT, 201	12/26/2023 11:06:31	TRAFFIC STOP	W C 48	7301	T3		
SCSO23CAD136013		12/26/2023 11:13:42	911 MISDIAL	2223 OLD 313	9201	C1		
SCSO23CAD136043	KAELIN NEIGER, 211	12/26/2023 12:30:06	CIVIL	250 E MCCOLLUM AVE	2501	R6		
SCSO23CAD136049	ROBERT HANSEN, X133	12/26/2023 12:44:27	TRAFFIC STOP	706 N MAIN ST	7301	T1		
SCSO23CAD136063	CHRISTIAN CALLAWAY, 204	12/26/2023 13:14:04	TRAFFIC STOP	706 N MAIN ST	7301	T3		
SCSO23CAD136071	CHRISTIAN CALLAWAY, 204	12/26/2023 13:20:23	TRAFFIC STOP	706 N MAIN ST	7301	T1		
SCSO23CAD136083	ROBERT HANSEN, X133	12/26/2023 13:46:50	TRAFFIC STOP	1122 N MAIN ST	7301	C5		
SCSO23CAD136087	JEREMY WILLIAMS, D110	12/26/2023 13:56:20	INFORMATION	219 E ANDERSON AVE	1803	R2		SCSO23OFF007673
SCSO23CAD136142	CHRISTIAN CALLAWAY, 204	12/26/2023 15:33:03	VIN VERIFICATION	508 CRUMS LNDG	7704	C1		
SCSO23CAD136169	RACHEL MALESKE, 234	12/26/2023 16:29:10	DCF/ABUSE REG	309 E GEORGIA AVE	3801	R5		
SCSO23CAD136181	CHRISTIAN CALLAWAY, 204	12/26/2023 16:57:32	ALARM-COMRCL	319 E ANDERSON AVE	1402	C9		
SCSO23CAD136183	CHRISTIAN CALLAWAY, 204	12/26/2023 17:07:12	CITIZENS ASSIST	250 E MCCOLLUM AVE	2501	C1		
SCSO23CAD136185	LOUIE CORNELIO, 243	12/26/2023 17:12:04	TRAFFIC STOP	217 W BELT AVE	7301	T1		
SCSO23CAD136191	CONNOR HARM, V170	12/26/2023 17:35:17	TRAFFIC STOP	2615 W C 48	7301	T4		
SCSO23CAD136193	CHRISTIAN CALLAWAY, 204	12/26/2023 17:41:55	CIVIL-SERV PAPER	250 E MCCOLLUM AVE	2201	C9		
SCSO23CAD136209	EAGLE ONE, E01	12/26/2023 18:03:08	INFORMATION	250 E MCCOLLUM AVE	9901	H1		
SCSO23CAD136212	CORBIN HRADECKY, 249	12/26/2023 18:06:07	DISTURBANCE-UNK	2055 W C 48	3102	C9		
SCSO23CAD136214	DANIEL FLOYD, 229	12/26/2023 18:07:52	CITIZENS ASSIST	250 E MCCOLLUM AVE	4402	R1		SCSO23OFF007683
SCSO23CAD136234	RACHEL MALESKE, 234	12/26/2023 19:28:44	SUSPICIOUS INCIDENT	N YORK ST	2501	C4		
SCSO23CAD136290	CHRISTOPHER MCPETERS, S55	12/26/2023 23:55:03	SUSPICIOUS INCIDENT	2612 W C 48	2501	C1		

SCSO23CAD136326	ARIEL TORRES, 191	12/27/2023 05:53:42	TRAFFIC STOP	N MAIN ST	7301	T4	
SCSO23CAD136341		12/27/2023 07:11:28	SICK/INJURED	250 E MCCOLLUM AVE	6301	M8	
SCSO23CAD136358	NATHANAEL FRAYSIER, T199	12/27/2023 08:08:07	TRAFFIC STOP	2615 W C 48	7301	T3	
SCSO23CAD136361	CHRISTIAN CALLAWAY, 204	12/27/2023 08:14:17	RECKLESS DRIVER	824 W NOBLE AVE	2702	C6	
SCSO23CAD136374		12/27/2023 08:56:16	SICK/INJURED	444 PARADISE OAKS WAY	6301	M8	
SCSO23CAD136384	ARIEL TORRES, 191	12/27/2023 09:18:33	INFORMATION	402 N YORK ST	2501	C1	
SCSO23CAD136398	JEREMY WILLIAMS, D110	12/27/2023 09:43:01	INFORMATION	219 E ANDERSON AVE	8501	R2	SCSO23OFF007689
SCSO23CAD136425	PAMELA WARREN, D122	12/27/2023 10:56:12	INFORMATION	219 E ANDERSON AVE	8501	R1	SCSO23OFF007691
SCSO23CAD136429	JEREMY WILLIAMS, D110	12/27/2023 11:01:14	INFORMATION	219 E ANDERSON AVE	4102	R1	SCSO23OFF007692
SCSO23CAD136439	ARIEL TORRES, 191	12/27/2023 11:18:56	RECKLESS DRIVER	2615 W C 48	7001	C4	
SCSO23CAD136443	KAELIN NEIGER, 211	12/27/2023 11:26:27	CIVIL	250 E MCCOLLUM AVE	4401	R6	
SCSO23CAD136462	CHRISTIAN CALLAWAY, 204	12/27/2023 12:04:20	INFORMATION	BUSHNELL	2501	C1	
SCSO23CAD136467		12/27/2023 12:15:55	SICK/INJURED	1104 N MAIN ST	6301	M8	
SCSO23CAD136479	EDWARD HINDERHOFER, 158	12/27/2023 12:34:29	MENTAL PATIENT	219 E ANDERSON AVE	2501	M6	
SCSO23CAD136499		12/27/2023 13:25:43	911 HANGUP	225 E MCCOLLUM AVE	9201	C4	
SCSO23CAD136503	JEREMY WILLIAMS, D110	12/27/2023 13:42:32	INFORMATION	219 E ANDERSON AVE	1803	R2	SCSO23OFF007697
SCSO23CAD136504		12/27/2023 13:43:41	SICK/INJURED	324 ETHEREDGE ST	6301	M8	
SCSO23CAD136512		12/27/2023 14:11:30	911 MISDIAL	115 N ROSEWOOD ST	9201	C1	
SCSO23CAD136552	CHRISTIAN CALLAWAY, 204	12/27/2023 15:46:05	THEFT	220 E MCCOLLUM AVE	6808	R6	
SCSO23CAD136558	CHANCE ROSA, Z186	12/27/2023 15:59:45	TRAFFIC STOP	421 N WEST ST	7301	T3	Z1
SCSO23CAD136560	ADAM GLAYZER, X132	12/27/2023 16:08:49	INVESTIGATION FOLLOW	S MAIN ST	3801	R5	
SCSO23CAD136568	EDWARD HINDERHOFER, 158	12/27/2023 16:23:58	TRAFFIC STOP	2163 W C 48	3801	R2	A1
SCSO23CAD136585	CHRISTIAN CALLAWAY, 204	12/27/2023 16:55:28	TRAFFIC STOP	W C 48	7301	T2	
SCSO23CAD136601		12/27/2023 17:39:02	FIRE-UNKNOWN	2217 W C 48	4402	M8	
SCSO23CAD136603	CHRISTIAN CALLAWAY, 204	12/27/2023 17:43:52	ASSIST OTHER AGENCY	2217 W C 48	3702	R6	
SCSO23CAD136609		12/27/2023 17:54:32	SICK/INJURED	314 W PARKHILL AVE	6301	M8	
SCSO23CAD136616	CHRISTIAN CALLAWAY, 204	12/27/2023 18:08:06	THEFT	412 S PINE ST	6806	R1	SCSO23OFF007708
SCSO23CAD136642	FAUSTO ROSARIO, X185	12/27/2023 19:23:02	ACCIDENT	C 48	7102	T10	
SCSO23CAD136643		12/27/2023 19:23:41	HIT AND RUN	W C 48	2501	C4	
SCSO23CAD136710	DONOVAN REYNOLDS, 176	12/28/2023 00:12:13	ALARM-COMRCL	3512 S US 301	1402	A1	
SCSO23CAD136747	NATHANAEL FRAYSIER, T199	12/28/2023 06:49:48	TRAFFIC STOP	W C 48	7301	T1	
SCSO23CAD136752	KAELIN NEIGER, 211	12/28/2023 07:24:51	FCIC/NCIC HIT	219 E ANDERSON AVE	8501	R2	A1 SCSO23OFF007721
SCSO23CAD136754	NATHANAEL FRAYSIER, T199	12/28/2023 07:30:12	TRAFFIC STOP	2615 W C 48	7301	T3	
SCSO23CAD136797		12/28/2023 09:37:03	FIRE-UNKNOWN	110 S FLORIDA ST	2501	M8	
SCSO23CAD136823	CHRISTIAN CALLAWAY, 204	12/28/2023 10:25:27	VIN VERIFICATION	250 E MCCOLLUM AVE	7704	C1	
SCSO23CAD136841	CHRISTIAN CALLAWAY, 204	12/28/2023 11:00:09	DCF/ABUSE REG	2460 W C 48	1102	R1	SCSO23OFF007724
SCSO23CAD136891	NATHANAEL FRAYSIER, T199	12/28/2023 13:01:28	TRESPASSING	1825 W C 48	7502	C6	
SCSO23CAD136901	EDWARD HINDERHOFER, 158	12/28/2023 13:24:50	TRAFFIC STOP	2615 W C 48	7301	T3	
SCSO23CAD136903	NATHANAEL FRAYSIER, T199	12/28/2023 13:35:53	INFORMATION	2627 W C 48	4401	R6	
SCSO23CAD137003	EAGLE ONE, E01	12/28/2023 17:46:27	INFORMATION	250 E MCCOLLUM AVE	9901	H1	
SCSO23CAD137038	ERICA HILLMAN, 205	12/28/2023 19:40:56	TRESPASSING	2055 W C 48	2501	R6	
SCSO23CAD137083	ERICA HILLMAN, 205	12/28/2023 23:54:30	FCIC/NCIC HIT	219 E ANDERSON AVE	8803	C12	
SCSO23CAD137096	ERICA HILLMAN, 205	12/29/2023 00:36:51	OBSTRUCTION ON HWY	315 N I-75	2501	C4	
SCSO23CAD137135	RONNIE MURCHINSON, 225	12/29/2023 07:02:59	TRAFFIC STOP	1814 W C 48	7301	T4	
SCSO23CAD137153	RONDEZ MOORE, X129	12/29/2023 08:16:35	TRAFFIC STOP	314 S I-75	7301	T3	
SCSO23CAD137155		12/29/2023 08:21:04	SICK/INJURED	324 ETHEREDGE ST	6301	M8	
SCSO23CAD137169		12/29/2023 09:03:18	SICK/INJURED	234 N MAIN ST	6301	M8	

SCSO23CAD137255	RONNIE MURCHINSON, 225	12/29/2023 12:41:42	INFORMATION	950 N MAIN ST	5403	R1	SCSO23OFF007746
SCSO23CAD137262	RONDEZ MOORE, X129	12/29/2023 13:09:05	VIN VERIFICATION	5551 SW 18TH TER	7704	C1	
SCSO23CAD137263		12/29/2023 13:12:54	911 MISDIAL	506 W NOBLE AVE	9201	R6	
SCSO23CAD137267	JOSEPH TRIA, 202	12/29/2023 13:16:47	TRESPASSING	112 S FLORIDA ST	7503	C6	
SCSO23CAD137279	ROBERT HANSEN, X133	12/29/2023 13:45:40	ABANDON VEHICLE	I 75	2501	C1	
SCSO23CAD137281		12/29/2023 13:51:13	OBSTRUCTION ON HWY	W C 48	9901	R6	
SCSO23CAD137321		12/29/2023 15:34:09	911 HANGUP	2110 OLD 313	9201	R6	
SCSO23CAD137331	JOSEPH TRIA, 202	12/29/2023 15:55:00	INFORMATION	250 E MCCOLLUM AVE	4401	R6	
SCSO23CAD137353	RONDEZ MOORE, X129	12/29/2023 16:37:46	ACCIDENT	125 W BELT AVE	7102	T7	
SCSO23CAD137391	MARISA CUMMINS, 224	12/29/2023 18:55:06	EXTRA PATROL	824 W NOBLE AVE	8901	C4	
SCSO23CAD137426		12/29/2023 20:37:52	SICK/INJURED	2163 W C 48	6301	M8	
SCSO23CAD137437		12/29/2023 21:03:38	FUEL/GAS LEAK	2161 W C 48	2501	M8	
SCSO23CAD137438	STEVEN NEUMANN, 184	12/29/2023 21:06:27	FCIC/NCIC HIT	219 E ANDERSON AVE	8801	R3	A4
SCSO23CAD137474		12/29/2023 23:54:27	SICK/INJURED	4628 S C 475	6301	M8	
SCSO23CAD137478	KELSEY BRIDGEMAN, 171	12/30/2023 00:25:06	TRAFFIC STOP	E C 48	7301	T3	
SCSO23CAD137482	MARISA CUMMINS, 224	12/30/2023 00:46:48	EXTRA PATROL	2217 W C 48	8901	C4	
SCSO23CAD137499	KELSEY BRIDGEMAN, 171	12/30/2023 02:11:51	TRAFFIC STOP	E C 48	7301	T3	
SCSO23CAD137534	RONNIE MURCHINSON, 225	12/30/2023 07:48:27	TRAFFIC STOP	N MAIN ST	7301	T3	
SCSO23CAD137550	JASON VOIGT, 201	12/30/2023 08:37:51	TRAFFIC STOP	I 75	7301	T1	
SCSO23CAD137576	RONNIE MURCHINSON, 225	12/30/2023 09:51:43	INFORMATION	250 E MCCOLLUM AVE	2501	R6	
SCSO23CAD137642	RONNIE MURCHINSON, 225	12/30/2023 13:18:06	TRAFFIC STOP	2055 W C 48	7301	T4	
SCSO23CAD137699	DAKOTA WILSON, 157	12/30/2023 16:46:12	JUVENILE	2615 W C 48	5101	R1	Z1 SCSO23OFF007760
SCSO23CAD137720	MARISA CUMMINS, 224	12/30/2023 17:37:01	ALARM-RES	401 N WALL ST	1403	A2	
SCSO23CAD137725	MARISA CUMMINS, 224	12/30/2023 18:04:27	EXTRA PATROL	824 W NOBLE AVE	8901	C4	
SCSO23CAD137731		12/30/2023 18:14:03	SICK/INJURED	2159 W C 48	6301	M8	
SCSO23CAD137750	MARISA CUMMINS, 224	12/30/2023 19:29:39	EXTRA PATROL	2217 W C 48	8901	C4	
SCSO23CAD137764	MARISA CUMMINS, 224	12/30/2023 20:19:18	ALARM-RES	1729 NEBRASKA LOOP	1403	C4	
SCSO23CAD137771	DANIEL FLOYD, 229	12/30/2023 20:38:22	TRAFFIC STOP	217 W BELT AVE	7301	T3	
SCSO23CAD137781	CHRISTOPHER MCPETERS, S55	12/30/2023 21:09:26	ABANDON VEHICLE	250 E MCCOLLUM AVE	7701	C4	
SCSO23CAD137806	RACHEL MALESKE, 234	12/30/2023 22:52:34	TRAFFIC STOP	W C 48	7301	T4	
SCSO23CAD137825	CORBIN HRADECKY, 249	12/31/2023 00:10:53	TRAFFIC STOP	N MAIN ST	7203	R2	A1 SCSO23OFF007765
SCSO23CAD137835	CORBIN HRADECKY, 249	12/31/2023 01:19:36	SUSPICIOUS INCIDENT	308 S PINE ST	6601	R6	
SCSO23CAD137843		12/31/2023 02:41:55	SICK/INJURED	221 N ROSEWOOD ST	6301	M8	
SCSO23CAD137856		12/31/2023 05:33:09	SICK/INJURED	2163 W C 48	6301	M8	
SCSO23CAD137866		12/31/2023 07:21:12	SICK/INJURED	506 W NOBLE AVE	6301	M8	
SCSO23CAD137876	RONDEZ MOORE, X129	12/31/2023 08:22:35	TRAFFIC STOP	314 N I-75	7301	T1	
SCSO23CAD137903	RONNIE MURCHINSON, 225	12/31/2023 09:51:16	TRAFFIC STOP	W BELT AVE	7301	T1	
SCSO23CAD137923	JASON VOIGT, 201	12/31/2023 10:42:04	TRAFFIC STOP	2163 W C 48	7301	T4	
SCSO23CAD137925	JASON VOIGT, 201	12/31/2023 10:59:12	TRAFFIC STOP	E SEMINOLE AVE	7301	T1	
SCSO23CAD137927	RONNIE MURCHINSON, 225	12/31/2023 10:59:59	MISSING PERSON	200 JUMPER DR S	2501	C4	
SCSO23CAD137930		12/31/2023 11:16:58	SICK/INJURED	323 ETHEREDGE ST	6301	M8	
SCSO23CAD137938	RONNIE MURCHINSON, 225	12/31/2023 11:29:43	TRESPASS LOG	2257 W C 48	7501	C6	
SCSO23CAD137954		12/31/2023 12:56:08	911 MISDIAL	315 N I-75	9201	C1	
SCSO23CAD137956		12/31/2023 12:59:32	SICK/INJURED	1104 N MAIN ST	6301	M8	
SCSO23CAD137976		12/31/2023 13:48:23	SICK/INJURED	1104 N MAIN ST	6301	M8	
SCSO23CAD137992	RONNIE MURCHINSON, 225	12/31/2023 14:38:41	INFORMATION	250 E MCCOLLUM AVE	2501	C1	
SCSO23CAD138044		12/31/2023 18:03:06	SICK/INJURED	6233 LOWERY ST	6301	M8	

SCSO23CAD138056	MARISA CUMMINS, 224	12/31/2023 18:28:46	EXTRA PATROL	824 W NOBLE AVE	8901	C4		
SCSO23CAD138071		12/31/2023 19:16:01	911 MISDIAL	535 DR MARTIN LUTHER KING JR AVE	9201	C1		
SCSO23CAD138085		12/31/2023 20:08:04	SICK/INJURED	309 N WESTWOOD ST	6601	M8		
SCSO23CAD138089	MARISA CUMMINS, 224	12/31/2023 20:11:22	911 HANGUP	221 N ROSEWOOD ST	9201	C4		
SCSO23CAD138101	MARISA CUMMINS, 224	12/31/2023 21:08:51	EXTRA PATROL	2217 W C 48	8901	C4		
SCSO23CAD138102		12/31/2023 21:09:00	FIRE-UNKNOWN	417 N FLORIDA ST	9901	M6		
SCSO23CAD138143		12/31/2023 23:36:41	911 HANGUP	6180 SW 18TH WAY	6301	M8		
SCSO24CAD000021	STEVEN NEUMANN, 184	01/01/2024 01:14:43	SUSPICIOUS PERSON	2224 W C 48	5404	R2	A2	SCSO24OFF000006
SCSO24CAD000032	CORBIN HRADECKY, 249	01/01/2024 02:02:48	ACCIDENT	314 S I-75	7102	C11		
SCSO24CAD000058		01/01/2024 05:49:44	SICK/INJURED	506 W NOBLE AVE	6301	M8		
SCSO24CAD000063	CHRISTIAN CALLAWAY, 204	01/01/2024 06:16:07	TRAFFIC STOP	1969 W C 48	7301	T3		
SCSO24CAD000066	HECTOR OTERO JR, 554	01/01/2024 06:23:57	CITIZENS ASSIST	250 E MCCOLLUM AVE	2501	R6		
SCSO24CAD000065	CHRISTIAN CALLAWAY, 204	01/01/2024 06:24:24	TRAFFIC STOP	W BELT AVE	7301	T3		
SCSO24CAD000074	CHRISTIAN CALLAWAY, 204	01/01/2024 08:14:58	ALARM-COMRCL	1673 W C 48	1402	A1		
SCSO24CAD000093	CHRISTIAN CALLAWAY, 204	01/01/2024 09:53:07	ALARM-COMRCL	824 W NOBLE AVE	1403	C4		
SCSO24CAD000148	ANTHONY LEE, 144	01/01/2024 12:11:56	ACCIDENT	314 N I-75	7102	C4		
SCSO24CAD000165		01/01/2024 13:15:20	911 HANGUP	1969 W C 48	9201	C4		
SCSO24CAD000183		01/01/2024 14:20:13	SICK/INJURED	221 N ROSEWOOD ST	6301	M8		
SCSO24CAD000185	CHRISTIAN CALLAWAY, 204	01/01/2024 14:24:50	ASSIST OTHER AGENCY	221 N ROSEWOOD ST	3101	R6		
SCSO24CAD000199	ANTHONY LEE, 144	01/01/2024 15:21:38	ANIMAL COMPLAINT	E MCCOLLUM AVE	1601	M6		
SCSO24CAD000208		01/01/2024 15:48:50	911 MISDIAL	2110 OLD 313	9201	C1		
SCSO24CAD000219	CHRISTINE PETERS, 187	01/01/2024 16:53:43	CITIZENS ASSIST	2163 W C 48	2501	C1		
SCSO24CAD000238	CHRISTINE PETERS, 187	01/01/2024 18:23:06	SICK/INJURED	200 S JUMPER DR 2	6101	M8		
SCSO24CAD000261		01/01/2024 19:42:32	911 MISDIAL	314 S I-75	9201	C4		
SCSO24CAD000262	CHRISTINE PETERS, 187	01/01/2024 19:47:18	SUSPICIOUS VEH	2163 W C 48	6602	R6		
SCSO24CAD000276	CHRISTINE PETERS, 187	01/01/2024 20:06:46	SICK/INJURED	2163 W C 48	6101	M8		
SCSO24CAD000277		01/01/2024 20:06:53	SICK/INJURED	2163 W C 48	6301	L1		
SCSO24CAD000306	LACEY NORDLE, 162	01/01/2024 21:29:26	TRAFFIC STOP	407 E BELT AVE	7301	T4		
SCSO24CAD000315	CHRISTINE PETERS, 187	01/01/2024 21:53:37	ANIMAL COMPLAINT	2163 W C 48	2501	C5		
SCSO24CAD000362	PETER GLIM, 544	01/02/2024 02:29:47	TRAFFIC STOP	2615 W C 48	7301	T4		
SCSO24CAD000422	DANIEL CALHOUN, 203	01/02/2024 08:24:13	CRIMINAL MISCHIEF	1333 W C 48	6808	R1	Z1	SCSO24OFF000026
SCSO24CAD000423	DANIEL CALHOUN, 203	01/02/2024 08:28:58	INVESTIGATION FOLLOW	250 E MCCOLLUM AVE	3801	C1	Z1	
SCSO24CAD000430		01/02/2024 08:46:28	911 HANGUP	215 E MCCOLLUM AVE	9901	C4		
SCSO24CAD000434	ADAM GLAYZER, X132	01/02/2024 09:00:29	ABANDON VEHICLE	S FLORIDA ST	7701	T6		
SCSO24CAD000441	CHRISTIAN CALLAWAY, 204	01/02/2024 09:21:12	ABANDON VEHICLE	SOUTHLAND AVE	2501	C5		
SCSO24CAD000450	SHAWN DECKARD, B126	01/02/2024 09:45:48	CIVIL-SERV PAPER	219 E ANDERSON AVE	2201	C7		
SCSO24CAD000494	EDWARD HINDERHOFER, 158	01/02/2024 12:14:30	TRAFFIC STOP	N MAIN ST	7301	C5		
SCSO24CAD000496	CHRISTIAN CALLAWAY, 204	01/02/2024 12:16:15	TRAFFIC STOP	W BELT AVE	5403	R2	A1	SCSO24OFF000030
SCSO24CAD000511	CHRISTINE PETERS, 187	01/02/2024 12:42:29	TRAFFIC STOP	2163 W C 48	7301	T1		
SCSO24CAD000515		01/02/2024 12:46:55	SICK/INJURED	1104 N MAIN ST	6301	M8		
SCSO24CAD000519	MICHAEL CASSIDY, L22	01/02/2024 12:51:34	CITIZENS ASSIST	2161 W C 48	7501	C6		
SCSO24CAD000528	EDWARD HINDERHOFER, 158	01/02/2024 13:08:25	TRAFFIC STOP	PALM DR	7301	T1		
SCSO24CAD000537	JEREMY WILLIAMS, D110	01/02/2024 13:19:17	INFORMATION	219 E ANDERSON AVE	8801	R3		SCSO24OFF000032
SCSO24CAD000592	CHRISTINE PETERS, 187	01/02/2024 15:08:14	HARASS PX	250 E MCCOLLUM AVE	4401	R1		SCSO24OFF000036
SCSO24CAD000602	CHRISTIAN CALLAWAY, 204	01/02/2024 15:35:59	TRAFFIC STOP	W C 48	7301	T4		
SCSO24CAD000611	DANIEL CALHOUN, 203	01/02/2024 16:03:07	INVESTIGATION FOLLOW	1333 W C 48	3801	R5	Z1	
SCSO24CAD000629		01/02/2024 16:43:24	SICK/INJURED	5551 SW 18TH TER 37	6301	M8		

SCSO24CAD000651	AUSTIN MCCONNELL, V155	01/02/2024 17:40:10	NARCOTICS	250 E MCCOLLUM AVE	5403	R1	SCSO24OFF000040
SCSO24CAD000654	CHRISTINE PETERS, 187	01/02/2024 17:48:00	SICK/INJURED	5790 CAPE COD CIR	6301	M8	
SCSO24CAD000660	ANTHONY LEE, 144	01/02/2024 18:08:55	SUSPICIOUS INCIDENT	2163 W C 48	6602	C9	
SCSO24CAD000661		01/02/2024 18:12:28	911 MISDIAL	319 W SEMINOLE AVE	9201	C1	
SCSO24CAD000676	CHRISTINE PETERS, 187	01/02/2024 18:49:39	HARASS PX	250 E MCCOLLUM AVE	8501	R1	SCSO24OFF000043
SCSO24CAD000688	TAYLOR VIEU, 232	01/02/2024 19:31:13	TRAFFIC STOP	W SEMINOLE AVE	7301	T1	
SCSO24CAD000721		01/02/2024 21:09:34	INFORMATION	1775 NEBRASKA LOOP	2501	C4	
SCSO24CAD000729	TAYLOR VIEU, 232	01/02/2024 21:29:48	CITIZENS ASSIST	2163 W C 48	2501	C1	
SCSO24CAD000752	PETER GLIM, S44	01/02/2024 23:10:21	RECKLESS DRIVER	I 75	7301	C11	
SCSO24CAD000760		01/03/2024 00:02:21	911 MISDIAL	38 N WEST ST	9201	C1	
SCSO24CAD000809	NATHANAEI FRAYSIER, T199	01/03/2024 06:41:56	TRAFFIC STOP	W C 48	7301	T3	
SCSO24CAD000815	NATHANAEI FRAYSIER, T199	01/03/2024 07:10:55	INFORMATION	2623 W C 48	4401	C4	
SCSO24CAD000872	NATHANAEI FRAYSIER, T199	01/03/2024 10:05:47	TRAFFIC STOP	CR 763	7301	T3	
SCSO24CAD000879	CHRISTIAN CALLAWAY, 204	01/03/2024 10:20:04	TRAFFIC STOP	W BELT AVE	7301	T3	
SCSO24CAD000917	CHRISTOPHER MCPETERS, S55	01/03/2024 11:46:33	SUSPICIOUS VEH	2257 W C 48	6603	C4	
SCSO24CAD000941	STEVEN NEUMANN, 184	01/03/2024 12:46:14	TRAFFIC STOP	2540 W C 48	7203	R2	A2 SCSO24OFF000053
SCSO24CAD000945	CHRISTINE PETERS, 187	01/03/2024 12:51:48	SUSPICIOUS VEH	2163 W C 48	6603	R6	
SCSO24CAD000952	CHRISTINE PETERS, 187	01/03/2024 13:01:40	SUSPICIOUS VEH	2163 W C 48	6603	R6	
SCSO24CAD000978	SHAWN DECKARD, B126	01/03/2024 13:47:20	CIVIL-SERV PAPER	6233 LOWERY ST	2201	C7	
SCSO24CAD000983	CHRISTIAN CALLAWAY, 204	01/03/2024 14:09:15	THEFT -IDENTITY	116 BUSHNELL PLZ	4104	R1	SCSO24OFF000055
SCSO24CAD000992		01/03/2024 14:30:45	CITIZENS ASSIST	215 E MCCOLLUM AVE	2501	M8	
SCSO24CAD000994		01/03/2024 14:40:39	FIRE-UNKNOWN	6490 BATTLEFIELD PKWY	3702	M8	
SCSO24CAD001000	SHAWN DECKARD, B126	01/03/2024 14:50:53	CITIZENS ASSIST	211 E DADE AVE	4402	R6	
SCSO24CAD001003	CHRISTINE PETERS, 187	01/03/2024 15:02:31	ASSIST OTHER AGENCY	1427 W C 48	6101	M6	
SCSO24CAD001008	JEREMY WILLIAMS, D110	01/03/2024 15:13:06	INFORMATION	219 E ANDERSON AVE	1803	R2	SCSO24OFF000056
SCSO24CAD001035	CHRISTINE PETERS, 187	01/03/2024 16:42:05	DISTURBANCE DOMESTIC	824 W NOBLE AVE	1801	R1	SCSO24OFF000058
SCSO24CAD001061	DANIEL FLOYD, 229	01/03/2024 17:39:19	DISTURBANCE DOMESTIC	2215 W C 48	3101	R1	SCSO24OFF000060
SCSO24CAD001075	CHRISTINE PETERS, 187	01/03/2024 18:28:35	EXTRA PATROL	824 W NOBLE AVE	8901	C4	
SCSO24CAD001081	CHRISTINE PETERS, 187	01/03/2024 18:44:15	DISTURBANCE-VERBAL	310 W PARKHILL AVE	3101	R6	
SCSO24CAD001083	JAMES TOBIN, X504	01/03/2024 18:54:42	ACCIDENT W/ INJURIES	E SEMINOLE AVE	7102	T8	
SCSO24CAD001091	DANIEL FLOYD, 229	01/03/2024 19:13:17	INFORMATION	250 E MCCOLLUM AVE	2501	C1	
SCSO24CAD001118	RACHEL MALESKE, 234	01/03/2024 21:09:54	FCIC/NCIC HIT	219 E ANDERSON AVE	8801	R3	
SCSO24CAD001123	TAYLOR VIEU, 232	01/03/2024 21:29:29	INVESTIGATION FOLLOW	221 N ROSEWOOD ST	3801	C1	
SCSO24CAD001158	TAYLOR VIEU, 232	01/03/2024 23:53:17	INVESTIGATION FOLLOW	221 N ROSEWOOD ST	3801	C1	
SCSO24CAD001171	AARON SIROLI, S47	01/04/2024 01:04:38	EXTRA PATROL	S YORK ST	8901	C4	
SCSO24CAD001186	DANIEL FLOYD, 229	01/04/2024 03:27:16	DISTURBANCE-UNK	6233 LOWERY ST	1804	R2	A2 SCSO24OFF000067
SCSO24CAD001213	CHRISTIAN CALLAWAY, 204	01/04/2024 08:17:15	FIRE-VEHICLE	W C 48	7702	C1	
SCSO24CAD001265	ADAM GLAYZER, X132	01/04/2024 10:23:15	ESCORT-FUNERAL	114 W NOBLE AVE	3401	C1	
SCSO24CAD001288	CHRISTIAN CALLAWAY, 204	01/04/2024 11:11:29	THEFT -IDENTITY	250 E MCCOLLUM AVE	2501	C1	
SCSO24CAD001305	JAMES SMOTHERS, B100	01/04/2024 11:43:50	FCIC/NCIC HIT	215 E MCCOLLUM AVE	8801	R3	
SCSO24CAD001314	CHRISTIAN CALLAWAY, 204	01/04/2024 11:56:55	SUSPICIOUS VEH	220 E MCCOLLUM AVE	3102	C1	
SCSO24CAD001332	CHRISTIAN CALLAWAY, 204	01/04/2024 12:38:17	DCF/ABUSE REG	6233 LOWERY ST 269	1102	R5	
SCSO24CAD001362	KENNETH KOENEN, X501	01/04/2024 13:34:07	INVESTIGATION FOLLOW	330 S US 301	2501	C1	
SCSO24CAD001368		01/04/2024 13:45:57	SICK/INJURED	1225 W C 48	6301	M8	
SCSO24CAD001371	RACHEL MALESKE, 234	01/04/2024 13:53:32	CITZ ASST-ESCRT	4628 S C 475 410	2501	R6	
SCSO24CAD001372	CHRISTIAN CALLAWAY, 204	01/04/2024 13:58:31	DISTURBANCE-UNK	2224 W C 48	7501	C6	
SCSO24CAD001394	CHRISTIAN CALLAWAY, 204	01/04/2024 14:44:25	CITIZENS ASSIST	250 E MCCOLLUM AVE	2501	C1	

SCSO24CAD001401	MICHAEL CASSIDY, L22	01/04/2024 14:59:19	SUSPICIOUS PERSON	2163 W C 48	7203	C5	
SCSO24CAD001413	MICHAEL CASSIDY, L22	01/04/2024 15:23:22	SUSPICIOUS PERSON	2257 W C 48	7501	C6	
SCSO24CAD001421	ROBERTH MATA, K143	01/04/2024 15:33:54	INVESTIGATION FOLLOW	2224 W C 48	2501	R6	
SCSO24CAD001431	CHRISTIAN CALLAWAY, 204	01/04/2024 15:46:35	SUSPICIOUS PERSON	2257 W C 48	2501	C1	
SCSO24CAD001437	CHRISTIAN CALLAWAY, 204	01/04/2024 16:01:25	SUSPICIOUS PERSON	2163 W C 48	7501	R2	A2 SCSO24OFF000081
SCSO24CAD001442	RONDEZ MOORE, X129	01/04/2024 16:05:47	INVESTIGATION FOLLOW	250 E MCCOLLUM AVE	3801	L1	
SCSO24CAD001451	JOSEPH TRIA, 202	01/04/2024 16:26:53	INFORMATION	407 W BELT AVE	4401	R6	
SCSO24CAD001470	DANIEL FLOYD, 229	01/04/2024 16:59:53	FCIC/NCIC HIT	219 E ANDERSON AVE	8801	C12	SCSO24OFF000082
SCSO24CAD001483	DANIEL FLOYD, 229	01/04/2024 17:24:10	FCIC/NCIC HIT	219 E ANDERSON AVE	9901	C5	
SCSO24CAD001494	AARON SIROLI, S47	01/04/2024 17:56:18	CIVIL-SERV PAPER	250 E MCCOLLUM AVE	2201	C4	
SCSO24CAD001519	SHAWN WHITE, 244	01/04/2024 19:16:33	TRESPASSING	5551 SW 18TH TER	2501	R6	
SCSO24CAD001564		01/04/2024 22:56:40	911 MISDIAL	535 DR MARTIN LUTHER KING JR AVE	9201	C1	
SCSO24CAD001586	SHAWN WHITE, 244	01/05/2024 02:18:46	SICK/INJURED	1104 N MAIN ST	5101	R1	SCSO24OFF000089
SCSO24CAD001621	RONNIE MURCHINSON, 225	01/05/2024 07:29:20	CIVIL	4628 S C 475	2501	R6	
SCSO24CAD001626	RONNIE MURCHINSON, 225	01/05/2024 08:00:44	CITIZENS ASSIST	4628 S C 475 L1	2501	C1	
SCSO24CAD001661	SHAWN DECKARD, B126	01/05/2024 09:26:22	CIVIL-SERV PAPER	6233 LOWERY ST	2201	C7	
SCSO24CAD001663	RONNIE MURCHINSON, 225	01/05/2024 09:26:44	SUSPICIOUS PERSON	800 N MAIN ST	6602	C11	
SCSO24CAD001666	RONNIE MURCHINSON, 225	01/05/2024 09:33:10	VIN VERIFICATION	609 N WEST ST	2501	C1	
SCSO24CAD001683	MICHAEL CASSIDY, L22	01/05/2024 10:17:21	SUSPICIOUS PERSON	2161 W C 48	7501	C6	
SCSO24CAD001697	RONNIE MURCHINSON, 225	01/05/2024 10:32:05	DCF/ABUSE REG	6233 LOWERY ST	3801	R5	
SCSO24CAD001732	RONNIE MURCHINSON, 225	01/05/2024 11:56:40	ACCIDENT	122 E NOBLE AVE	7102	T7	
SCSO24CAD001743	EDWARD HINDERHOFER, 158	01/05/2024 12:16:09	VIN VERIFICATION	250 E MCCOLLUM AVE	7704	C1	
SCSO24CAD001757	TAMMY LOGGINS, A82	01/05/2024 12:46:10	ATC -WELFARE CHECK	2163 W C 48	2501	C1	
SCSO24CAD001797	RONNIE MURCHINSON, 225	01/05/2024 13:59:38	FCIC/NCIC HIT	220 E MCCOLLUM AVE	8801	C12	
SCSO24CAD001802	EDWARD HINDERHOFER, 158	01/05/2024 14:08:13	INFORMATION	250 E MCCOLLUM AVE	1801	R1	SCSO24OFF000097
SCSO24CAD001807		01/05/2024 14:18:48	CIVIL	205 JUMPER DR N 24	2501	C5	
SCSO24CAD001810	SHAWN DECKARD, B126	01/05/2024 14:25:35	CIVIL-SERV PAPER	6233 LOWERY ST	2201	C7	
SCSO24CAD001829	HECTOR OTERO JR, S54	01/05/2024 15:01:14	TRAFFIC STOP	W NOBLE AVE	7301	T4	
SCSO24CAD001835	HECTOR OTERO JR, S54	01/05/2024 15:11:11	TRAFFIC STOP	706 N MAIN ST	2501	C4	
SCSO24CAD001847	RONNIE MURCHINSON, 225	01/05/2024 15:18:19	CITIZENS ASSIST	310 W PARKHILL AVE	2501	C1	
SCSO24CAD001862	RONNIE MURCHINSON, 225	01/05/2024 15:50:11	FCIC/NCIC HIT	219 E ANDERSON AVE	8801	R6	
SCSO24CAD001877	RONNIE MURCHINSON, 225	01/05/2024 16:29:39	RECOVERED PROPERTY	402 N FLORIDA ST	2501	C1	
SCSO24CAD001888	RONNIE MURCHINSON, 225	01/05/2024 16:56:35	RECOVERED PROPERTY	250 E MCCOLLUM AVE	2501	R6	
SCSO24CAD001889	ROBERT VACHON, 246	01/05/2024 16:58:02	FCIC/NCIC HIT	2612 W C 48	8801	C12	SCSO24OFF000101
SCSO24CAD001890	GARRETT ALLEN, D181	01/05/2024 17:02:50	CIVIL-SERV PAPER	2163 W C 48	2201	C7	
SCSO24CAD001902	HOLLY ECKSTEIN, D137	01/05/2024 17:36:44	CIVIL	2612 W C 48	2501	C1	
SCSO24CAD001923	ROBERT VACHON, 246	01/05/2024 18:42:39	EXTRA PATROL	824 W NOBLE AVE	8901	C4	
SCSO24CAD001928	EDWARD HINDERHOFER, 158	01/05/2024 19:00:40	TRAFFIC STOP	1122 N MAIN ST	7301	T3	Z1
SCSO24CAD001935	ROBERT VACHON, 246	01/05/2024 19:14:11	ARMED & DANGEROUS	314 S I-75	2501	C5	
SCSO24CAD001943		01/05/2024 19:43:51	FIRE-UNKNOWN	314 W PARKHILL AVE	2501	M8	
SCSO24CAD001990	ANTHONY LEE, 144	01/05/2024 21:51:02	FCIC/NCIC HIT	219 E ANDERSON AVE	8801	C12	A4
SCSO24CAD002017	CONOR GARRITY, K115	01/05/2024 23:53:00	TRAFFIC STOP	2586 W C 48	7301	C5	
SCSO24CAD002018		01/05/2024 23:53:22	911 HANGUP	5894 S US 301	9201	C11	
SCSO24CAD002020	ROBERT VACHON, 246	01/05/2024 23:55:57	DIST-O/W	5894 S US 301	3102	R6	
SCSO24CAD002028	TAYLOR PREVATT, C166	01/06/2024 00:31:04	TRAFFIC STOP	N FLORIDA ST	7301	T4	
SCSO24CAD002040	ROBERT VACHON, 246	01/06/2024 01:49:00	EXTRA PATROL	1333 W C 48	8901	C4	
SCSO24CAD002062	RONNIE MURCHINSON, 225	01/06/2024 05:10:46	ALARM-BANK	217 W BELT AVE	1401	A3	

SCSO24CAD002067		01/06/2024 06:33:04	SICK/INJURED	578 CRANDALL RD	6301	M8	
SCSO24CAD002091		01/06/2024 09:19:19	SICK/INJURED	401 N WALL ST 66	6301	M8	
SCSO24CAD002093		01/06/2024 09:29:40	911 MISDIAL	5551 SW 18TH TER	9201	C1	
SCSO24CAD002103	RONNIE MURCHINSON, 225	01/06/2024 10:21:02	TRAFFIC STOP	W PARKER AVE	7301	T2	A4
SCSO24CAD002105		01/06/2024 10:33:16	CIVIL	2163 W C 48	2501	C5	
SCSO24CAD002117	DANIEL CALHOUN, 203	01/06/2024 11:31:16	STOLEN VEHICLE	322 N MAIN ST	6804	R1	Z1 SCSO24OFF000109
SCSO24CAD002134	HECTOR OTERO JR, 554	01/06/2024 12:43:54	CIVIL	401 N WALL ST 29	2501	C1	
SCSO24CAD002139		01/06/2024 13:05:00	SICK/INJURED	950 N MAIN ST	6301	M8	
SCSO24CAD002162	EDWARD HINDERHOFER, 158	01/06/2024 14:17:31	CITIZENS ASSIST	E NOBLE AVE	2501	C1	
SCSO24CAD002175	ANTHONY LEE, 144	01/06/2024 15:06:36	TRAFFIC STOP	706 N MAIN ST	7301	T3	
SCSO24CAD002183	RONNIE MURCHINSON, 225	01/06/2024 15:19:36	RECKLESS DRIVER	824 W NOBLE AVE	2501	R6	
SCSO24CAD002185	EDWARD HINDERHOFER, 158	01/06/2024 15:26:09	TRAFFIC STOP	BATTLEFIELD PKWY	7301	C5	
SCSO24CAD002189	EDWARD HINDERHOFER, 158	01/06/2024 15:53:01	ABANDON VEHICLE	SW 18TH TER	7701	T6	
SCSO24CAD002201	EDWARD HINDERHOFER, 158	01/06/2024 16:16:58	TRAFFIC STOP	2192 W C 48	7301	T1	Z1
SCSO24CAD002208	RONNIE MURCHINSON, 225	01/06/2024 16:43:40	JUVENILE	112 S FLORIDA ST	2501	R6	
SCSO24CAD002209	DANIEL CALHOUN, 203	01/06/2024 16:50:00	INVESTIGATION FOLLOW	250 E MCCOLLUM AVE	3801	R5	Z1
SCSO24CAD002215	ROBERT VACHON, 246	01/06/2024 17:32:31	PHONE COMPLT	1086 W C 48	2501	C1	
SCSO24CAD002221	ROBERT VACHON, 246	01/06/2024 17:46:11	TRAFFIC STOP	125 W BELT AVE	7301	T2	
SCSO24CAD002224	CONOR GARRITY, K115	01/06/2024 17:48:03	TRAFFIC STOP	W SEMINOLE AVE	7301	T3	
SCSO24CAD002257	ROBERT VACHON, 246	01/06/2024 19:20:53	EXTRA PATROL	824 W NOBLE AVE	8901	C4	
SCSO24CAD002278	ROBERT VACHON, 246	01/06/2024 21:03:39	PHONE COMPLT	1969 W C 48	2501	C2	
SCSO24CAD002284	CONOR GARRITY, K115	01/06/2024 21:25:43	TRESPASS LOG	2055 W C 48	4401	C8	
SCSO24CAD002285	ROBERT VACHON, 246	01/06/2024 21:26:19	TRAFFIC STOP	W NOBLE AVE	7301	C5	
SCSO24CAD002314	ROBERT VACHON, 246	01/06/2024 23:33:43	DISTURBANCE-UNK	117 W DADE AVE	3101	C4	
SCSO24CAD002320	ROBERT VACHON, 246	01/07/2024 00:04:25	TRAFFIC STOP	2055 W C 48	5403	R2	A1 SCSO24OFF000120
SCSO24CAD002335	ROBERT VACHON, 246	01/07/2024 02:22:59	EXTRA PATROL	1086 W C 48	8901	C4	
SCSO24CAD002353	DONOVAN REYNOLDS, 176	01/07/2024 05:42:33	ALARM-COMRCL	1451 W C 476	1402	A1	
SCSO24CAD002361	RONNIE MURCHINSON, 225	01/07/2024 07:33:51	TRAFFIC STOP	W BELT AVE	7301	T4	
SCSO24CAD002368	RONNIE MURCHINSON, 225	01/07/2024 08:22:27	ABANDON VEHICLE	SW 18TH WAY	7701	R6	
SCSO24CAD002374	RONNIE MURCHINSON, 225	01/07/2024 08:44:34	PHONE COMPLT	JUMPER DR N	2501	C1	
SCSO24CAD002376	TYLER FROELICH, 194	01/07/2024 08:54:38	SICK/INJURED	3372 CR 526	6301	R1	SCSO24OFF000125
SCSO24CAD002383	RONNIE MURCHINSON, 225	01/07/2024 09:26:57	TRAFFIC STOP	N MAIN ST	7301	T4	
SCSO24CAD002389		01/07/2024 10:13:25	911 HANGUP	205 JUMPER DR N	6301	M8	
SCSO24CAD002390	DANIEL CALHOUN, 203	01/07/2024 10:13:55	FCIC/NCIC HIT	219 E ANDERSON AVE	8801	R2	A4 SCSO24OFF000128
SCSO24CAD002465	DANIEL CALHOUN, 203	01/07/2024 15:08:11	THEFT	2163 W C 48	6809	R2	A2 SCSO24OFF000134
SCSO24CAD002478	DANIEL CALHOUN, 203	01/07/2024 15:59:10	NARCOTICS	2163 W C 48	5404	R2	Z1
SCSO24CAD002485	EDWARD HINDERHOFER, 158	01/07/2024 16:12:18	TRAFFIC STOP	S MAIN ST	7203	T2	A4
SCSO24CAD002505	EDWARD HINDERHOFER, 158	01/07/2024 17:00:25	CIVIL	401 W CENTRAL AVE	2501	R6	
SCSO24CAD002513		01/07/2024 17:24:15	911 MISDIAL	1722 NEBRASKA LOOP	9201	C1	
SCSO24CAD002514	ROBERT VACHON, 246	01/07/2024 17:27:00	CIVIL	S PINE ST	2501	C2	
SCSO24CAD002557	ANTHONY LEE, 144	01/07/2024 19:39:23	FCIC/NCIC HIT	219 E ANDERSON AVE	3801	R2	A1
SCSO24CAD002569	ROBERT VACHON, 246	01/07/2024 20:38:22	ATC -WELFARE CHECK	306 SOUTHLAND AVE	2501	C2	
SCSO24CAD002573	ANTHONY LEE, 144	01/07/2024 20:56:27	FIRE-UNKNOWN	2215 W C 48	3702	M8	
SCSO24CAD002597		01/08/2024 00:18:18	SUSPICIOUS VEH	315 S I-75	2501	C1	
SCSO24CAD002600	ROBERT VACHON, 246	01/08/2024 00:33:56	OBSTRUCTION ON HWY	4628 S C 475	4301	R2	A3 SCSO24OFF000146
SCSO24CAD002603	CONOR GARRITY, K115	01/08/2024 00:50:45	SUSPICIOUS INCIDENT	2055 W C 48	6601	C4	
SCSO24CAD002612		01/08/2024 02:26:40	FCIC/NCIC HIT	219 E ANDERSON AVE	9901	K1	

SCSO24CAD002631	ROBERT VACHON, 246	01/08/2024 04:22:51	FCIC/NCIC HIT	219 E ANDERSON AVE	8801	C12	
SCSO24CAD002660		01/08/2024 08:12:28	SICK/INJURED	215 E MCCOLLUM AVE	6301	M8	
SCSO24CAD002693	PAMELA WARREN, D122	01/08/2024 09:55:30	INFORMATION	250 E MCCOLLUM AVE	6202	C1	
SCSO24CAD002695	PAMELA WARREN, D122	01/08/2024 09:57:09	INFORMATION	250 E MCCOLLUM AVE	6202	C1	
SCSO24CAD002697	PAMELA WARREN, D122	01/08/2024 09:58:19	INFORMATION	250 E MCCOLLUM AVE	6202	C1	
SCSO24CAD002699	PAMELA WARREN, D122	01/08/2024 09:59:05	INFORMATION	250 E MCCOLLUM AVE	6202	C1	
SCSO24CAD002700	PAMELA WARREN, D122	01/08/2024 09:59:57	INFORMATION	250 E MCCOLLUM AVE	6202	C1	
SCSO24CAD002701	PAMELA WARREN, D122	01/08/2024 10:00:51	INFORMATION	250 E MCCOLLUM AVE	6202	C1	
SCSO24CAD002704	CHRISTIAN CALLAWAY, 204	01/08/2024 10:02:34	BURGLARY	S PINE ST	2107	C9	
SCSO24CAD002727	CHRISTIAN CALLAWAY, 204	01/08/2024 11:11:22	SUSPICIOUS INCIDENT	313 ETHEREDGE ST	4401	C1	
SCSO24CAD002733		01/08/2024 11:24:32	INFORMATION	215 E MCCOLLUM AVE	2501	M8	
SCSO24CAD002734	CHRISTIAN CALLAWAY, 204	01/08/2024 11:27:50	INFORMATION	114 W BELT AVE	4401	C1	
SCSO24CAD002739	CHRISTIAN CALLAWAY, 204	01/08/2024 11:44:31	TRESPASSING	2163 W C 48	2501	C1	
SCSO24CAD002754	RONDEZ MOORE, X129	01/08/2024 12:24:22	ESCORT-FUNERAL	114 W NOBLE AVE	3401	C1	
SCSO24CAD002761	RACHEL MALESKE, 234	01/08/2024 12:51:51	CITZ ASST-ESCRT	250 E MCCOLLUM AVE	2501	R6	
SCSO24CAD002772	JEREMY WILLIAMS, D110	01/08/2024 13:05:55	INFORMATION	219 E ANDERSON AVE	8501	R2	SCSO24OFF000156
SCSO24CAD002774	SHAWN DECKARD, B126	01/08/2024 13:07:40	CIVIL-SERV PAPER	112 S FLORIDA ST	2201	C7	
SCSO24CAD002777	STEVEN NEUMANN, 184	01/08/2024 13:14:31	ACCIDENT	514 N MAIN ST	7102	T8	
SCSO24CAD002779	SHAWN DECKARD, B126	01/08/2024 13:17:31	CIVIL-SERV PAPER	2237 W C 48	2201	C7	
SCSO24CAD002788	CHRISTINE PETERS, 187	01/08/2024 13:32:06	SUSPICIOUS PERSON	6927 S BRADLEY ST	6602	C9	
SCSO24CAD002867		01/08/2024 16:05:19	SICK/INJURED	2195 W C 48	6301	M8	
SCSO24CAD002868	LOUIE CORNELIO, 243	01/08/2024 16:08:15	TRAFFIC STOP	N MAIN ST	7301	T4	
SCSO24CAD002908		01/08/2024 17:49:02	SICK/INJURED	609 W NOBLE AVE	6301	M8	
SCSO24CAD002913		01/08/2024 18:17:30	EXTRA PATROL	824 W NOBLE AVE	8901	C4	
SCSO24CAD002916		01/08/2024 18:22:22	REPOSSESSION	116 E BELT AVE	7704	S75	
SCSO24CAD002917		01/08/2024 18:23:59	SICK/INJURED	6233 LOWERY ST	6301	M8	
SCSO24CAD002932		01/08/2024 19:15:01	SICK/INJURED	1104 N MAIN ST	6301	M8	
SCSO24CAD002939	STEVEN NEUMANN, 184	01/08/2024 19:55:52	FCIC/NCIC HIT	219 E ANDERSON AVE	8801	R3	A4
SCSO24CAD002945	CHRISTINE PETERS, 187	01/08/2024 20:12:17	ATC -WELFARE CHECK	1705 NEBRASKA LOOP	2501	C4	
SCSO24CAD002965	CHRISTINE PETERS, 187	01/08/2024 21:12:01	EXTRA PATROL	1333 W C 48	8901	C4	
SCSO24CAD002967		01/08/2024 21:14:56	911 HANGUP	2223 OLD 313	9201	C11	
SCSO24CAD002974	TAYLOR VIEU, 232	01/08/2024 22:00:38	TRAFFIC STOP	181 E C 48	7301	T4	
SCSO24CAD002975	STEVEN NEUMANN, 184	01/08/2024 22:02:52	OBSTRUCTION ON HWY	2055 W C 48	4301	C1	
SCSO24CAD002980	STEVEN NEUMANN, 184	01/08/2024 22:16:31	TRAFFIC STOP	2612 W C 48	7301	T3	
SCSO24CAD002986	STEVEN NEUMANN, 184	01/08/2024 22:42:01	TRAFFIC STOP	N FLORIDA ST	7301	T4	
SCSO24CAD003001	DANIEL FLOYD, 229	01/09/2024 00:35:25	TRAFFIC STOP	W BELT AVE	7301	T3	
SCSO24CAD003006	DANIEL FLOYD, 229	01/09/2024 01:06:14	ALARM-COMRCL	5894 S US 301	1402	C4	
SCSO24CAD003016		01/09/2024 01:42:51	SICK/INJURED	221 N ROSEWOOD ST	6301	M8	
SCSO24CAD003023	JUSTIN WILSON, C141	01/09/2024 03:35:11	SUSPICIOUS VEH	2460 W C 48	6601	C4	
SCSO24CAD003031	CHRISTIAN CALLAWAY, 204	01/09/2024 06:21:08	TRAFFIC STOP	N YORK ST	7301	T3	
SCSO24CAD003037	JOSEPH TRIA, 202	01/09/2024 06:41:34	TRAFFIC STOP	W C 48	7301	T4	
SCSO24CAD003069	CHRISTIAN CALLAWAY, 204	01/09/2024 09:07:36	ATC -WELFARE CHECK	5894 S US 301	2501	C4	
SCSO24CAD003072	KAELIN NEIGER, 211	01/09/2024 09:13:51	INVESTIGATION FOLLOW	2615 W C 48	8801	R6	
SCSO24CAD003085	SHAWN DECKARD, B126	01/09/2024 09:38:52	CIVIL-SERV PAPER	200 JUMPER DR S	2201	C7	
SCSO24CAD003109	CHRISTIAN CALLAWAY, 204	01/09/2024 10:45:59	DISTURBANCE-UNK	110 JUMPER DR N	2501	M8	
SCSO24CAD003125	BRISTY MARSZALEK, 449	01/09/2024 11:00:03	BATTERY	309 W PARKER AVE	4402	R6	
SCSO24CAD003123	AMANDA MARQUES, 245	01/09/2024 11:01:06	ESCORT-FUNERAL	114 W NOBLE AVE	3401	C1	

SCSO24CAD003149	MICHAEL CASSIDY, L22	01/09/2024 12:43:32	SUSPICIOUS PERSON	2195 W C 48	7501	C6	
SCSO24CAD003155	CHRISTIAN CALLAWAY, 204	01/09/2024 13:07:57	SUSPICIOUS PERSON	2163 W C 48	7501	C6	
SCSO24CAD003218	JEREMY WILLIAMS, D110	01/09/2024 15:54:53	INFORMATION	219 E ANDERSON AVE	1803	R2	SCSO24OFF000172
SCSO24CAD003233	CHRISTINE PETERS, 187	01/09/2024 16:51:35	THREATS	306 SOUTHLAND AVE	2501	R6	
SCSO24CAD003270	CHRISTINE PETERS, 187	01/09/2024 19:36:59	EXTRA PATROL	824 W NOBLE AVE	8901	C4	
SCSO24CAD003293	TAYLOR VIEU, 232	01/09/2024 20:48:11	SUSPICIOUS INCIDENT	2055 W C 48	6601	R6	
SCSO24CAD003296	LOUIE CORNELIO, 243	01/09/2024 21:11:48	SUICIDE THREATS	112 S FLORIDA ST	5101	R1	SCSO24OFF000175
SCSO24CAD003333	DANIEL FLOYD, 229	01/10/2024 00:51:22	FCIC/NCIC HIT	219 E ANDERSON AVE	8801	R2	A1 SCSO24OFF000180
SCSO24CAD003343		01/10/2024 02:21:34	911 HANGUP	2110 OLD 313	9201	K1	
SCSO24CAD003347	DANIEL FLOYD, 229	01/10/2024 03:07:10	EXTRA PATROL	1086 W C 48	8901	C4	
SCSO24CAD003357	ERICA HILLMAN, 205	01/10/2024 04:39:43	EXTRA PATROL	1333 W C 48	8901	C4	
SCSO24CAD003375	CHRISTIAN CALLAWAY, 204	01/10/2024 07:23:24	TRAFFIC STOP	W PARKER AVE	7301	T3	
SCSO24CAD003386		01/10/2024 07:39:37	SICK/INJURED	1225 W C 48	6301	M8	
SCSO24CAD003383	CHRISTIAN CALLAWAY, 204	01/10/2024 07:39:37	TRAFFIC STOP	N MAIN ST	7301	T3	
SCSO24CAD003407	CHRISTIAN CALLAWAY, 204	01/10/2024 08:53:09	CIVIL	250 E MCCOLLUM AVE	2201	C1	
SCSO24CAD003431	DANIEL CALHOUN, 203	01/10/2024 10:27:16	SEX OFFENSE	250 E MCCOLLUM AVE	6601	R6	Z1
SCSO24CAD003430	CHRISTINE PETERS, 187	01/10/2024 10:27:31	SUSPICIOUS PERSON	2237 W C 48	6602	R4	
SCSO24CAD003453	CHRISTIAN CALLAWAY, 204	01/10/2024 11:32:09	TRAFFIC STOP	2163 W C 48	7301	T4	
SCSO24CAD003472	CHRISTINE PETERS, 187	01/10/2024 12:29:24	THEFT	2460 W C 48	6808	R1	SCSO24OFF000186
SCSO24CAD003473	DANIEL CALHOUN, 203	01/10/2024 12:31:17	DISTURBANCE DOMESTIC	320 W PARKHILL AVE	1804	R2	A2 SCSO24OFF000185
SCSO24CAD003499	CHRISTIAN CALLAWAY, 204	01/10/2024 13:37:27	DCF/ABUSE REG	218 W FLANNERY AVE	1102	R2	SCSO24OFF000187
SCSO24CAD003513	FAUSTO ROSARIO, X185	01/10/2024 14:20:39	ESCORT-FUNERAL	114 W NOBLE AVE	3401	C1	
SCSO24CAD003517	EDWARD HINDERHOFER, 158	01/10/2024 14:28:09	TRAFFIC STOP	1122 N MAIN ST	7301	T3	
SCSO24CAD003568	CHRISTINE PETERS, 187	01/10/2024 16:26:45	TRANS/PANHANDLE	2163 W C 48	6602	R6	
SCSO24CAD003603	CHRISTINE PETERS, 187	01/10/2024 18:07:03	ASSIST OTHER AGENCY	219 E ANDERSON AVE	6101	R6	
SCSO24CAD003608	CHRISTINE PETERS, 187	01/10/2024 18:19:02	INVESTIGATION FOLLOW	2163 W C 48	6809	R5	
SCSO24CAD003612	CONOR GARRITY, K115	01/10/2024 18:38:48	ACCIDENT	2163 W C 48	7102	T10	
SCSO24CAD003625	ROBERT VACHON, 246	01/10/2024 19:24:50	ASSIST OTHER AGENCY	250 E MCCOLLUM AVE	9101	R1	SCSO24OFF000196
SCSO24CAD003634	CONOR GARRITY, K115	01/10/2024 19:58:53	TRAFFIC STOP	2615 W C 48	7301	T4	
SCSO24CAD003637	CONOR GARRITY, K115	01/10/2024 20:08:41	TRAFFIC STOP	W C 48	7301	T3	
SCSO24CAD003652		01/10/2024 20:56:16	HIT AND RUN	316 N I-75	2501	M6	
SCSO24CAD003689	ANTHONY LEE, 144	01/10/2024 22:18:24	DCF/ABUSE REG	2163 W C 48	6101	C1	
SCSO24CAD003697	KAYLA CRAMER, 208	01/10/2024 22:57:46	DIST-O/W	219 E ANDERSON AVE	1801	R2	A1 SCSO24OFF000201
SCSO24CAD003705	ROBERT VACHON, 246	01/10/2024 23:48:08	FCIC/NCIC HIT	219 E ANDERSON AVE	5403	R5	A1
SCSO24CAD003716	KAYLA CRAMER, 208	01/11/2024 00:48:44	CIVIL	219 E ANDERSON AVE	2201	C7	
SCSO24CAD003719	ROBERT VACHON, 246	01/11/2024 01:22:11	EXTRA PATROL	824 W NOBLE AVE	8901	C4	
SCSO24CAD003833	CHRISTINE PETERS, 187	01/11/2024 10:28:40	INFORMATION	6233 LOWERY ST 153	2501	C1	
SCSO24CAD003856	SHAWN DECKARD, B126	01/11/2024 11:16:24	CIVIL-SERV PAPER	108 W NOBLE AVE	2201	C7	
SCSO24CAD003858	DANIEL CALHOUN, 203	01/11/2024 11:19:13	OBSTRUCTION ON HWY	315 S I-75	2501	C1	Z1
SCSO24CAD003864	SHAWN DECKARD, B126	01/11/2024 11:28:45	CIVIL-SERV PAPER	410 E BELT AVE	2201	C7	
SCSO24CAD003868	CHRISTINE PETERS, 187	01/11/2024 11:32:00	PHONE COMPLT	6233 LOWERY ST	2501	C1	
SCSO24CAD003875	SHAWN DECKARD, B126	01/11/2024 11:39:45	CIVIL-SERV PAPER	715 W NOBLE AVE	2201	C7	
SCSO24CAD003878	DANIEL CALHOUN, 203	01/11/2024 11:42:03	THEFT	1122 N MAIN ST	6808	R1	Z1 SCSO24OFF000210
SCSO24CAD003881	SHAWN DECKARD, B126	01/11/2024 11:46:03	CIVIL-SERV PAPER	6233 LOWERY ST	2201	C7	
SCSO24CAD003882	CHRISTINE PETERS, 187	01/11/2024 11:46:41	SUSPICIOUS PERSON	2163 W C 48	6601	R6	
SCSO24CAD003884		01/11/2024 11:51:32	SICK/INJURED	324 ETHEREDGE ST	6301	M8	
SCSO24CAD003888		01/11/2024 11:57:00	CITIZENS ASSIST	314 S I-75	2501	M6	

SCSO24CAD003900	CHRISTINE PETERS, 187	01/11/2024 12:12:54	PHONE COMPLT	250 E MCCOLLUM AVE	2501	R6	
SCSO24CAD003917		01/11/2024 12:52:34	SICK/INJURED	322 N MAIN ST	6301	M8	
SCSO24CAD003928	CHRISTINE PETERS, 187	01/11/2024 13:14:21	SUSPICIOUS VEH	824 W NOBLE AVE	6603	R6	
SCSO24CAD003953	JARROD MARSHALL, T172	01/11/2024 14:01:08	DISTURBANCE-UNK	121 W BOSTICK AVE	2501	C1	
SCSO24CAD003952	JEREMY WILLIAMS, D110	01/11/2024 14:01:47	INFORMATION	219 E ANDERSON AVE	8501	R2	SCSO24OFF000213
SCSO24CAD003965	DANIEL CALHOUN, 203	01/11/2024 14:26:48	FCIC/NCIC HIT	219 E ANDERSON AVE	8801	R5	D1
SCSO24CAD003997	CHRISTINE PETERS, 187	01/11/2024 15:10:13	CITIZENS ASSIST	2163 LOWERY ST	2501	C1	
SCSO24CAD004007	CHRISTINE PETERS, 187	01/11/2024 15:31:30	CITIZENS ASSIST	2163 W C 48	2501	C4	
SCSO24CAD004013	CHRISTINE PETERS, 187	01/11/2024 15:48:03	SUSPICIOUS VEH	2163 W C 48	6602	R4	
SCSO24CAD004017	FAUSTO ROSARIO, X185	01/11/2024 16:01:33	ACCIDENT	6094 LOWERY ST	3102	T7	
SCSO24CAD004024	CONOR GARRITY, K115	01/11/2024 16:15:14	RECKLESS DRIVER	W C 48	4401	C8	
SCSO24CAD004030	CHRISTINE PETERS, 187	01/11/2024 16:34:02	THEFT	1122 N MAIN ST	6808	R6	
SCSO24CAD004062		01/11/2024 17:52:16	SICK/INJURED	205 JUMPER DR N	6301	M8	
SCSO24CAD004088	WALTER PETERSON, 209	01/11/2024 18:58:06	TRAFFIC STOP	E C 48	7301	T4	
SCSO24CAD004107		01/11/2024 20:18:46	SICK/INJURED	205 JUMPER DR N 30	6301	M8	
SCSO24CAD004164	TAYLOR PREVATT, C166	01/12/2024 00:41:58	EXTRA PATROL	1086 W C 48	8901	C4	
SCSO24CAD004169	CONOR GARRITY, K115	01/12/2024 01:37:01	TRAFFIC STOP	I 75	7301	T1	
SCSO24CAD004186	CORBIN HRADECKY, 249	01/12/2024 05:00:21	HIT AND RUN	2615 W C 48	7102	T7	
SCSO24CAD004207	CORBIN HRADECKY, 249	01/12/2024 07:34:32	EXTRA PATROL	2163 W C 48	8901	C4	
SCSO24CAD004218	CORBIN HRADECKY, 249	01/12/2024 08:18:09	SUSPICIOUS VEH	SW 18TH TER	7701	R1	SCSO24OFF000226
SCSO24CAD004223	CORBIN HRADECKY, 249	01/12/2024 08:31:27	SUSPICIOUS PERSON	2163 W C 48	6602	R6	
SCSO24CAD004235	SHAWN DECKARD, B126	01/12/2024 09:06:53	CIVIL-SERV PAPER	5551 SW 18TH TER	2201	C7	
SCSO24CAD004239	CHRISTOPHER MCPETERS, S55	01/12/2024 09:11:35	SUSPICIOUS INCIDENT	2163 W C 48	6603	C4	
SCSO24CAD004247		01/12/2024 09:28:17	TEST - DO NOT DISP.	215 E MCCOLLUM AVE	9201	C4	
SCSO24CAD004251	CORBIN HRADECKY, 249	01/12/2024 09:32:50	EXTRA PATROL	2163 W C 48	8901	C4	
SCSO24CAD004255		01/12/2024 09:42:05	TEST - DO NOT DISP.	215 E MCCOLLUM AVE	9201	C4	
SCSO24CAD004282	CORBIN HRADECKY, 249	01/12/2024 10:31:24	OBSTRUCTION ON HWY	2163 W C 48	7702	C1	
SCSO24CAD004287	CORBIN HRADECKY, 249	01/12/2024 10:48:49	EXTRA PATROL	824 W NOBLE AVE	8901	C4	
SCSO24CAD004290	CORBIN HRADECKY, 249	01/12/2024 10:51:38	VIN VERIFICATION	220 E MCCOLLUM AVE	7704	C4	
SCSO24CAD004297		01/12/2024 11:02:58	SICK/INJURED	305 E FOUNTAIN ST	6301	M8	
SCSO24CAD004299	SHAWN DECKARD, B126	01/12/2024 11:08:18	CIVIL-SERV PAPER	219 E ANDERSON AVE	2201	C7	
SCSO24CAD004301	RONDEZ MOORE, X129	01/12/2024 11:09:38	ACCIDENT	W C 48	7102	T8	
SCSO24CAD004358		01/12/2024 12:40:28	SICK/INJURED	6124 SW 18TH WAY	6301	M8	
SCSO24CAD004364	CORBIN HRADECKY, 249	01/12/2024 12:51:05	EXTRA PATROL	2163 W C 48	8901	C4	
SCSO24CAD004372	SHAWN DECKARD, B126	01/12/2024 13:24:23	CIVIL-SERV PAPER	6233 LOWERY ST	2201	C7	
SCSO24CAD004376		01/12/2024 13:28:29	ACCIDENT	2163 W C 48	2501	C1	
SCSO24CAD004395	CORBIN HRADECKY, 249	01/12/2024 14:08:16	INVESTIGATION FOLLOW	324 W DADE AVE	3801	R1	
SCSO24CAD004398	JOSEPH TRIA, 202	01/12/2024 14:12:56	CITIZENS ASSIST	250 E MCCOLLUM AVE	2501	R6	
SCSO24CAD004418	KENNETH KOENEN, X501	01/12/2024 14:59:46	ACCIDENT	125 W BELT AVE	7102	T7	
SCSO24CAD004453		01/12/2024 16:32:18	911 HANGUP	423 N FLORIDA ST	6301	M8	
SCSO24CAD004464	JACOB WRIGHT, 250	01/12/2024 16:55:58	ASSIST OTHER AGENCY	423 N FLORIDA ST	2501	M8	
SCSO24CAD004510	JESSE BROOKS, S48	01/12/2024 19:31:46	SUSPICIOUS VEH	421 N WEST ST	1601	C4	
SCSO24CAD004516	JESSE BROOKS, S48	01/12/2024 19:48:10	EXTRA PATROL	824 W NOBLE AVE	5602	C4	
SCSO24CAD004520	JACOB WRIGHT, 250	01/12/2024 20:08:17	SUSPICIOUS VEH	1479 W C 48	6603	C4	Z1
SCSO24CAD004526	LOUIE CORNELIO, 243	01/12/2024 20:37:06	TRAFFIC STOP	W C 48	7301	T4	
SCSO24CAD004528	CHELSEA ELLIS, T219	01/12/2024 20:37:20	SICK/INJURED	706 N MAIN ST	6301	M8	
SCSO24CAD004531		01/12/2024 20:43:32	DISTURBANCE-PHYSICAL	706 N MAIN ST	2501	L1	

SCSO24CAD004537	JOHN ADAMS, C178	01/12/2024 21:11:41	INVESTIGATION FOLLOW	706 N MAIN ST	3102	R6		
SCSO24CAD004554	LOUIE CORNELIO, 243	01/12/2024 22:06:22	TRAFFIC STOP	N MAIN ST	7301	T3		
SCSO24CAD004561	LOUIE CORNELIO, 243	01/12/2024 22:29:19	TRAFFIC STOP	2192 W C 48	7301	T3		
SCSO24CAD004562		01/12/2024 22:53:03	RECKLESS DRIVER	5551 SW 18TH TER	9901	C5		
SCSO24CAD004563	LOUIE CORNELIO, 243	01/12/2024 23:01:15	TRAFFIC STOP	2460 W C 48	7301	T1		
SCSO24CAD004567	DANIEL FLOYD, 229	01/12/2024 23:19:08	TRAFFIC STOP	S FLORIDA ST	7301	T1		
SCSO24CAD004568	MATTHEW REEVES, K104	01/12/2024 23:24:50	ALARM-COMRCL	2217 W C 48	1402	A2		
SCSO24CAD004582		01/13/2024 01:26:51	911 HANGUP	400 W WALKER AVE	9201	C5		
SCSO24CAD004583		01/13/2024 01:29:13	911 HANGUP	400 W WALKER AVE	9201	C5		
SCSO24CAD004584		01/13/2024 01:30:57	911 HANGUP	400 W WALKER AVE	9901	C1		
SCSO24CAD004586	LOUIE CORNELIO, 243	01/13/2024 01:53:52	EXTRA PATROL	1333 W C 48	8901	C4		
SCSO24CAD004600	LOUIE CORNELIO, 243	01/13/2024 03:07:01	ATC -WELFARE CHECK	401 N WALL ST	2501	C5		
SCSO24CAD004606	LOUIE CORNELIO, 243	01/13/2024 03:40:57	TRAFFIC STOP	W C 48	7301	T1		
SCSO24CAD004624	CORBIN HRADECKY, 249	01/13/2024 07:15:10	EXTRA PATROL	2163 W C 48	8901	C4		
SCSO24CAD004636	CORBIN HRADECKY, 249	01/13/2024 08:14:45	EXTRA PATROL	824 W NOBLE AVE	8901	C4		
SCSO24CAD004651	CHRISTOPHER MCPETERS, S55	01/13/2024 08:56:13	TRAFFIC STOP	E NOBLE AVE	7301	R4		
SCSO24CAD004668	CORBIN HRADECKY, 249	01/13/2024 10:38:07	EXTRA PATROL	2163 W C 48	8901	C4		
SCSO24CAD004702	CORBIN HRADECKY, 249	01/13/2024 12:38:14	PHONE COMPLT	220 N FLORIDA ST	2501	R6		
SCSO24CAD004705		01/13/2024 12:45:03	911 HANGUP	219 E CHEROKEE AVE	9201	C4		
SCSO24CAD004709		01/13/2024 12:50:25	911 MISDIAL	6233 LOWERY ST	9201	C1		
SCSO24CAD004726		01/13/2024 14:01:02	INFORMATION	218 W DADE AVE	2501	M8		
SCSO24CAD004740	RONDEZ MOORE, X129	01/13/2024 14:36:43	ACCIDENT	117 W BELT AVE	7102	T7		
SCSO24CAD004748	LOUIE CORNELIO, 243	01/13/2024 14:56:43	TRAFFIC STOP	1858 W C 48	7301	T3		
SCSO24CAD004752	JACOB WRIGHT, 250	01/13/2024 15:04:34	THEFT	128 W DADE AVE	4103	R2	A1	SCSO24OFF000244
SCSO24CAD004770	JOSEPH TRIA, 202	01/13/2024 16:28:47	FCIC/NCIC HIT	200 S JUMPER DR E2	8801	C9		
SCSO24CAD004785	LOUIE CORNELIO, 243	01/13/2024 17:24:13	INFORMATION	250 E MCCOLLUM AVE	2501	C1		
SCSO24CAD004795	DANIEL FLOYD, 229	01/13/2024 18:22:34	TRAFFIC STOP	2615 W C 48	7301	T1		
SCSO24CAD004805		01/13/2024 19:15:39	SICK/INJURED	205 S WEST ST	6301	M8		
SCSO24CAD004851	LOUIE CORNELIO, 243	01/13/2024 22:20:43	TRAFFIC STOP	2055 W C 48	7301	T4		
SCSO24CAD004861	LOUIE CORNELIO, 243	01/13/2024 22:54:34	TRAFFIC STOP	W BELT AVE	7301	T3		
SCSO24CAD004880	LOUIE CORNELIO, 243	01/14/2024 00:04:14	BATTERY	219 E ANDERSON AVE	1803	R2	A1	SCSO24OFF000253
SCSO24CAD004911	CORBIN HRADECKY, 249	01/14/2024 06:09:24	EXTRA PATROL	2163 W C 48	8901	C4		
SCSO24CAD004914	CORBIN HRADECKY, 249	01/14/2024 06:33:13	EXTRA PATROL	824 W NOBLE AVE	8901	C4		
SCSO24CAD004922	CORBIN HRADECKY, 249	01/14/2024 07:00:46	EXTRA PATROL	306 SOUTHLAND AVE	8901	C4		
SCSO24CAD004925	JOSEPH TRIA, 202	01/14/2024 07:30:50	JUVENILE	112 S FLORIDA ST	2501	R6		
SCSO24CAD004939		01/14/2024 08:26:46	SICK/INJURED	6233 LOWERY ST	6301	M8		
SCSO24CAD004960	CORBIN HRADECKY, 249	01/14/2024 09:31:17	SUSPICIOUS VEH	1480 W C 48	6603	R6		
SCSO24CAD004966	CORBIN HRADECKY, 249	01/14/2024 10:15:39	TRAFFIC STOP	1122 N MAIN ST	7301	T3		
SCSO24CAD004985		01/14/2024 11:54:29	SICK/INJURED	728 BOITNOTT LN	6301	M8		
SCSO24CAD004987	CORBIN HRADECKY, 249	01/14/2024 12:00:14	ASSIST OTHER AGENCY	728 BOITNOTT LN	6101	M8		
SCSO24CAD004997	KAELIN NEIGER, 211	01/14/2024 12:42:10	DISTURBANCE-UNK	1963 W C 48	3102	R6		
SCSO24CAD005014	CORBIN HRADECKY, 249	01/14/2024 13:40:11	TRAFFIC STOP	W BELT AVE	7301	T3		
SCSO24CAD005059	LOUIE CORNELIO, 243	01/14/2024 16:49:23	BATTERY	219 E ANDERSON AVE	1801	R2	A1	SCSO24OFF000269
SCSO24CAD005070	STEVEN NEUMANN, 184	01/14/2024 17:20:39	CITIZENS ASSIST	2163 W C 48	2501	R6		
SCSO24CAD005072		01/14/2024 17:23:05	SICK/INJURED	6233 LOWERY ST	6301	M8		
SCSO24CAD005084		01/14/2024 18:03:54	SICK/INJURED	506 W NOBLE AVE 14B	6301	M8		
SCSO24CAD005092		01/14/2024 18:51:43	ATC -WELFARE CHECK	404 E ANDERSON AVE	2501	C4		

SCSO24CAD005099	DAKOTA WILSON, 157	01/14/2024 19:17:36	DISTURBANCE-UNK	5742 HIDEAWAY CIR	9901	Z1	
SCSO24CAD005113	LOUIE CORNELIO, 243	01/14/2024 20:38:08	TRAFFIC STOP	421 W BELT AVE	7301	T3	
SCSO24CAD005116	LOUIE CORNELIO, 243	01/14/2024 20:49:21	TRAFFIC STOP	W NOBLE AVE	7301	T4	
SCSO24CAD005117	JACOB WRIGHT, 250	01/14/2024 20:54:58	INFORMATION	824 W NOBLE AVE	2501	R6	Z1
SCSO24CAD005129	DANIEL FLOYD, 229	01/14/2024 21:29:56	TRAFFIC STOP	125 W BELT AVE	7301	T3	
SCSO24CAD005150	LOUIE CORNELIO, 243	01/14/2024 23:25:24	THEFT	2460 W C 48	2501	C4	
SCSO24CAD005152	TAYLOR VIEU, 232	01/14/2024 23:41:00	PHONE COMPLT	219 E ANDERSON AVE	2501	R6	
SCSO24CAD005154	LOUIE CORNELIO, 243	01/15/2024 00:25:23	TRAFFIC STOP	114 W BELT AVE	7301	T4	
SCSO24CAD005155	LOUIE CORNELIO, 243	01/15/2024 00:28:48	EXTRA PATROL	1086 W C 48	8901	C4	
SCSO24CAD005175	DANIEL CALHOUN, 203	01/15/2024 05:27:04	DECEASED PERSON	2612 W C 48	2802	R1	Z1 SCSO24OFF000273
SCSO24CAD005179	CHRISTIAN CALLAWAY, 204	01/15/2024 05:52:12	INFORMATION	219 E ANDERSON AVE	5702	R1	SCSO24OFF000274
SCSO24CAD005212	CHRISTIAN CALLAWAY, 204	01/15/2024 09:35:12	CIVIL	306 SOUTHLAND AVE	2201	R6	
SCSO24CAD005219	DANIEL CALHOUN, 203	01/15/2024 10:03:39	PHONE COMPLT	250 E MCCOLLUM AVE	2501	R6	Z1
SCSO24CAD005224		01/15/2024 10:21:43	SICK/INJURED	304 E NOBLE AVE	6301	M8	
SCSO24CAD005226	RONNIE MURCHINSON, 225	01/15/2024 10:25:16	TRAFFIC STOP	316 N I-75	7301	T3	
SCSO24CAD005228		01/15/2024 10:30:46	SICK/INJURED	322 N MAIN ST	6301	M8	
SCSO24CAD005244	CHRISTIAN CALLAWAY, 204	01/15/2024 11:38:23	THEFT -IDENTITY	4628 S C 475 M1	4103	R1	SCSO24OFF000279
SCSO24CAD005246	JUSTIN ST CLAIR, 210	01/15/2024 11:47:33	CRIMINAL MISCHIEF	119 E CENTRAL AVE	2701	R1	SCSO24OFF000280
SCSO24CAD005276	DANIEL CALHOUN, 203	01/15/2024 13:03:56	PHONE COMPLT	2612 W C 48	3801	R5	Z1
SCSO24CAD005320	LACEY NORDLE, 162	01/15/2024 15:42:17	FCIC/NCIC HIT	200 JUMPER DR S	8801	C11	
SCSO24CAD005329		01/15/2024 16:02:41	SICK/INJURED	1104 N MAIN ST	6301	M8	
SCSO24CAD005341	LACEY NORDLE, 162	01/15/2024 16:34:07	INFORMATION	200 JUMPER DR S E2	3801	R2	A2
SCSO24CAD005362	LACEY NORDLE, 162	01/15/2024 17:44:05	INFORMATION	219 E ANDERSON AVE	8501	R2	A2 SCSO24OFF000287
SCSO24CAD005372	EDWARD HINDERHOFER, 158	01/15/2024 18:19:09	CITIZENS ASSIST	2055 W C 48	7301	T4	
SCSO24CAD005378	CONOR GARRITY, K115	01/15/2024 18:37:52	EXTRA PATROL	306 SOUTHLAND AVE	8901	C4	
SCSO24CAD005385	WALTER PETERSON, 209	01/15/2024 18:51:38	TRAFFIC STOP	E C 48	7301	T4	
SCSO24CAD005388		01/15/2024 18:55:57	911 HANGUP	2163 W C 48	9201	C11	
SCSO24CAD005389		01/15/2024 18:57:18	SICK/INJURED	164 WILLOW DR	9901	M8	
SCSO24CAD005418		01/15/2024 20:57:52	911 HANGUP	2615 W C 48	9201	C11	
SCSO24CAD005430	WALTER PETERSON, 209	01/15/2024 21:57:21	CITIZENS ASSIST	2224 W C 48	2501	C1	
SCSO24CAD005452	EDWARD HINDERHOFER, 158	01/15/2024 23:34:57	TRAFFIC STOP	314 S I-75	7301	T3	
SCSO24CAD005463	CONOR GARRITY, K115	01/16/2024 01:08:22	EXTRA PATROL	1086 W C 48	8901	C4	
SCSO24CAD005468	CONOR GARRITY, K115	01/16/2024 01:39:50	EXTRA PATROL	1333 W C 48	8901	C4	
SCSO24CAD005475	KAYLA CRAMER, 208	01/16/2024 02:40:08	ALARM-COMRCL	1673 W C 48	1402	A1	
SCSO24CAD005502	CHRISTIAN CALLAWAY, 204	01/16/2024 06:32:13	TRAFFIC STOP	E SEMINOLE AVE	7301	T3	
SCSO24CAD005506	CHRISTIAN CALLAWAY, 204	01/16/2024 07:00:50	TRAFFIC STOP	W BELT AVE	7301	T3	
SCSO24CAD005557	CHRISTIAN CALLAWAY, 204	01/16/2024 09:12:32	TRAFFIC STOP	6233 LOWERY ST	7301	T1	
SCSO24CAD005560	TREY KILLORAN, K198	01/16/2024 09:18:03	INFORMATION	709 N WEST ST	2501	C4	
SCSO24CAD005591		01/16/2024 10:53:11	SICK/INJURED	2163 W C 48	6301	M8	
SCSO24CAD005632	JARROD MARSHALL, T172	01/16/2024 12:22:57	DISTURBANCE-VERBAL	218 W FLANNERY AVE	3101	R6	
SCSO24CAD005645	CHRISTIAN CALLAWAY, 204	01/16/2024 12:47:24	ABANDON VEHICLE	110 JUMPER DR N	2501	R6	
SCSO24CAD005660	CHRISTIAN CALLAWAY, 204	01/16/2024 13:11:19	CITIZENS ASSIST	250 E MCCOLLUM AVE	2501	C1	
SCSO24CAD005670		01/16/2024 13:26:07	SICK/INJURED	5551 SW 18TH TER	6301	M8	
SCSO24CAD005676	CHRISTIAN CALLAWAY, 204	01/16/2024 13:56:04	MENTAL PATIENT	205 JUMPER DR N	2501	R6	
SCSO24CAD005693	ROBERT HANSEN, X133	01/16/2024 14:35:17	TRAFFIC ENFORCEMENT	218 W FLANNERY AVE	2501	C4	
SCSO24CAD005697	JEREMY WILLIAMS, D110	01/16/2024 14:53:28	INFORMATION	219 E ANDERSON AVE	8801	R3	SCSO24OFF000300
SCSO24CAD005703	CHRISTIAN CALLAWAY, 204	01/16/2024 15:19:13	SUSPICIOUS PERSON	2163 W C 48	2501	C4	

SCSO24CAD005756	WALTER PETERSON, 209	01/16/2024 17:35:22	CIVIL-SERV PAPER	219 E ANDERSON AVE	2201	C7	
SCSO24CAD005772	KAYLA CRAMER, 208	01/16/2024 18:55:56	FCIC/NCIC HIT	219 E ANDERSON AVE	8801	C12	A4
SCSO24CAD005773	KAYLA CRAMER, 208	01/16/2024 18:57:11	FCIC/NCIC HIT	219 E ANDERSON AVE	8801	C12	A4
SCSO24CAD005774	KAYLA CRAMER, 208	01/16/2024 18:57:47	FCIC/NCIC HIT	219 E ANDERSON AVE	8801	C12	A4
SCSO24CAD005781	EDWARD HINDERHOFER, 158	01/16/2024 19:10:29	SUSPICIOUS INCIDENT	501 W HUNT AVE	6603	R6	
SCSO24CAD005791	ANTHONY LEE, 144	01/16/2024 19:45:05	BATTERY	219 E ANDERSON AVE	1803	R1	SCSO24OFF000311
SCSO24CAD005815	ANTHONY LEE, 144	01/16/2024 22:06:42	EXTRA PATROL	306 SOUTHLAND AVE	8901	C4	
SCSO24CAD005824	ANTHONY LEE, 144	01/16/2024 22:35:17	FCIC/NCIC HIT	219 E ANDERSON AVE	8801	C12	A4
SCSO24CAD005826	ANTHONY LEE, 144	01/16/2024 22:36:15	FCIC/NCIC HIT	219 E ANDERSON AVE	8801	C12	A4
SCSO24CAD005858		01/17/2024 04:02:16	911 HANGUP	209 W SEMINOLE AVE	9201	C11	
SCSO24CAD005889		01/17/2024 08:00:59	911 HANGUP	2138 KANSAS RD	9201	C5	
SCSO24CAD005890	CHRISTIAN CALLAWAY, 204	01/17/2024 08:11:03	THEFT	2615 W C 48	4402	R6	
SCSO24CAD005898	CORBIN HRADECKY, 249	01/17/2024 08:46:32	TRAFFIC ENFORCEMENT	706 N MAIN ST	8901	C4	
SCSO24CAD005917	CHRISTIAN CALLAWAY, 204	01/17/2024 09:38:37	PHONE COMPLT	6233 LOWERY ST	2501	C1	
SCSO24CAD005916	SHAWN DECKARD, B126	01/17/2024 09:38:57	CIVIL-SERV PAPER	302 W HUNT AVE	2201	C7	
SCSO24CAD005921	JACOB HOLLOWAY, T117	01/17/2024 09:55:05	INFORMATION	706 N MAIN ST	4401	R1	Z1 SCSO24OFF000314
SCSO24CAD005933		01/17/2024 10:32:47	SICK/INJURED	6233 LOWERY ST	6301	M8	
SCSO24CAD005936	CHRISTIAN CALLAWAY, 204	01/17/2024 10:45:13	TRAFFIC STOP	N MAIN ST	7301	T4	
SCSO24CAD005978	JARROD MARSHALL, T172	01/17/2024 12:17:10	INFORMATION	218 W FLANNERY AVE	4401	R1	SCSO24OFF000318
SCSO24CAD005992	CHRISTINE PETERS, 187	01/17/2024 12:57:39	EXTRA PATROL	306 SOUTHLAND AVE	8901	C4	
SCSO24CAD006049	CHRISTIAN CALLAWAY, 204	01/17/2024 15:04:03	ACCIDENT	2163 W C 48	7102	T7	
SCSO24CAD006078	HOLLY ECKSTEIN, D137	01/17/2024 15:58:20	FCIC/NCIC HIT	2257 W C 48	8801	R3	A1
SCSO24CAD006082	SHAWN DECKARD, B126	01/17/2024 16:05:02	CIVIL-SERV PAPER	219 E ANDERSON AVE	2201	C7	
SCSO24CAD006092	JARROD MARSHALL, T172	01/17/2024 16:30:49	INFORMATION	218 W FLANNERY AVE	4402	R6	
SCSO24CAD006126	CHRISTINE PETERS, 187	01/17/2024 18:01:05	DCF/ABUSE REG	519 ETHEREDGE ST	4401	R5	
SCSO24CAD006134	RACHEL MALESKE, 234	01/17/2024 18:16:49	CIVIL-EXPARTE	205 JUMPER DR N 25	5102	C7	Z1 SCSO24OFF000327
SCSO24CAD006137	RONDEZ MOORE, X129	01/17/2024 18:30:08	TRAFFIC STOP	1969 W C 48	7301	T1	
SCSO24CAD006161	DANIEL FLOYD, 229	01/17/2024 19:36:28	TRAFFIC STOP	125 W BELT AVE	7301	T3	
SCSO24CAD006196	STEVEN NEUMANN, 184	01/17/2024 21:10:01	EXTRA PATROL	1333 W C 48	8901	C4	
SCSO24CAD006212	LOUIE CORNELIO, 243	01/17/2024 22:00:40	TRAFFIC STOP	2615 W C 48	7301	T3	
SCSO24CAD006213	STEVEN NEUMANN, 184	01/17/2024 22:01:18	TRAFFIC STOP	W C 48	7301	T3	
SCSO24CAD006218	JACOB WRIGHT, 250	01/17/2024 22:26:30	TRAFFIC STOP	S FLORIDA ST	7301	T3	Z1
SCSO24CAD006250	TAYLOR VIEU, 232	01/18/2024 01:09:08	SUSPICIOUS INCIDENT	W NOBLE AVE	6601	R6	
SCSO24CAD006259		01/18/2024 02:26:04	SICK/INJURED	1104 N MAIN ST	6301	M8	
SCSO24CAD006281	CHRISTIAN CALLAWAY, 204	01/18/2024 06:02:08	BOLO/AREA CHECK	2055 W C 48	6101	C11	
SCSO24CAD006292	CHRISTIAN CALLAWAY, 204	01/18/2024 07:16:31	TRAFFIC STOP	6233 LOWERY ST	7301	T4	
SCSO24CAD006306	CHRISTIAN CALLAWAY, 204	01/18/2024 07:56:29	ACCIDENT W/ INJURIES	272 N I-75	7102	M6	
SCSO24CAD006346	SHAWN DECKARD, B126	01/18/2024 09:56:38	CIVIL-SERV PAPER	5551 SW 18TH TER	2201	C7	
SCSO24CAD006347	SHAWN DECKARD, B126	01/18/2024 10:00:02	CIVIL-SERV PAPER	5551 SW 18TH TER	2201	C7	
SCSO24CAD006392	CHRISTIAN CALLAWAY, 204	01/18/2024 11:57:26	TRAFFIC STOP	N MAIN ST	7301	T3	
SCSO24CAD006400		01/18/2024 12:15:25	SICK/INJURED	506 W NOBLE AVE 9	6301	M8	
SCSO24CAD006404	CHRISTINE PETERS, 187	01/18/2024 12:22:17	SUSPICIOUS VEH	2163 W C 48	7501	C6	
SCSO24CAD006426	RACHEL MALESKE, 234	01/18/2024 13:04:41	CITIZENS ASSIST	2161 W C 48	2501	R6	
SCSO24CAD006427		01/18/2024 13:05:56	SICK/INJURED	205 JUMPER DR S	6301	M8	
SCSO24CAD006441	JEREMY WILLIAMS, D110	01/18/2024 13:46:12	INFORMATION	219 E ANDERSON AVE	8801	R3	SCSO24OFF000340
SCSO24CAD006446	JEREMY WILLIAMS, D110	01/18/2024 13:58:22	INFORMATION	219 E ANDERSON AVE	8801	R3	SCSO24OFF000342
SCSO24CAD006447	SHAWN DECKARD, B126	01/18/2024 14:02:35	CIVIL-SERV PAPER	1868 IOWA DR	2201	C7	

SCSO24CAD006448	SHAWN DECKARD, B126	01/18/2024 14:08:12	CIVIL-SERV PAPER	1876 IOWA DR	2201	C7	
SCSO24CAD006454	SHAWN DECKARD, B126	01/18/2024 14:16:17	CIVIL-SERV PAPER	1698 INDIANA LOOP	2201	C7	
SCSO24CAD006456	DERRICK CANNA, K174	01/18/2024 14:21:43	EXTRA PATROL	306 SOUTHLAND AVE	8901	C4	
SCSO24CAD006501		01/18/2024 16:02:49	TRAFFIC CONTROL	S MAIN ST	7001	C5	
SCSO24CAD006500	RACHEL MALESKE, 234	01/18/2024 16:05:19	CITIZENS ASSIST	250 E MCCOLLUM AVE	2501	C4	
SCSO24CAD006505	CHRISTINE PETERS, 187	01/18/2024 16:17:52	CIVIL	2615 W C 48	4401	R6	
SCSO24CAD006512	LOUIE CORNELIO, 243	01/18/2024 16:39:39	TRAFFIC CONTROL	2055 W C 48	7001	C1	
SCSO24CAD006522	STEVEN NEUMANN, 184	01/18/2024 17:01:54	SUICIDE THREATS	2163 W C 48	5101	R1	SCSO24OFF000345
SCSO24CAD006532	RACHEL MALESKE, 234	01/18/2024 17:31:37	DIST-O/W	220 S YORK ST	3102	R6	
SCSO24CAD006544	RONDEZ MOORE, X129	01/18/2024 18:18:17	FCIC/NCIC HIT	219 E ANDERSON AVE	8801	R3	A4
SCSO24CAD006545		01/18/2024 18:21:22	SICK/INJURED	728 BOITNOTT LN	6301	M8	
SCSO24CAD006569	DANIEL FLOYD, 229	01/18/2024 19:37:36	TRAFFIC STOP	2571 W C 48	7301	T3	
SCSO24CAD006574	CHRISTINE PETERS, 187	01/18/2024 20:18:35	HIT AND RUN	315 S I-75	6101	M6	
SCSO24CAD006592	KATHLEEN LONG, 189	01/18/2024 21:59:01	DISTURBANCE DOMESTIC	200 S JUMPER DR C3	3101	R1	SCSO24OFF000353
SCSO24CAD006614	DANIEL FLOYD, 229	01/19/2024 00:26:26	ACCIDENT	2615 W C 48	7102	T10	
SCSO24CAD006624	DANIEL FLOYD, 229	01/19/2024 01:27:46	ACCIDENT	2615 W C 48	7102	T10	
SCSO24CAD006635	MARISA CUMMINS, 224	01/19/2024 03:17:59	ALARM-COMRCL	2217 W C 48	1402	A1	
SCSO24CAD006643	ERICA HILLMAN, 205	01/19/2024 06:08:08	ALARM-COMRCL	132 BUSHNELL PLZ	1402	A2	
SCSO24CAD006662	TRENT TRACY, D130	01/19/2024 07:49:20	INFORMATION	250 E MCCOLLUM AVE	6201	C1	
SCSO24CAD006680	SHAWN DECKARD, B126	01/19/2024 08:50:00	CIVIL-SERV PAPER	1876 IOWA DR	2201	C7	
SCSO24CAD006681	ADAM GLAYZER, X132	01/19/2024 08:50:11	TRAFFIC ENFORCEMENT	706 N MAIN ST	7001	C1	Z1
SCSO24CAD006710	HECTOR OTERO JR, S54	01/19/2024 09:50:45	PHONE COMPLT	250 E MCCOLLUM AVE	2501	C1	
SCSO24CAD006712	JACOB HOLLOWAY, T117	01/19/2024 09:53:27	INFORMATION	706 N MAIN ST	1702	R2	A1
SCSO24CAD006771	RONNIE MURCHINSON, 225	01/19/2024 12:16:13	ACCIDENT	W C 48	7102	T8	
SCSO24CAD006773	JACOB HOLLOWAY, T117	01/19/2024 12:20:00	INFORMATION	706 N MAIN ST	1702	R2	A1
SCSO24CAD006779		01/19/2024 12:31:00	SICK/INJURED	5551 SW 18TH TER 624W	6301	M8	SCSO24OFF000361
SCSO24CAD006790		01/19/2024 12:49:45	SICK/INJURED	5551 SW 18TH TER	6301	M8	
SCSO24CAD006820	RONNIE MURCHINSON, 225	01/19/2024 13:38:52	CITZ ASST-ESCRT	801 N WEST ST	2501	C1	
SCSO24CAD006827	SHAWN DECKARD, B126	01/19/2024 13:59:14	CIVIL-SERV PAPER	1868 IOWA DR	2201	C7	
SCSO24CAD006830		01/19/2024 14:01:37	911 HANGUP	2223 OLD 313	9201	C11	
SCSO24CAD006834		01/19/2024 14:11:00	REPOSSESSION	2163 W C 48	7704	S75	
SCSO24CAD006835	JACOB HOLLOWAY, T117	01/19/2024 14:14:21	BATTERY	706 N MAIN ST	1801	R2	A2
SCSO24CAD006844	DONALD FENDER JR, D106	01/19/2024 14:27:35	INFORMATION	706 N MAIN ST	2501	R5	SCSO24OFF000364
SCSO24CAD006849	RONNIE MURCHINSON, 225	01/19/2024 14:48:29	SICK/INJURED	205 JUMPER DR N	6301	M8	
SCSO24CAD006863	SHAWN DECKARD, B126	01/19/2024 15:17:54	CIVIL-SERV PAPER	5551 SW 18TH TER	2201	C7	
SCSO24CAD006869	EDWARD HINDERHOFER, 158	01/19/2024 15:27:51	JUVENILE	250 E MCCOLLUM AVE	1102	R1	X1
SCSO24CAD006882	RONNIE MURCHINSON, 225	01/19/2024 16:00:56	DCF/ABUSE REG	200 S JUMPER DR C3	2501	R5	SCSO24OFF000366
SCSO24CAD006896	HECTOR OTERO JR, S54	01/19/2024 16:34:09	SUSPICIOUS PERSON	841 E C 48	6601	C4	
SCSO24CAD006929		01/19/2024 18:21:05	ACCIDENT	1104 N MAIN ST	2501	M6	
SCSO24CAD006936	ROBERT VACHON, 246	01/19/2024 18:33:09	CITZ ASST-ESCRT	200 S JUMPER DR C3	2501	C1	
SCSO24CAD006937	EDWARD HINDERHOFER, 158	01/19/2024 18:36:51	RECKLESS DRIVER	E C 48	7203	C11	
SCSO24CAD006956	ROBERT VACHON, 246	01/19/2024 19:26:16	EXTRA PATROL	306 SOUTHLAND AVE	8901	C4	
SCSO24CAD006969	CHELSEA ELLIS, T219	01/19/2024 19:44:58	DISTURBANCE-PHYSICAL	706 N MAIN ST	3102	R1	SCSO24OFF000369
SCSO24CAD006998		01/19/2024 20:59:34	SICK/INJURED	401 N WALL ST	6301	M8	
SCSO24CAD007034		01/19/2024 23:33:57	RECKLESS DRIVER	841 E C 48	2501	C5	
SCSO24CAD007057	CONOR GARRITY, K115	01/20/2024 01:51:16	EXTRA PATROL	306 SOUTHLAND AVE	8901	C4	
SCSO24CAD007080	HECTOR OTERO JR, S54	01/20/2024 05:44:34	TRAFFIC STOP	S MAIN ST	7301	T4	

SCSO24CAD007081	RONNIE MURCHINSON, 225	01/20/2024 06:22:55	ALARM-COMRCL	122 JUMPER DR N	1402	A1	
SCSO24CAD007166	RONNIE MURCHINSON, 225	01/20/2024 11:38:04	TRAFFIC STOP	2192 W C 48	7301	T3	
SCSO24CAD007189	HECTOR OTERO JR, S54	01/20/2024 12:56:34	TRAFFIC STOP	E C 48	7301	T4	
SCSO24CAD007190		01/20/2024 12:56:56	RECKLESS DRIVER	315 N I-75	2501	M6	
SCSO24CAD007198		01/20/2024 13:19:54	911 MISDIAL	2163 W C 48	9201	C4	
SCSO24CAD007224		01/20/2024 14:42:44	SICK/INJURED	5551 SW 18TH TER	6301	M8	
SCSO24CAD007226		01/20/2024 14:53:52	SICK/INJURED	6233 LOWERY ST 402	6301	M8	
SCSO24CAD007267	ERICA HILLMAN, 205	01/20/2024 16:36:26	SICK/INJURED	303 W COLLINS AVE	6301	M8	
SCSO24CAD007278	ROBERT VACHON, 246	01/20/2024 17:12:57	DISTURBANCE DOMESTIC	5771 CAPE COD CIR	1102	R2	A2 SCSO24OFF000388
SCSO24CAD007280	EDWARD HINDERHOFER, 158	01/20/2024 17:30:00	INFORMATION	706 N MAIN ST	3801	R6	
SCSO24CAD007286	ANTHONY LEE, 144	01/20/2024 17:53:45	SICK/INJURED	1969 W C 48	6301	M8	
SCSO24CAD007292	LACEY NORDLE, 162	01/20/2024 18:18:53	BATTERY	219 E ANDERSON AVE	1802	R3	A1 SCSO24OFF000392
SCSO24CAD007309		01/20/2024 19:11:22	SICK/INJURED	200 JUMPER DR S	6301	M8	
SCSO24CAD007312		01/20/2024 19:15:49	911 HANGUP	308 N HIGHLAND ST	9201	C11	
SCSO24CAD007313	ROBERT VACHON, 246	01/20/2024 19:17:12	RECOVERED PROPERTY	250 E MCCOLLUM AVE	5702	R1	SCSO24OFF000393
SCSO24CAD007359	ROBERT VACHON, 246	01/20/2024 21:56:41	EXTRA PATROL	2163 W C 48	8901	C4	
SCSO24CAD007363	ANTHONY LEE, 144	01/20/2024 22:27:39	RECKLESS DRIVER	S MAIN ST	6603	C4	
SCSO24CAD007390	WALTER PETERSON, 209	01/21/2024 00:30:14	TRAFFIC STOP	SOUTHLAND AVE	7301	T3	
SCSO24CAD007402	ROBERT VACHON, 246	01/21/2024 01:34:14	FIRE-UNKNOWN	2163 W C 48	2501	M6	
SCSO24CAD007407	ROBERT VACHON, 246	01/21/2024 02:07:24	SUSPICIOUS VEH	824 W NOBLE AVE	6603	C4	
SCSO24CAD007436	RONNIE MURCHINSON, 225	01/21/2024 07:51:52	ALARM-COMRCL	1673 W C 48	1402	A1	
SCSO24CAD007440		01/21/2024 08:09:34	SICK/INJURED	322 N ADAMS ST	6301	M8	
SCSO24CAD007453	RONNIE MURCHINSON, 225	01/21/2024 09:04:47	ALARM-COMRCL	212 N MAIN ST	1402	A2	
SCSO24CAD007472		01/21/2024 10:56:45	SICK/INJURED	723 BOITNOTT LN	6301	M8	
SCSO24CAD007484	RONNIE MURCHINSON, 225	01/21/2024 11:30:59	INFORMATION	250 E MCCOLLUM AVE	2501	C1	
SCSO24CAD007488	EAGLE ONE, E01	01/21/2024 11:34:58	INFORMATION	250 E MCCOLLUM AVE	4402	H1	
SCSO24CAD007505	RONNIE MURCHINSON, 225	01/21/2024 12:27:45	INFORMATION	250 E MCCOLLUM AVE	4402	C1	
SCSO24CAD007514		01/21/2024 12:46:27	SICK/INJURED	5551 SW 18TH TER	6301	M8	
SCSO24CAD007520	RONNIE MURCHINSON, 225	01/21/2024 13:15:19	INFORMATION	250 E MCCOLLUM AVE	2501	C1	
SCSO24CAD007549	RONNIE MURCHINSON, 225	01/21/2024 15:29:56	ALARM-COMRCL	2452 CR 526E	1402	A1	
SCSO24CAD007565	RONNIE MURCHINSON, 225	01/21/2024 16:33:06	ACCIDENT	2163 W C 48	7102	T7	
SCSO24CAD007571	ANTHONY LEE, 144	01/21/2024 17:09:51	BATTERY	250 E MCCOLLUM AVE	1803	R6	
SCSO24CAD007575	KALA GARRITY, A90	01/21/2024 17:21:22	SEX OFFENSE	250 E MCCOLLUM AVE	6201	R1	SCSO24OFF000404
SCSO24CAD007579	LACEY NORDLE, 162	01/21/2024 17:39:59	TRAFFIC STOP	N MARKET ST	7301	T4	
SCSO24CAD007599	ANTHONY LEE, 144	01/21/2024 18:56:29	CIVIL	311 N WEST ST	6601	C4	
SCSO24CAD007647		01/21/2024 22:54:18	911 HANGUP	2223 OLD 313	9201	R6	
SCSO24CAD007678	ROBERT VACHON, 246	01/22/2024 02:03:36	EXTRA PATROL	824 W NOBLE AVE	8901	C4	
SCSO24CAD007680	ROBERT VACHON, 246	01/22/2024 02:40:47	EXTRA PATROL	1086 W C 48	8901	C4	
SCSO24CAD007685	TAYLOR VIEU, 232	01/22/2024 03:39:34	SUSPICIOUS VEH	125 W BELT AVE	6603	R6	
SCSO24CAD007703	CORBIN HRADECKY, 249	01/22/2024 06:36:06	TRAFFIC CONTROL	S MAIN ST	7001	M6	
SCSO24CAD007705	CHRISTOPHER MCPETERS, S55	01/22/2024 06:50:56	PHONE COMPLT	S MAIN ST	2501	C1	
SCSO24CAD007730	CORBIN HRADECKY, 249	01/22/2024 08:16:12	TRAFFIC ENFORCEMENT	706 N MAIN ST	7001	C1	
SCSO24CAD007739	RONDEZ MOORE, X129	01/22/2024 08:41:02	ESCORT-FUNERAL	114 W NOBLE AVE	3401	C1	
SCSO24CAD007741	CORBIN HRADECKY, 249	01/22/2024 08:52:18	TRAFFIC STOP	706 N MAIN ST	7301	T3	
SCSO24CAD007754	CORBIN HRADECKY, 249	01/22/2024 09:19:27	SUSPICIOUS VEH	2055 W C 48	6603	R6	
SCSO24CAD007770		01/22/2024 10:02:33	911 HANGUP	2223 OLD 313	9201	C5	
SCSO24CAD007803		01/22/2024 11:08:42	REPOSSESSION	207 E SEMINOLE AVE	7704	S75	

SCSO24CAD007807	CHRISTIAN CALLAWAY, 204	01/22/2024 11:31:27	SUSPICIOUS VEH	2301 W C 48	2501	C1
SCSO24CAD007815	SHAWN DECKARD, B126	01/22/2024 11:59:00	CIVIL-SERV PAPER	5551 SW 18TH TER	2201	C7
SCSO24CAD007828	SHAWN DECKARD, B126	01/22/2024 12:26:12	CIVIL-SERV PAPER	1704 NEBRASKA LOOP	2201	C7
SCSO24CAD007852	CHRISTINE PETERS, 187	01/22/2024 13:16:07	THEFT	2241 W C 48	4401	R6
SCSO24CAD007861	CHRISTIAN CALLAWAY, 204	01/22/2024 13:34:03	VIN VERIFICATION	250 E MCCOLLUM AVE	7704	C1
SCSO24CAD007863	CHELSEA ELLIS, T219	01/22/2024 13:37:00	INFORMATION	706 N MAIN ST	2501	R6
SCSO24CAD007893		01/22/2024 14:37:54	911 HANGUP	728 BOITNOTT LN	9201	C5