AGENDA BUSHNELL CITY COUNCIL REGULAR CITY COUNCIL MEETING 117 EAST JOE P. STRICKLAND, JR. AVENUE JUNE 3, 2024 6:00 P.M.

CALL MEETING TO ORDER INVOCATION PLEDGE OF ALLEGIANCE WELCOME ATTENDANCE ROLL CALL

CONSENT AGENDA

- 1. APPROVAL OF THE MINUTES FROM THE REGULAR CITY COUNCIL MEETING HELD ON MAY 6, 2024.
- 2. APPROVAL OF THE FINANCIAL REPORTS.

<u>CITIZEN'S FORUM (LIMITED TO 3 MINUTES PER PERSON)</u>

NEW BUSINESS

- SECOND AND FINAL READING OF ORDINANCE 2024-25, AN ORDINANCE OF THE CITY OF BUSHNELL, FLORIDA, ALLOWING AND AUTHORIZING THE OPERATION OF GOLF CARTS ON CERTAIN DESIGNATED CITY OF BUSHNELL MAINTAINED STREETS AND ROADS; PROVIDING DEFINITIONS; REGULATING THE USE OF GOLF CARTS UPON SUCH CITY STREETS AND ROADS; REGULATING PARKING OF GOLF CARTS; PROVIDING FOR CONFLICT OF LAW; PROVIDING FOR SEVERABILITY; AND PROVIDING FOR AN EFFECTIVE DATE.
- 2. SECOND AND FINAL READING OF ORDINANCE 2024-30, AN ORDINANCE OF THE CITY OF BUSHNELL, FLORIDA, PROVIDING FOR A SMALL-SCALE COMPREHENSIVE PLAN AMENDMENT DESIGNATING CERTAIN REAL PROPERTY ANNEXED INTO THE CITY AS MFHD, MULTI-FAMILY HIGH DENSITY RESIDENTIAL, ON THE FUTURE LAND USE MAP; AND PROVIDING AN EFFECTIVE DATE. PARCEL: N15A070 OWNERS: JESSICA MITCHELL AND JOHN MITCHELL JR.
- 3. SECOND AND FINAL READING OF ORDINANCE 2024-31, AN ORDINANCE OF THE CITY OF BUSHNELL, FLORIDA, DESIGNATING CERTAIN REAL PROPERTY ANNEXED INTO THE CITY AS A RMF-15, MULTIPLE FAMILY HIGH DENSITY RESIDENTIAL, ZONING DISTRICT; AND PROVIDING AN EFFECTIVE DATE. PARCEL: N15A070 OWNERS: JESSICA MITCHELL AND JOHN MITCHELL JR.

- 4. FIRST READING OF ORDINANCE 2024-32, AN ORDINANCE OF THE CITY OF BUSHNELL, FLORIDA, PROVIDING FOR A SMALL-SCALE COMPREHENSIVE PLAN AMENDMENT DESIGNATING CERTAIN REAL PROPERTY ANNEXED INTO THE CITY AS G-COMM, GENERAL COMMERCIAL, ON THE FUTURE LAND USE MAP; AND PROVIDING AN EFFECTIVE DATE. PARCEL: N07A010 OWNER: HSW ASSOCIATES, INC.
- 5. FIRST READING OF ORDINANCE 2024-33, AN ORDINANCE OF THE CITY OF BUSHNELL, FLORIDA, DESIGNATING CERTAIN REAL PROPERTY ANNEXED INTO THE CITY AS A C-3, GENERAL BUSINESS ARTERIAL, ZONING DISTRICT; AND PROVIDING AN EFFECTIVE DATE. PARCEL: N07A010 OWNER: HSW ASSOCIATES, INC.
- 6. FIRST READING OF ORDINANCE 2024-34, AN ORDINANCE OF THE CITY OF BUSHNELL, FLORIDA, PROVIDING FOR A SMALL-SCALE COMPREHENSIVE PLAN AMENDMENT DESIGNATING CERTAIN REAL PROPERTY ANNEXED INTO THE CITY AS MFHD, MULTI-FAMILY HIGH DENSITY RESIDENTIAL, ON THE FUTURE LAND USE MAP; AND PROVIDING AN EFFECTIVE DATE. PARCEL: N04-072 OWNER: KATHRYN VICCHIULLO SEUFERT
- 7. FIRST READING OF ORDINANCE 2024-35, AN ORDINANCE OF THE CITY OF BUSHNELL, FLORIDA, DESIGNATING CERTAIN REAL PROPERTY ANNEXED INTO THE CITY AS A RMF-15, MULTIPLE FAMILY HIGH DENSITY RESIDENTIAL, ZONING DISTRICT; AND PROVIDING AN EFFECTIVE DATE. PARCEL: N04-072 OWNER: KATHRYN VICCHIULLO SEUFERT
- 8. FIRST READING OF ORDINANCE 2024-36, AN ORDINANCE OF THE CITY OF BUSHNELL, FLORIDA, ANNEXING CERTAIN REAL PROPERTY INTO THE CORPORATE LIMITS OF THE CITY BY VOLUNTARY ANNEXATION, REDEFINING THE BOUNDARIES OF THE CITY TO INCLUDE SUCH LANDS, AND PROVIDING AN EFFECTIVE DATE. PARCEL: N04-022 OWNER: JAMES & CHARLOTTE HENDERSON CO-TRUSTEES OF THE HENDERSON LIVING TRUST
- 9. FIRST READING OF ORDINANCE 2024-37, AN ORDINANCE OF THE CITY OF BUSHNELL, FLORIDA, PROVIDING FOR A SMALL-SCALE COMPREHENSIVE PLAN AMENDMENT DESIGNATING CERTAIN REAL PROPERTY ANNEXED INTO THE CITY AS G-COMM, GENERAL COMMERCIAL, ON THE FUTURE LAND USE MAP; AND PROVIDING AN EFFECTIVE DATE. PARCEL: N04-022 OWNER: JAMES & CHARLOTTE HENDERSON CO-TRUSTEES OF THE HENDERSON LIVING TRUST
- 10. FIRST READING OF ORDINANCE 2024-38, AN ORDINANCE OF THE CITY OF BUSHNELL, FLORIDA, DESIGNATING CERTAIN REAL PROPERTY ANNEXED INTO THE CITY AS A C-2, GENERAL COMMERCIAL, ZONING DISTRICT; AND PROVIDING AN EFFECTIVE DATE. PARCEL: N04-022 OWNER: JAMES & CHARLOTTE HENDERSON CO-TRUSTEES OF THE HENDERSON LIVING TRUST

- 11. FIRST READING OF ORDINANCE 2024-39, AN ORDINANCE OF THE CITY OF BUSHNELL, FLORIDA, REPEALING CITY OF BUSHNELL ORDINANCE NUMBER 1975-114 REGULATING THE MAINTENANCE, KEEPING, OR HARBORING OF DOGS; PROVIDING FOR SEVERABILITY; AND PROVIDING AN EFFECTIVE DATE.
- 12. REQUEST FOR APPROVAL OF THE INTERLOCAL SERVICE BOUNDARY AGREEMENT BETWEEN THE CITY OF BUSHNELL AND THE CITY OF WEBSTER.
- 13. REQUEST FOR APPROVAL OF CR 313 BETWEEN CR 48 TO JUST NORTH OF FIRE STATION 22 DRIVEWAY AGREEMENT BETWEEN THE CITY OF BUSHNELL AND SUMTER COUNTY.
- 14. AMENDING AND UPDATING THE DRESS CODE INCLUDED IN THE CITY OF BUSHNELL PERSONNEL POLICY.
- 15. APPROVAL OF THE 2024 FALL FESTIVAL PARADE ROUTE.

INFORMATION

1. COUNCILWOMAN MARGE THIES – CITY OF BUSHNELL RECREATION ADVISORY COMMITTEE UPDATE.

CORRESPONDENCE

CITY CLERK REPORT AND REQUEST – CHRISTINA DIXON

1. CITY ELECTION & QUALIFYING INFORMATION- CITY COUNCIL QUALIFICATION PERIOD FOR SEATS 2, 4 AND THE CITY CLERK WILL BE 12:00 NOON ON JUNE 10, 2024 AND ENDS AT 12:00 NOON ON JUNE 14, 2024.

CITY MANAGER/DIRECTOR OF PUBLIC WORKS REPORT AND REQUEST- MIKE EASTBURN

CITY ATTORNEY REPORT AND REQUEST - FELIX ADAMS

STAFF REPORT AND REQUEST:

CUSTOMER SERVICE AND INFORMATION SYSTEMS DIRECTOR - CHRISTINA SIMMONS

DIRECTOR OF ZONING & CODE COMPLIANCE - KRISTIN GREEN

1. NEXT BACE MEETING TO BE HELD ON TUESDAY, JUNE 11, 2024 AT 5:30 P.M.

ASSISTANT CITY MANAGER/GRANT ADMINISTRATOR – MORGAN WILSON

ELECTRIC UTILITY DIRECTOR- RONALD STRICKLAND

FINANCE DIRECTOR – SHELLEY RAGAN

HUMAN RESOURCES DIRECTOR – RICARDO LAFONT

SUMTER COUNTY SHERIFF'S DEPARTMENT - LT. MICHAEL CASSIDY

CITY COUNCIL COMMENTS AND INFORMATION

DEPARTMENT REPORTS


ADJOURN REGULAR CITY COUNCIL MEETING

If any person decides to appeal any decision of the City Council, with respect to any matter considered at such meeting or hearing, he or she will need a record of such proceeding, and that, for such purpose, he or she may need to ensure that a verbatim record of the proceedings is made, which record includes the testimony and evidence upon which the appeal is to be based. Fla. Stat. Sec.

BUSHNELL CITY COUNCIL

REGULAR CITY COUNCIL MEETING JUNE 3, 2024 6:00 P.M.

COUNCIL CHAMBERS 117 E. JOE P. STRICKLAND, JR. AVENUE



CONSENT AGENDA

ITEM # 1

APPROVAL OF THE MINUTES FROM THE REGULAR CITY COUNCIL MEETING HELD ON MAY 6, 2024.

MINUTES BUSHNELL CITY COUNCIL REGULAR CITY COUNCIL MEETING 117 EAST JOE P. STRICKLAND, JR. AVENUE MAY 6, 2024 6:00 P.M.

Mayor Simmons called the Meeting to order at 6:00 P.M. followed by the Invocation and The Pledge of Allegiance. Mayor Simmons welcomed all present and explained the manner in which to be heard during the meeting.

ROLL CALL	PRESENT:	Mayor Jessie Simmons Jr. Councilwoman Karen Davis Councilman Dale Swain Councilwoman Marge Thies (Absent) Councilman Dale Barnes
ALSO PRESENT:		Mike Eastburn, City Manager/Director of Public Works Morgan Wilson, Assistant City Manager/Grant Administrator Felix Adams, City Attorney Christina Dixon, City Clerk Lt. Michael Cassidy, Sumter County Sheriff's Office Kristin Green, Director of Zoning & Code Compliance Christina Simmons, Customer Service/Information Systems Director Ricardo Lafont, HR Director Ronald Strickland, Electric Director

Mayor Simmons asked City Clerk, Christina Dixon to read the agenda items.

CONSENT AGENDA

- 1. APPROVAL OF THE MINUTES FROM THE REGULAR CITY COUNCIL MEETING HELD ON APRIL 1, 2024.
- 2. APPROVAL OF THE FINANCIAL REPORTS.
- 3. APPROVAL TO PIGGY-BACK BID WITH SUMTER COUNTY FOR REPAIR AND MAINTENANCE OF TRAFFIC SIGNAL DEVICES AGREEMENT.

Motion made by Councilman Barnes, and seconded by Councilman Swain, to approve the Consent Agenda. Motion carried 4/0.

<u>CITIZEN'S FORUM (LIMITED TO 3 MINUTES PER PERSON)</u>

Brother Steven Gerard, Discussion Subject:

• Request for a Resolution in support of a Declaration of a Safe Personhood City

Kristin Nelson, 2928 Tangerine Court Leesburg FL Discussion Subject:

• Pro-Life Speaker & Bible Reading

Debra Butterfield, 717 Rosella Pl The Villages Discussion Subject:

• Introduction- Sumter County Commissioner District 1 Candidate

Councilman Swain Discussion Subject:

- Speeding at the Kenny Dixon Sports Complex
- Recommendation to put in speed bumps at the Kenny Dixon Sports Complex

Clay Guess Discussion Subject:

• In support of the Strickland Family special permit on 315 West Central Ave. to allow for a 5th wheel travel trailer

Skip Anderson, Blueberry Hill Resident Discussion Subject:

• Appreciate the consideration of the golf cart usage Ordinance 2024-25

Cindy Brown Discussion Subject:

• Introduction- Community Relations Representative for Congressman Daniel Webster

PRESENTATION

1. PRESENTATION BY HELEN PAINTER, PURVIS, GRAY & CO. – FY2022-2023 FINANCIAL AUDIT REPORT. Helen Painter & Kathryn Eno- Purvis, Gray & Co. Discussion Subject:

- September 30, 2023 Annual Financial Audit Report for the City of Bushnell. Ms. Eno stated that the Independent Auditors Report shows an unmodified opinion.
- Governmental Auditing Standards Report accesses internal controls such as utilities, payroll, and any accounts payable transactions. Ms. Eno stated that there was a management letter comment this year for improvement: Segregation of duties
- Management letter requires that the auditors look at the financial health of the City (The City of Bushnell is healthy no comments to report)
- Investment letter (The City of Bushnell met the state statutory requirements)
- Governance Letter reports estimates and investments (No comments to report)
- Interfund borrowing between the Electric, Water, and Sewer funds (Comment went away)
- Financial health of the Wastewater Fund improved (Comment went away)
- Highlights of the Audit include: City's development and growth, increase in franchise fees & sales taxes, FRDAP Grant did not happen this year resulting in less expenses and a healthier General Fund, Utility Funds in better shape due to the less gas expenses, large CRC increases, aid to construction increases, higher capital contributions with road paving
- Ms. Eno stated the City of Bushnell is incredibly healthy, and thanked staff for their excellent cooperation completing the Audit

Motion made by Councilman Barnes, and seconded by Vice-Mayor Davis, to approve the Financial Audit Report as presented. Motion carried 4/0.

Motion made by Councilman Barnes, and seconded by Councilman Swain, to read New Business Items 1-8 by title only. Motion carried 4/0.

NEW BUSINESS

1. SECOND AND FINAL READING OF ORDINANCE 2024-25, AN ORDINANCE OF THE CITY OF BUSHNELL, FLORIDA, ALLOWING AND AUTHORIZING THE OPERATION OF GOLF CARTS AND UTILITY TERRAIN VEHICLES ON CERTAIN DESIGNATED CITY OF BUSHNELL MAINTAINED STREETS AND ROADS; PROVIDING DEFINITIONS; REGULATING THE USE OF GOLF CARTS AND UTILITY TERRAIN VEHICLES UPON SUCH CITY STREETS AND ROADS; REGULATING PARKING OF GOLF CARTS AND UTILITY TERRAIN VEHICLES; PROVIDING FOR CONFLICT OF LAW; PROVIDING FOR SEVERABILITY; AND PROVIDING FOR AN EFFECTIVE DATE. Motion made by Councilman Barnes, and seconded by Councilman Swain, to pass Ordinance 2024-25 on the second and final reading.

Motion made by Councilman Barnes, and seconded by Vice-Mayor Davis, to amend Ordinance 204-25 to strike Utility Terrain Vehicles from the Ordinance. Roll call vote on the motion to amend Ordinance 2024-25: Mayor Simmons Yea, Councilman Barnes Yea, Vice-Mayor Davis Yea, Councilman Swain Yea. Motion carried 4/0.

Roll call vote to pass Ordinance 2024-25 as amended: Mayor Simmons Yea, Councilman Barnes Yea, Vice-Mayor Davis Yea, Councilman Swain Yea. Motion carried 4/0.

2. SECOND AND FINAL READING OF ORDINANCE 2024-26, AN ORDINANCE OF THE CITY OF BUSHNELL, FLORIDA, AMENDING THE CITY'S COMPREHENSIVE PLAN; ADDING AND ADOPTING A PRIVATE PROPERTY RIGHTS ELEMENT; DIRECTING THE CITY CLERK TO PROVIDE CERTIFIED COPIES OF THE ORDINANCE AFTER APPROVAL TO THE FLORIDA DEPARTMENT OF ECONOMIC OPPORTUNITY AND REVIEWING AGENCIES PURSUANT TO CHAPTER 163, FLORIDA STATUTES; PROVING FOR CONFLICTS; PROVIDING FOR SEVERABILITY; AND PROVIDING AN EFFECTIVE DATE.

Motion made by Vice-Mayor Davis, and seconded by Councilman Barnes, to pass Ordinance 2024-26 on the second and final reading. Roll call vote: Mayor Simmons Yea, Councilman Barnes Yea, Vice-Mayor Davis Yea, Councilman Swain Yea. Motion carried 4/0.

3. SECOND AND FINAL READING OF ORDINANCE 2024-27, AN ORDINANCE OF THE CITY OF BUSHNELL, FLORIDA, ANNEXING CERTAIN REAL PROPERTY INTO THE CORPORATE LIMITS OF THE CITY BY VOLUNTARY ANNEXATION; REDEFINING THE BOUNDARIES OF THE CITY TO INCLUDE SUCH LANDS; AND PROVIDING AN EFFECTIVE DATE. PARCEL: J24B002 OWNER: SUMTER COUNTY SCHOOL BOARD.

Motion made by Councilman Swain, and seconded by Councilman Barnes, to pass Ordinance 2024-27 on the second and final reading. Roll call vote: Mayor Simmons Yea, Councilman Barnes Yea, Vice-Mayor Davis Yea, Councilman Swain Yea. Motion carried 4/0.

4. SECOND AND FINAL READING OF ORDINANCE 2024-28, AN ORDINANCE OF THE CITY OF BUSHNELL, FLORIDA, PROVIDING FOR A SMALL-SCALE COMPREHENSIVE PLAN AMENDMENT DESIGNATING CERTAIN REAL PROPERTY ANNEXED INTO THE CITY AS P, PUBLIC, ON THE FUTURE LAND USE MAP; AND PROVIDING AN EFFECTIVE DATE. PARCEL: J24B002 OWNER: SUMTER COUNTY SCHOOL BOARD Motion made by Councilman Barnes, and seconded by Vice-Mayor Davis, to pass Ordinance 2024-28 on the second and final reading. Roll call vote: Mayor Simmons Yea, Councilman Barnes Yea, Vice-Mayor Davis Yea, Councilman Swain Yea. Motion carried 4/0.

5. SECOND AND FINAL READING OF ORDINANCE 2024-29, AN ORDINANCE OF THE CITY OF BUSHNELL, FLORIDA, DESIGNATING CERTAIN REAL PROPERTY ANNEXED INTO THE CITY AS A CFD, COMMUNITY FACILITIES, ZONING DISTRICT; AND PROVIDING AN EFFECTIVE DATE. PARCEL: J24B002 OWNER: SUMTER COUNTY SCHOOL BOARD

Motion made by Vice-Mayor Davis, and seconded by Councilman Barnes, to pass Ordinance 2024-29 on the second and final reading. Roll call vote: Mayor Simmons Yea, Councilman Barnes Yea, Vice-Mayor Davis Yea, Councilman Swain Yea. Motion carried 4/0.

6. FIRST READING OF ORDINANCE 2024-30, AN ORDINANCE OF THE CITY OF BUSHNELL, FLORIDA, PROVIDING FOR A SMALL-SCALE COMPREHENSIVE PLAN AMENDMENT DESIGNATING CERTAIN REAL PROPERTY ANNEXED INTO THE CITY AS MFHD, MULTI-FAMILY HIGH DENSITY RESIDENTIAL, ON THE FUTURE LAND USE MAP; AND PROVIDING AN EFFECTIVE DATE. PARCEL: N15A070 OWNERS: JESSICA MITCHELL AND JOHN MITCHELL JR.

Motion made by Councilman Swain, and seconded by Councilman Barnes, to pass Ordinance 2024-30 on the first reading. Roll call vote: Mayor Simmons Yea, Councilman Barnes Yea, Vice-Mayor Davis Yea, Councilman Swain Yea. Motion carried 4/0.

7. FIRST READING OF ORDINANCE 2024-31, AN ORDINANCE OF THE CITY OF BUSHNELL, FLORIDA, DESIGNATING CERTAIN REAL PROPERTY ANNEXED INTO THE CITY AS A RMF-15, MULTIPLE FAMILY HIGH DENSITY RESIDENTIAL, ZONING DISTRICT; AND PROVIDING AN EFFECTIVE DATE. PARCEL: N15A070 OWNERS: JESSICA MITCHELL AND JOHN MITCHELL JR.

Motion made by Councilman Barnes, and seconded by Vice-Mayor Davis, to pass Ordinance 2024-31 on the first reading. Roll call vote: Mayor Simmons Yea, Councilman Barnes Yea, Vice-Mayor Davis Yea, Councilman Swain Yea. Motion carried 4/0.

8. APPROVAL OF RESOLUTION 2024-01, A RESOLUTION OF THE CITY OF BUSHNELL, FLORIDA, AUTHORIZING THE EXECUTION AND DELIVERY OF A MASTER LEASE AGREEMENT, EQUIPMENT SCHEDULE NO. 09 AND RELATED INSTRUMENTS, AND DETERMINING OTHER MATTERS IN CONNECTION THEREWITH. Motion made by Vice-Mayor Davis, and seconded by Councilman Barnes to approve Resolution 2024-01, authorizing the execution and delivery of a Master Lease Agreement, Equipment Schedule No. 09 and related instruments, and determining other matters in connection therewith. Roll call vote: Mayor Simmons Yea, Councilman Barnes Yea, Vice-Mayor Davis Yea, Councilman Swain Yea. Motion carried 4/0.

9. REQUEST FOR PRE-APPROVAL OF TEMPORARY PERMIT.

Motion made by Councilman Barnes, and seconded by Councilman Swain, to approve the request for Pre-Approval of the Temporary Permit. Motion carried 4/0.

10. RECOMMENDATION TO AWARD CONTRACT TO SUPERIOR ASPHALT INC. FOR THE LOWERY STREET OVERLAY.

Motion made by Councilman Barnes, and seconded by Councilman Swain, to approve the recommendation to award contract to Superior Asphalt Inc. for the Lowery Street Overlay. Motion carried 4/0.

11. RECOMMENDATION TO AWARD CONTRACT TO ASPHALT REPAIR INC. FOR THE EVERGREEN CEMETERY PAVING & OVERLAY.

Motion made by Councilman Barnes, and seconded by Councilman Swain, to approve the recommendation to award contract to Asphalt Repair Inc. for the Evergreen Cemetery Paving & Overlay not to exceed \$50,000. Motion carried 4/0.

12. REQUEST FOR APPROVAL OF CITY OF BUSHNELL POLICY ON USE OF SOCIAL MEDIA.

Motion made by Councilman Swain, and seconded by Councilman Barnes, to approve the request of the City of Bushnell Policy on use of Social Media. Motion carried 4/0.

13. REQUEST FOR APPROVAL OF CITY OF BUSHNELL EMPLOYEE REFERRAL PROGRAM POLICY.

Motion made by Councilman Swain, and seconded by Councilman Barnes, to approve the request of the City of Bushnell Employee Referral Program Policy. Motion carried 4/0.

14. REQUEST FOR APPROVAL OF CITY OF BUSHNELL COLA METHODOLOGY.

Motion made by Councilman Barnes, and seconded by Vice-Mayor Davis, to approve the request of the City of Bushnell COLA Methodology. Motion carried 4/0.

15. RECOMMENDATION FROM THE BUSHNELL EVERGREEN BOARD OF TRUSTEES TO RAISE THE CEMETERY MARKER DEPOSIT FROM \$125.00 TO \$175.00.

Motion mad by Councilman Swain, and seconded by Councilman Barnes, to approve the recommendation from the Bushnell Evergreen Board of Trustees to raise the Cemetery marker deposit from \$125.00 to \$175.00. Motion carried 4/0.

16. RECOMMENDATION TO AWARD THE CITY OF BUSHNELL MUNICIPAL SCHOLARSHIP.

Motion made by Vice-Mayor Davis, and seconded by Councilman Barnes, to approve awarding the Municipal Scholarships to Rissa Purcell and Pierce Story in the amount of \$1,000.00. Motion carried 4/0.

INFORMATION

1. COUNCILWOMAN MARGE THIES – CITY OF BUSHNELL RECREATION ADVISORY COMMITTEE UPDATE.

CORRESPONDENCE

CITY CLERK REPORT AND REQUEST – CHRISTINA DIXON

1. CITY ELECTION & QUALIFYING INFORMATION- CITY COUNCIL QUALIFICATION PERIOD FOR SEATS 2, 4 AND THE CITY CLERK WILL BE 12:00 NOON ON JUNE 10, 2024 AND ENDS AT 12:00 NOON ON JUNE 14, 2024.

City Clerk, Christina Dixon Discussion Subject:

• Gave the election information updates

CITY MANAGER/DIRECTOR OF PUBLIC WORKS REPORT AND REQUEST- MIKE EASTBURN

CITY ATTORNEY REPORT AND REQUEST – FELIX ADAMS

STAFF REPORT AND REQUEST:

CUSTOMER SERVICE AND INFORMATION SYSTEMS DIRECTOR - CHRISTINA SIMMONS

1. BLUEGRASS, BREWS & BARBEQUE ON SATURDAY, MAY 18, 2024 FROM 11:00 A.M. TO 4:00 P.M.

Customer Service and Information Systems Director, Christina Simmons Discussion Subject:

• Reminders: Bluegrass, Brews & Barbeque on Saturday, May 18, 2024

DIRECTOR OF ZONING & CODE COMPLIANCE - KRISTIN GREEN

- 1. NEXT BACE MEETING TO BE HELD ON TUESDAY, MAY 14, 2024 AT 5:30 P.M.
- 2. OPEN HOUSE FOR PUBLIC INPUT ON 2050 COMPREHENSIVE PLAN SATURDAY, MAY 18, 2024

Director of Zoning, Kristin Green Discussion Subject:

- Reminder: BACE Meeting on Tuesday, May 14, 2024 at 5:30 P.M.
- Reminder: Open House for public input on the 2050 Comprehensive Plan- Saturday, May 18, 2024 at the Bluegrass, Brews & Barbeque in the Downtown Park

ELECTRIC UTILITY DIRECTOR- RONALD STRICKLAND

FINANCE DIRECTOR – SHELLEY RAGAN

1. FISCAL YEAR 2024-2025 PROPOSED BUDGET SCHEDULE

Finance Director, Shelley Ragan Discussion Subject:

• Reminder: Fiscal Year 2024-2025 Proposed Budget Schedule

ASSISTANT CITY MANAGER/GRANT ADMINISTRATOR - MORGAN WILSON

HUMAN RESOURCES DIRECTOR - RICARDO LAFONT

SUMTER COUNTY SHERIFF'S DEPARTMENT – LT. MICHAEL CASSIDY

CITY COUNCIL COMMENTS AND INFORMATION

Councilman Barnes Discussion Subject:

• Recommendation to install speed bumps at the Kenny Dixon Sports Complex

DEPARTMENT REPORTS

ADJOURN REGULAR CITY COUNCIL MEETING

Motion made by Councilman Barnes, and seconded by Councilman Swain, to adjourn the City Council Meeting. Motion carried 4/0.

If any person decides to appeal any decision of the City Council, with respect to any matter considered at such meeting or hearing, he or she will need a record of such proceeding, and that, for such purpose, he or she may need to ensure that a verbatim record of the proceedings is made, which record includes the testimony and evidence upon which the appeal is to be based. Fla. Stat. Sec.

CONSENT AGENDA

ITEM # 2

APPROVAL OF THE FINANCIAL REPORTS.

CITY OF BUSHNELL SCHEDULE OF CHECKING ACCOUNTS

ACCOUNT NAMES	Oct-23	Nov-23	Dec-23	Jan-24	Feb-24	Mar-24	Apr-24
	11/27/2023	12/20/2023	1/22/2024	2/20/2024	3/19/2024	4/22/2024	5/20/2024
POOLED CASH							
General	6,160,562.14	6,798,036.39	7,114,175.40	7,086,974.95	7,704,708.76	7,638,614.90	7,526,127.61
Electric	2,517,991.40	2,724,077.92	2,573,104.12	2,691,567.96	2,808,864.68	2,881,264.85	3,108,931.13
Water	1,874,933.52	1,889,908.69	1,897,173.45	1,987,170.66	1,995,246.84	2,005,493.63	1,862,964.60
Wastewater	616,865.04	495,728.89	326,530.81	443,112.98	514,005.50	635,333.00	550,787.51
Sanitation	716,551.79	741,522.03	755,682.89	783,115.40	753,493.58	767,624.86	785,021.50
Cemetery	79,442.13	77,581.50	82,021.92	80,904.54	81,209.69	80,633.74	91,091.62
TOTAL POOLED ACCT BAL RESTRICTED ACCOUNTS	11,966,346.02	12,726,855.42	12,748,688.59	13,072,846.49	13,857,529.05	14,008,964.98	13,924,923.97
Regular Employee Pension Plan	4,378,718.36	4,378,718.36	4,726,238.78	4,987,797.25	4,987,797.25	5,244,038.26	5,244,038.26
Community Trust Fund Reserve Acct.	513,432.03	513,432.03	513,432.03	513,432.03	513,432.03	513,432.03	513,432.03
Community Trust Fund Council Committed	1,358,618.57	1,358,618.57	1,358,618.57	1,358,618.57	1,358,618.57	1,358,618.57	1,358,618.57
League Fees	14,046.12	14,046.12	14,046.12	15,191.81	17,842.66	19,019.45	22,472.75
Other Special Event Fees	0.00	0.00	0.00	0.00	0.00	0.00	0.00
Cemetery Cert of Deposits	408,953.01	408,953.01	408,953.01	408,953.01	408,953.01	408,953.01	408,953.01
Wastewater Bond Reserve Accts	2,887.96	2,887.96	2,887.96	2,887.96	2,887.96	2,887.96	2,887.96
Wastewater CRC Reserve Account	399,187.00	399,187.00	399,187.00	399,187.00	399,187.00	399,187.00	399,187.00
Water CRC Reserve Account	142,875.00	142,875.00	142,875.00	142,875.00	142,875.00	142,875.00	142,875.00
Water SRF Loan Debt Service Acct.	12,770.85	12,770.85	12,770.85	12,770.85	12,770.85	12,770.85	12,770.85
Water Bond Reserve Accts	2,636.25	2,636.25	2,636.25	2,636.25	2,636.25	2,636.25	2,636.25
Meter Deposit Account	830,539.62	834,375.21	830,712.45	834,730.73	851,008.56	848,193.98	865,741.40
Electric Rate Stabilization	77,987.82	77,987.82	77,987.82	77,987.80	77,987.82	81,786.17	81,786.17
TOTAL RESTRICTED BALANCE STATE BOARD OF ADMINISTRATION	8,142,652.59	8,146,488.18	8,490,345.84	8,757,068.26	8,775,996.96	9,034,398.53	9,055,399.25
	124 022 21	124 (14 54	125 204 00	125 024 82	127 522 02	127.164.00	127 78(55
Electric Pool A	134,023.21	134,644.54	135,284.89	135,924.83	136,523.82	137,164.09	137,786.55
Utility Tax Pool A	659.29	662.34	665.49	668.64	671.59	674.74	677.79
R & R Investment Pool A	324,410.84	325,914.83	327,464.83	329,013.85	330,463.71	332,013.53	333,520.18
TOTAL SBA ACCTS BAL	459,093.34	461,221.71	463,415.21	465,607.32	467,659.12	469,852.36	471,984.52
BALANCE FOR ALL ACCTS	20,568,091.95	21,334,565.31	21,702,449.64	22,295,522.07	23,101,185.13	23,513,215.87	23,452,307.74

SUMTER CO. LOCAL OPTION FUEL TAX

PARKS AND RECREATION LEAGUE FEE

SPECIAL EVENTS (FALL FEST)

OTHER SPECIAL EVENTS FEES

FINES & FORFEITURES

POLICE EDUCATION

City of Bushnell APRIL 2024 GENERAL FUND REVENUE-EXPENSE REPORT

05/21/2024 04:08 PM

Revenue Account Range: 001-311-1000 to 001-389-1000 Expend Account Range: 001-1100-000-0000 to 001-8200-582-7213 Print Zero YTD Activity: No	Include Non-Anticipated: Yes Include Non-Budget: No			Df: 04/30/24 4/01/24 to 04/30/24 8 to 04/30/23		
Description (Revenue)	Prior Yr Rev	Anticipated	Curr Rev	YTD Rev	Excess/Deficit	% Real
TAXES- REAL & PERSONAL PROPERTY	38,356.34	747,771.00	17,799.01	698,348.63	49,422.37 -	93
LOCAL GOVERNMENT SALES SUR TAX - DISC	44,348.67	561,792.00	41,713.38	276,499.75	285,292.25 -	49
FRANCHISE TAX - ELECTRIC	1,667.04	18,452.00	3,031.27	12,797.72	5,654.28 -	69
CITY UTILITIES SERVICE TAX	66,265.74	633,548.00	40,401.39	305,030.72	328,517.28 -	48
UTILITY SERVICE TAX - ELECTRIC	1,744.94	19,514.00	3,633.64	16,305.94	3,208.06 -	84
COMMUNICATION SERVICE TAX	11,141.44	125,259.00	15,586.18	80,515.04	44,743.96 -	64
UTILITY SERVICE TAX - GAS	1,662.16	61,624.00	8,107.88	31,842.15	29,781.85 -	52
LAND DEVELOPMENT FEES	2,665.50	17,177.00	6,240.00	16,732.50	444.50 -	97
LAND DEVELOPMENT FEES - BUILDING PERM	5,770.86	82,530.00	9,975.08	47,162.19	35,367.81 -	57
SAFETY GRANT PROCEEDS	0.00	1,500.00	0.00	0.00	1,500.00 -	0
INSURANCE PROCEEDS	440.57	0.00	0.00	440.25	440.25	0
FRDAP GRANT PROCEEDS	0.00	300,000.00	0.00	0.00	300,000.00 -	0
CDBG GRANT PROCEEDS - HOUSING GRANT	0.00	700,000.00	0.00	0.00	700,000.00 -	0
DEP VULNERABILITY STUDY GRANT PROCE	0.00	34,000.00	0.00	0.00	34,000.00 -	0
STATE REVENUE SHARING	10,660.84	148,568.00	12,140.15	72,840.87	75,727.13 -	49
MOBILE HOME LICENSES	367.37	6,795.00	254.49	5,262.20	1,532.80 -	77
ALCOHOL BEVERAGE LICENSES	0.00	3,822.00	0.00	3,789.66	32.34 -	99
STATE OF FL 7 CENT SALES TAX	28,883.62	244,250.00	25,927.26	142,309.29	101,940.71 -	58
STATE HIGHWAY SIGNAL AND LIGHTING MAIN	0.00	16,232.00	0.00	0.00	16,232.00 -	0

8,001.38

0.00

0.00

0.00

745.51

40.97

143,245.00

24,287.00

6,595.00

12,198.00

785.00

0.00

9,030.87

0.00

25.00

15.00

1,374.88

137.95

64,064.24

19,150.00

8,926.00

10,037.50

5,007.24

447.65

79,180.76 -

5,137.00 -

8,926.00

3,442.50

7,190.76 -

337.35 -

45

79

0 152

41

57

City of Bushnell APRIL 2024 GENERAL FUND REVENUE-EXPENSE REPORT

05/21/2024 04:08 PM

Description (Revenue)	Prior Yr Rev	Anticipated	Curr Rev	YTD Rev	Excess/Deficit	% Real
MISCELLANEOUS REVENUES	18.48	1,937.00	0.00	144.94	1,792.06 -	7
INTEREST	3,526.46	20,867.00	4,845.93	30,647.81	9,780.81	147
RENT - COMM BUILDING/BALL FIELDS	650.00	6,300.00	500.00	5,700.00	600.00 -	90
RENTAL - TOWER SPACE	3,433.33	41,200.00	3,536.33	25,440.38	15,759.62 -	62
COMMUNITY TRUST FUND FEES (ACMS)	0.00	2,098,966.00	0.00	565,347.14	1,533,618.86 -	27
GENERAL FUND Revenue Totals	230,391.22	6,079,214.00	204,275.69	2,444,789.81	3,634,424.19 -	40
Description (Expenditure)	Prior Yr Expd	Budgeted	Current Expd	YTD Expended	Unexpended	% Expd
1100 LEGISLATIVE	1,673.97	36,867.00	2,251.65	19,122.52	17,744.48	52
1300 ADMINISTRATIVE	61,444.18	1,884,939.45	64,176.34	459,330.03	1,425,609.42	24
1400 LEGAL COUNCIL	2,010.75	25,553.00	2,129.38	14,905.66	10,647.34	58
2100 POLICE	66,805.34	651,989.00	54,315.76	380,210.32	271,778.68	58
2400 CODE COMPLIANCE	21,994.74	470,200.00	25,612.48	255,429.80	214,770.20	54
4100 STREET	24,589.14	565,997.00	20,990.42	199,627.11	366,369.89	35
7100 LIBRARY	135.30	1,930.00	172.41	1,226.99	703.01	64
7200 PARKS & RECREATION	32,609.04	1,007,583.00	35,780.86	261,796.43	745,786.57	26
7400 SPECIAL EVENTS	79.14	43,019.00	1,642.85	76,289.35	33,270.35 -	177
8200 REDEMPTION OF LONG TERM DEBT	110,696.50	234,832.00	110,797.69	221,634.31	13,197.69	94
GENERAL FUND Expenditure Totals	322,038.10	4,922,909.45	317,869.84	1,889,572.52	3,033,336.93	38

001 GENERAL FUND	Prior	Current	YTD
Revenues:	230,391.22	204,275.69	2,444,789.81
Expenditures:	322,038.10	317,869.84	1,889,572.52
Net Income:	91,646.88 -	113,594.15 -	555,217.29

City of Bushnell APRIL 2024 CEMETERY FUND REVENUE-EXPENSE REPORT 05/21/2024 04:10 PM

Revenue Account Range: 131-360-0000 to 131-389-1000 Expend Account Range: 131-3900-000-0000 to 131-3900-539-6400 Print Zero YTD Activity: No	include Non-Ai Include No	nticipated: Yes n-Budget: No	Year To Date As Of: 04/30/24 Current Period: 04/01/24 to 04/30/24 Prior Year: 04/01/23 to 04/30/23				
Description (Revenue)	Prior Yr Rev	Anticipated	Curr Rev	YTD Rev	Excess/Deficit	% Real	
INTEREST	0.00	9,705.00	2,493.15	8,211.08	1,493.92 -	85	
SALE OF CEMETERY LOTS	1,000.00	6,000.00	2,500.00	4,000.00	2,000.00 -	67	
CONTRIBUTIONS	2,280.00	6,272.00	5,735.00	6,066.32	205.68 -	97	
CASH CARRIED FORTH	0.00	73,051.00	0.00	0.00	73,051.00 -	0	
CEMETERY FUND Revenue Totals	3,280.00	95,028.00	10,728.15	18,277.40	76,750.60 -	19	
Description (Expenditure)	Prior Yr Expd	Budgeted	Current Expd	YTD Expended	Unexpended	% Expd	
CEMETERIES:	0.00	0.00	0.00	0.00	0.00	0	
CONTRACTUAL SERVICES	1,400.00	28,578.00	1,764.41	6,331.91	22,246.09	22	
POSTAGE AND FREIGHT	24.00	200.00	33.00	219.00	19.00 -	110	
UTILITY SERVICES	351.81	3,000.00	226.38	1,596.29	1,403.71	53	
REPAIR & MAINTENANCE	0.00	3,000.00	18.97	239.55	2,760.45	8	
OTHER CURRENT CHARGES	0.00	50.00	0.00	186.88	136.88 -	374	
OPERATING SUPPLIES	0.00	50.00	106.69	227.41	177.41 -	455	
REPURCHASE OF LOTS	0.00	150.00	0.00	0.00	150.00	0	
CAPITAL OUTLAY	0.00	60,000.00	0.00	0.00	60,000.00	0	
CEMETERY FUND Expenditure Totals	1,775.81	95,028.00	2,149.45	8,801.04	86,226.96	9	

131 CEMETERY FUND	Prior	Current	YTD
Revenues:	3,280.00	10,728.15	18,277.40
Expenditures:	1,775.81	2,149.45	8,801.04
Net Income:	1,504.19	8,578.70	9,476.36

Page: 1

City of Bushnell APRIL 2024 ELECTRIC FUND REVENUE-EXPENSE REPORT

05/21/2024 04:11 PM

Revenue Account Range: 410-314-1200 to 410-389-7000	Include Non-Anticipated: Yes	Year To Date As Of: 04/30/24
Expend Account Range: 410-4120-000-0000 to 410-4120-582-7320	Include Non-Budget: No	Current Period: 04/01/24 to 04/30/24
Print Zero YTD Activity: No		Prior Year: 04/01/23 to 04/30/23

Description (Revenue)	Prior Yr Rev	Anticipated	Curr Rev	YTD Rev	Excess/Deficit	% Real
CITY SURCHARGE	2,287.87	18,352.00	1,188.66	10,313.51	8,038.49 -	56
SAFETY GRANT PROCEEDS	0.00	1,500.00	0.00	0.00	1,500.00 -	0
RESIDENTIAL ELECTRIC SALES	111,222.71	1,269,804.00	81,635.83	647,047.66	622,756.34 -	51
P.C.A. RESIDENTIAL ELECT. SALES	82,153.85	653,214.00	19,185.41	188,133.47	465,080.53 -	29
COMMERCIAL NON-DEMAND SALES	131,026.36	1,356,313.00	104,652.67	747,262.07	609,050.93 -	55
P.C.A. COMM. NON-DEMAND SALES	101,201.82	678,458.00	26,813.61	230,539.99	447,918.01 -	34
COMMERCIAL KWH DEMAND SALES	167,954.33	1,738,419.00	166,311.45	1,204,966.90	533,452.10 -	69
P.C.A. COMMERCIAL KWH DEMAND SALES	216,493.23	1,525,514.00	56,405.05	490,063.96	1,035,450.04 -	32
HIGH LOAD CREDIT FACTOR	138.96 -	0.00	66.96 -	413.28 -	413.28 -	0
COMMERCIAL KW REVENUE	43,840.68	469,429.00	54,651.62	359,204.84	110,224.16 -	77
PRIVATE AREA LIGHTS	4,762.80	54,067.00	4,778.65	31,815.58	22,251.42 -	59
CONTRIBUTION IN AID OF CONSTRUCTION	0.00	0.00	0.00	354.75	354.75	0
PENALITIES AND RECONNECTS	3,112.37	44,556.00	2,602.24	15,472.92	29,083.08 -	35
MISCELLANEOUS REVENUES	30.00	360.00	3,711.28	3,891.28	3,531.28	***
MISCELLANEOUS - NSF FEE	40.00	260.00	60.00	340.00	80.00	1 31
MISC. REV. (SERVICE CHARGE)	0.00	275.00	0.00	0.00	275.00 -	0
MISC. REV. (POLE RENTAL)	0.00	17,279.00	0.00	0.00	17,279.00 -	0
INSTALLATION FEE	0.00	5,000.00	0.00	300.00	4,700.00 -	6
INTEREST	460.42	2,691.00	2,000.52	11,832.05	9,141.05	440
INTEREST SBA	1,847.67	19,111.00	2,129.11	15,044.48	4,066.52 -	79
INTEREST EARNED	0.00	0.00	0.00	1,394.84	1,394.84	0
ELECTRIC UTILITY FUND Revenue Totals	866,295.15	7,854,602.00	526,059.14	3,957,565.02	3,897,036.98 -	50
Description (Expenditure)	Prior Yr Expd	Budgeted	Current Expd	YTD Expended	Unexpended	% Expd
	0.00	0.00	0.00	0.00	0.00	0

City of Bushnell APRIL 2024 ELECTRIC FUND REVENUE-EXPENSE REPORT

EXECUTIVE SALARIES REGULAR SALARIES ON CALL SALARIES OTHER SALARIES, OT, HOLIDAY	6,769.24 34,942.45 0.00 14.79 0.00	95,128.00 501,428.00 13,803.00 9,026.00	7,168.62 41,161.01 0.00	52,472.38 306,879.81 0.00	42,655.62 194,548.19	55 61
ON CALL SALARIES	0.00 14.79	13,803.00	·	·		61
	14.79	•	0.00	0.00		
OTHER SALARIES, OT, HOLIDAY		9,026.00			13,803.00	0
	0.00		766.34	12,902.99	3,876.99 -	143
SPECIFIED COMPENSATION		4,500.00	0.00	0.00	4,500.00	0
FICA TAXES	2,560.68	38,681.00	3,012.77	23,516.05	15,164.95	61
MEDICARE TAXES	598.86	9,046.00	704.61	5,559.63	3,486.37	61
FRS RETIREMENT CONTRIBUTION	0.00	0.00	1,026.38	8,441.77	8,441.77 -	0
REGULAR EMPLOYEE PENSION PLAN REPP	2,757.16	33,808.00	3,353.70	23,162.27	10,645.73	69
DEFERRED COMP-CITY SHARE	54.23	721.00	92.38	661.36	59.64	92
REGULAR EMPLOYEE DEFINED CONTRIBUTI	1,607.20	25,156.00	518.82	6,517.59	18,638.41	26
GROUP INSURANCE	6,390.75	79,073.00	6,465.01	45,808.12	33,264.88	58
GROUP INSURANCE (DEPENDENT)	2,513.80	22,514.00	1,893.58	18,379.67	4,134.33	82
GROUP INSURANCE (RETIREES)	477.66	6,246.00	516.17	3,542.39	2,703.61	57
GROUP INSURANCE HRA	1,387.88	18,000.00	1,251.29	9,429.11	8,570.89	52
WORKMEN'S COMPENSATION INSURANCE	0.00	5,200.00	0.00	1,440.41	3,759.59	28
PROFESSIONAL SERVICES	0.00	10,000.00	0.00	3,599.28	6,400.72	36
ACCOUNTING & AUDITING	0.00	29,475.00	7,256.25	24,975.00	4,500.00	85
CONTRACTUAL SERVICES	29,185.27	170,572.00	81.73	11,848.44	158,723.56	7
IT SUPPORT CONTRACTS	277.21	39,238.00	376.89	20,758.63	18,479.37	53
TRAVEL PER DIEM	0.00	5,500.00	0.00	595.72	4,904.28	11
COMMUNICATION SERVICES	438.34	6,500.00	471.75	3,028.38	3,471.62	47
POSTAGE AND FREIGHT	824.00	6,500.00	847.00	6,339.07	160.93	98
UTILITY SERVICES	574.33	10,000.00	661.45	3,692.19	6,307.81	37
RENTALS	0.00	5,000.00	0.00	0.00	5,000.00	0
GENERAL INSURANCE	472.17 -	29,858.00	0.00	22,413.94	7,444.06	75
REPAIR & MAINTENANCE	652.34	78,000.00	694.60	18,313.79	59,686.21	23
OTHER CURRENT CHARGES	759.87	8,000.00	1,239.82	10,271.35	2,271.35 -	128

City of Bushnell APRIL 2024 ELECTRIC FUND REVENUE-EXPENSE REPORT

Description (Expenditure)	Prior Yr Expd	Budgeted	Current Expd	YTD Expended	Unexpended	% Expd
OFFICE SUPPLIES	127.74	500.00	0.00	97.02	402.98	19
OPERATING SUPPLIES	1,318.37	30,575.00	792.56	23,701.70	6,873.30	78
IT OPERATING SUPPLIES	42.00	4,230.00	0.00	802.36	3,427.64	19
OPERATING SUPPLIES - FUEL	1,108.12	16,000.00	1,995.89	8,622.67	7,377.33	54
SMALL TOOLS AND EQUIPMENT	87.01	10,000.00	0.00	2,038.40	7,961.60	20
SAFETY EQUIPMENT	2,008.05	7,000.00	0.00	3,440.44	3,559.56	49
IT LICENSES	3,366.34	22,066.00	3,973.44	6,831.59	15,234.41	31
BOOKS, PUB, SUBS, & MEMBERSHIPS	0.00	10,000.00	0.00	9,507.00	493.00	95
TRAINING	820.24	15,000.00	621.35	3,674.45	11,325.55	24
DEMAND & ENERGY CHARGE	501,675.61	5,718,728.00	316,657.40	2,118,243.96	3,600,484.04	37
BAD DEBT EXPENSE	0.00	0.00	0.00	353.50 -	353.50	0
INTEREST (SECO PERMANENT FINANCING)	0.00	167,023.00	0.00	84,607.08	82,415.92	51
FMPA POOLED LOAN FEES	0.00	7,000.00	0.00	3,050.00	3,950.00	44
ELECTRIC UTILITY FUND Expenditure Tota	d 602,867.37	7,269,095.00	403,600.81	2,908,812.51	4,360,282.49	40
		Brior	Current	VTD		

410 ELECTRIC UTILITY FUND	Prior	Current	YTD	
Revenues:	866,295.15	526,059.14	3,957,565.02	
Expenditures:	602,867.37	403,600.81	2,908,812.51	
Net Income:	263,427.78	122,458.33	1,048,752.51	

Grand Totals	Prior	Current	YTD
Revenues:	866,295.15	526,059.14	3,957,565.02
Expenditures:	602,867.37	403,600.81	2,908,812.51
Net Income:	263,427.78	122,458.33	1,048,752.51

City of Bushnell APRIL 2024 WATER FUND REVENUE-EXPENSE REPORT

Revenue Account Range: 420-314-1200 to 420-389-7000 Expend Account Range: 420-4220-000-0000 to 420-4220-582-7208	Include Non-Anticipated: Yes Include Non-Budget: No	Year To Date As Of: 04/30/24 Current Period: 04/01/24 to 04/30/24
Print Zero YTD Activity: No		Prior Year: 04/01/23 to 04/30/23

Description (Revenue)	Prior Yr Rev	Anticipated	Curr Rev	YTD Rev	Excess/Deficit	% Real
CITY UTILITIES SURCHARGE	1,576.66	20,070.00	2,048.42	14,867.10	5,202.90 -	74
SAFETY GRANT PROCEEDS	0.00	100.00	0.00	0.00	100.00 -	0
FDEP SRF DESIGN GRANT/LOAN	0.00	655,400.00	0.00	0.00	655,400.00 -	0
CONTRIBUTION IN AID OF CONSTRUCTION	0.00	0.00	0.00	8,293.93	8,293.93	0
RESIDENTIAL WATER SALES	29,145.17	346,966.00	29,799.68	194,179.14	152,786.86 -	56
COMMERCIAL WATER SALES	60,832.88	690,679.00	62,082.91	440,430.02	250,248.98 -	64
BACKFLOW PREVENTOR CHARGE	0.00	5,275.00	0.00	0.00	5,275.00 -	0
PENALTIES & RECONNECTION FEES	746.60	5,960.00	774.60	4,425.67	1,534.33 -	74
WATER CONNECTION FEES	580.02	4,000.00	910.70	3,164.83	835.17 -	79
OTHER WATER REVENUES	1,980.00	13,442.00	3,045.00	12,765.00	677.00 -	95
CAPACITY RESERVATION CHARGE	0.00	0.00	9,000.00	20,241.00	20,241.00	0
MISCELLANEOUS REVENUES	0.00	0.00	206.70	9,487.79	9,487.79	0
MISCELLANEOUS - NSF	0.00	60.00	0.00	20.00	40.00 -	33
INTEREST	1,251.90	12,041.00	1,303.01	8,382.62	3,658.38 -	70
WATER UTILITY FUND Revenue Totals	96,113.23	1,753,993.00	109,171.02	716,257.10	1,037,735.90 -	40

Description (Expenditure)	Prior Yr Expd	Budgeted	Current Expd	YTD Expended	Unexpended	% Expd
WATER UTILITY:	0.00	0.00	0.00	0.00	0.00	0
REGULAR SALARIES	25,640.65	332,349.00	23,224.71	184,267.95	148,081.05	55
ON CALL SALARIES	0.00	5,423.00	0.00	0.00	5,423.00	0
OTHER SALARIES, OT. HOLIDAY	2,230.06	8,305.00	1,910.16	21,511.81	13,206.81 -	259
SPECIFIED COMPENSATION	0.00	7,160.00	0.00	0.00	7,160.00	0
FICA TAXES	1,340.58	21,457.00	1,177.45	10,178.03	11,278.97	47
MEDICARE TAXES	313.53	5,018.00	275.37	2,380.29	2,637.71	47
REGULAR EMPLOYEE PENSION PLAN REPP	408.65	7,739.00	737.68	5,163.76	2,575.24	67

City of Bushnell APRIL 2024 WATER FUND REVENUE-EXPENSE REPORT

Description (Expenditure)	Prior Yr Expd	Budgeted	Current Expd	YTD Expended	Unexpended	% Expd
DEFERRED COMP-CITY SHARE	69.80	814.00	57.58	465.65	348.35	57
REGULAR EMPLOYEE DEFINED CONTRIBUTI	616.33	7,739.00	805.96	16,126.41	8,387.41 -	208
GROUP INSURANCE	4,364.86	52,203.00	3,892.97	33,914.75	18,288.25	65
GROUP INSURANCE (DEPENDENT)	1,005.81	11,722.00	770.19	6,149.13	5,572.87	52
GROUP INSURANCE (RETIREE)	142.36	1,916.00	153.90	1,077.30	838.70	56
GROUP INSURANCE HRA	867.42	10,000.00	834.19	6,341.75	3,658.25	63
WORKMEN'S COMPENSATION INSURANCE	0.00	5,351.00	0.00	411.54	4,939.46	8
PROFESSIONAL SERVICES	392.50	10,000.00	0.00	0.00	10,000.00	0
PROFESSIONAL SERV FDEP SRF PLANNING	0.00	655,400.00	0.00	0.00	655,400.00	0
ACCOUNTING & AUDITING	0.00	4,595.00	1,128.75	3,885.00	710.00	85
CONTRACTUAL SERVICES	520.83	60,572.00	1,013.81	16,143.53	44,428.47	27
IT SUPPORT CONTRACTS	30.79	4,700.00	41.87	7,076.08	2,376.08 -	151
TRAVEL PER DIEM	821.22	1,800.00	0.00	11.90	1,788.10	1
COMMUNICATION SERVICES	321.18	6,000.00	483.02	3,170.56	2,829.44	53
POSTAGE AND FREIGHT	188.83	6,500.00	7.00	3,158.56	3,341.44	49
UTILITY SERVICES	4,734.51	55,000.00	2,865.34	22,589.92	32,410.08	41
RENTALS	0.00	1,000.00	0.00	0.00	1,000.00	0
GENERAL INSURANCE	944.35 -	8,531.00	0.00	6,397.20	2,133.80	75
REPAIR & MAINTENANCE	1,096.71	40,000.00	1,263.65	42,332.85	2,332.85 -	106
OTHER CURRENT CHARGES	3,135.05	29,085.00	807.54	6,896.10	22,188.90	24
OFFICE SUPPLIES	127.74	500.00	0.00	247.63	252.37	50
OPERATING SUPPLIES	713.05	32,575.00	6,435.98	18,997.70	13,577.30	58
IT OPERATING SUPPLIES	41.07	470.00	0.00	480.37	10.37 -	102
OPERATING SUPPLIES - FUEL	958.40	13,000.00	1,039.90	6,290.53	6,709.47	48
SMALL TOOLS AND EQUIPMENT	104.00	8,000.00	0.00	1,522.66	6,477.34	19
SAFETY EQUIPMENT	0.00	750.00	0.00	0.00	750.00	0
OPERATING SUPPLIES - WATER TREAT	5,378.54	45,000.00	5,756.65	30,652.21	14,347.79	68
IT LICENSES	374.05	2,452.00	441.50	1,702.37	749.63	69

City of Bushnell APRIL 2024 WATER FUND REVENUE-EXPENSE REPORT

05/21/2024 04:12 PM

Description (Expenditure)	Prior Yr Expd	Budgeted	Current Expd	YTD Expended	Unexpended	% Expd
BOOKS, PUB, SUBS, & MEMBERSHIPS	375.00	2,000.00	0.00	0.00	2,000.00	0
EDUCATION	757.50	9,550.00	699.00	1,299.00	8,251.00	14
SRF SR48 UTILITY RELOCATION INTEREST	1,835.27	3,484.00	1,710.79	3,484.02	0.02 -	100
DWSRF ELEV TK/COMPANION 600400/600401	0.00	1,215.00	0.00	673.09	541.91	55
2017 WATER & SEWER BOND INTEREST	10,307.17	20,249.00	9,994.95	20,249.25	0.25 -	100
SRF DW600430 INTEREST - FAC MASTER PL4	0.00	0.00	0.00	764.78	764.78 -	0
SRF DW600430 SERVICE FEE EXPENSE	0.00	0.00	0.00	5,560.00	5,560.00 -	0
WATER UTILITY FUND Expenditure Totals	68,269.11	1,499,624.00	67,529.91	491,573.68	1,008,050.32	33

Prior	Current	YTD
96,113.23	109,171.02	716,257.10
68,269.11	67,529.91	491,573.68
27,844.12	41,641.11	224,683.42
	96,113.23 68,269.11	96,113.23 109,171.02 68,269.11 67,529.91

Grand Totals	Prior	Current	YTD
Revenues:	96,113.23	109,171.02	716,257.10
Expenditures:	68,269.11	67,529.91	491,573.68
Net Income:	27,844.12	41,641.11	224,683.42

City of Bushnell APRIL 2024 WASTEWATER FUND REVENUE-EXPENSE REPORT

05/21/2024 04:13 PM

Revenue Account Range: 425-314-1200 to 425-389-7000 Expend Account Range: 425-4250-000-0000 to 425-4250-582-7208 Print Zero YTD Activity: No	Include Non-Anticipated: Yes Include Non-Budget: No			Year To Date As Of: 04/30/24 Current Period: 04/01/24 to 04/30/24 Prior Year: 04/01/23 to 04/30/23		
Description (Revenue)	Prior Yr Rev	Anticipated	Curr Rev	YTD Rev	Excess/Deficit	% Real
CITY SURCHARGE	2,506.40	0.00	3,118.13	20,750.01	20,750.01	0
WASTEWATER SURCHARGE	0.00	32,225.00	0.00	0.00	32,225.00 -	0
SAFETY GRANT PROCEEDS	0.00	799.00	0.00	0.00	799.00 -	0
SPECIAL APPROPRIATIONS	0.00	0.00	0.00	24,244.92 -	24,244.92 -	0
CONTRIBUTION IN AID OF CONSTUCTION	5,786.93	0.00	0.00	0.00	0.00	0
PENALITIES AND RECONNECTS	966.37	6,454.00	597.71	4,028.35	2,425.65 -	62
CAPACITY RESERVATION CHARGE	0.00	0.00	24,000.00	54,305.02	54,305.02	0
LEACHATE DISPOSAL FEES	0.00	0.00	25.00	27,383.35	27,383.35	0
RESIDENTIAL SALES	20,601.09	258,972.00	25,060.61	164,424.81	94,547.19 -	63
COMMERCIAL SALES	67,326.18	854,101.00	71,503.58	529,713.04	324,387.96 -	62
WHOLESALES SALES	11,917.99	112,855.00	12,652.88	87,767.20	25,087.80 -	78
EXCESS BOD - TSS	0.00	67,730.00	13,312.18	96,910.13	29,180.13	143
EONE MONTHLY FEE	810.00	9,310.00	842.00	5,504.32	3,805.68 -	59
EONE PUMP REPLACEMENT REVENUE	5,900.00	0.00	0.00	6,875.30	6,875.30	0
TRANSFER FROM GENERAL FUND	0.00	300,000.00	0.00	0.00	300,000.00 -	0
WASTEWATER UTILITY FUND Revenue Totals	115,814.96	1,642,446.00	151,112.09	973,416.61	669,029.39 -	59
Description (Expenditure)	Prior Yr Expd	Budgeted	Current Expd	YTD Expended	Unexpended	% Expd
WASTEWATER UTILITY:	0.00	0.00	0.00	0.00	0.00	0
REGULAR SALARIES	7,104.07	90,081.00	7,826.92	57,917.81	32,163.19	64
ON CALL SALARIES	0.00	15,894.00	0.00	0.00	15,894.00	0
OTHER SALARIES, OT, HOLIDAY	1,567.11	20,313.00	993.36	9,853.16	10,459.84	49
SPECIFIED COMPENSATION	0.00	2,877.00	0.00	0.00	2,877.00	0
FICA TAXES	634.93	8,008.00	639.99	5,146.08	2,861.92	64
MEDICARE TAXES	148.49	1,873.00	149.68	1,203.56	669.44	64

.

City of Bushnell APRIL 2024 WASTEWATER FUND REVENUE-EXPENSE REPORT

DEFERRED COMP CITY SHARE 3.00 98.00 2.00 148.06 50.06 - 151 REGULAR EMPLOYEE DEFINED CONTRIBUTI 65.38 7,329.00 253.80 4,224.63 3,104.37 58 GROUP INSURANCE 2,764.97 22,828.00 1,422.32 10,093.92 13,534.08 43 GROUP INSURANCE (DEPENDENT) 613.93 8,252.00 59.07 2,113.91 4,866.09 50 GROUP INSURANCE HRA 50.06 7,000.00 276.07 2,113.91 4,866.09 3 OROFESSIONAL SERVICES 5457.72 100,000.00 0.00 3,243.75 96,763.25 3 PROFESSIONAL SERVICES WITP EXPANSI 0.00 4,960.00 1,128.75 3,885.00 710.00 65 CONTRACTUL SERVICES 8,011 144,572.00 4,210.11 200.284.5 55,714.45 159 CONTRACTUL SERVICES 515.70 7,900.00 0.00 4,203.00 1,000 1,020.00 10 COMMUNICATION SERVICES 15,920.96 17,000.00 0.00 9,0417.55<	Description (Expenditure)	Prior Yr Expd	Budgeted	Current Expd	YTD Expended	Unexpended	% Expd
Resultar Refflexer 538 7,39:00 253.00 4,224.63 3,104.37 56 GROUP INSURANCE 2,764.97 23,628.00 1,422.32 10,033.92 13,534.08 43 GROUP INSURANCE (DEFINDENT) 613.93 8,252.00 599.70 2,113.91 4,866.09 30 GROUP INSURANCE (RA 50.046 7,000.00 278.07 2,113.91 4,866.09 30 WORKMENS COMP INSURANCE 0.00 3,449.00 0.00 617.33 2,81.75 96,763.25 3 PROFESSIONAL SERVICES 5,457.72 100,000.00 0.00 3,04,787.40 0 OCCOUNTING AND AUDTING 0.00 4,550.01 1,22.75 3,886.00 710.00 65 CONTRACT SERVICES 8,801.91 14,4572.00 4,21.01 200283.45 65,711.45 139 IT SUPPORT CONTRACTS 30.79 4,700.00 41.87 2,816.66 2,000.00 0 0 CONTRACT SERV-FDEP SRF EMGY TANK REI 0.00 0.00 4,003.00 1,167.90 14,522.14	REGULAR EMPLOYEE PENSION PLAN REPP	879.51	10,118.00	327.46	2,292.22	7,825.78	23
SROUP INSURANCE 2,784.97 23,628.00 1,422.32 10,093.92 13,534.08 43 GROUP INSURANCE (DEPENDENT) 613.93 8,252.00 599.70 4,197.90 4,054.10 51 GROUP INSURANCE (DEPENDENT) 613.93 8,252.00 599.70 2,113.91 4,866.09 30 MORKMENS COMP INSURANCE 0.00 3444.00 0.00 617.33 2,631.67 18 PROFESSIONAL SERVICES 5,457.72 100,000.00 0.00 304,787.40 0 ACCOUNTING AND AUDITING 0.00 0.00 0.00 304,787.40 0 ACCOUNTING AND AUDITING 0.00 4.595.00 1,128.75 3,885.00 710.00 85 CONTRACTUAL SERVICES 8,801.91 144,572.00 4,210.11 200,283.45 65,711.45 139 IT SUPPORT CONTRACTS 8,801.91 144,572.00 4,18.77 2,619.66 2,000.00 0 CONTRACT SERV-FDEP SR FEMGY TANK REI 0.00 0.00 0.00 425,354.00 0 0 0 <	DEFERRED COMP CITY SHARE	3.00	98.00	2.00	148.06	50.06 -	151
BROUP INSURANCE (DEPENDENT) 613.93 8.252.00 599.70 4.197.90 4.054.10 51 GROUP INSURANCE HRA 520.46 7,000.00 278.07 2,113.91 4,886.09 30 WORKMENS COMP INSURANCE 0.00 3,449.00 0.00 617.33 2,831.67 18 PROFESSIONAL SERVICES 5,457.72 10,000.00 0.00 3,236.75 96,763.25 33 PROFESSIONAL SERVICES WWTF EXPANSI 0.00 4,595.00 1,128.75 3,885.00 710.00 65 CONTRACTUAL SERVICES 8,801.91 144,572.00 4,210.11 200,283.45 55,711.45 139 TI SUPPORT CONTRACTS 30.79 4,700.00 41.87 2,619.66 2,080.34 66 COMMUNICATION SERVICES 515.70 7,800.00 0.00 425,354.00 0.00 0.00 COMMUNICATION SERVICES 515.70 7,800.00 0.00 4,710.81 3,189.39 60 COMMUNICATION SERVICES 516.50 7,900.00 0.00 4,705.81 3,339.41	REGULAR EMPLOYEE DEFINED CONTRIBUTI	85.38	7,329.00	253.80	4,224.63	3,104.37	58
BROUP INSURANCE HAA 520.46 7.000.00 278.07 2.113.91 4.886.09 3.000 NVORKMEN'S COMP INSURANCE 0.00 3.449.00 0.00 617.33 2.831.67 18 PROFESSIONAL SERVICES 5.467.72 100.000.00 0.00 3.04,767.40 0 ACCOUNTING AND AUDITING 0.00 4.595.00 1.128.75 3.865.00 710.00 65 CONTRACTS 8.801.91 144.572.00 4.210.11 200.283.45 65.711.45 139 CONTRACTS 5.901.91 144.572.00 4.18.7 2.619.66 2.000.20 0 CONTRACTS 0.00 0.00 0.00 425.354.00 0	GROUP INSURANCE	2,764.97	23,628.00	1,422.32	10,093.92	13,534.08	43
WORKMEN'S COMP INSURANCE 0.00 3.449.00 0.00 617.33 2.831.67 16 PROFESSIONAL SERVICES 5457.72 100,000.00 0.00 3.236.75 96,763.25 3 PROFESSIONAL SERVICES WWTP EXPANSI 0.00 0.00 304,787.40 304,787.40 0 ACCOUNTING AND AUDITING 0.00 4.595.00 1,128.75 3.885.00 710.00 655 CONTRACTUAL SERVICES 8.801.91 144,572.00 4.210.11 2002.83.45 55,711.45 139 TI SUPPORT CONTRACTS 30.79 4.700.00 41.87 2.619.66 2.080.34 656 CONTRACT SERV-FDEP SRF EMGY TANK REI 0.00 0.00 0.00 0.00 2.000.00 0.00 COMMUNICATION SERVICES 515.70 7.900.00 588.01 4.710.61 3.199.39 600 COMMUNICATION SERVICES 15,920.96 170,00.00 11,269.89 79,582.45 90,417.55 47 RENTAL S 5146.15 15,000.00 0.00 477.86 14,522.14 3	GROUP INSURANCE (DEPENDENT)	613.93	8,252.00	599.70	4,197.90	4,054.10	51
PROFESSIONAL SERVICES 5,457.72 100,00.00 0.00 3,236.75 96,763.25 3 PROFESSIONAL SERVICES WWTP EXPANSI 0.00 0.00 304,767.40 304,787.40 0 ACCOUNTING AND AUDITING 0.00 4,595.00 1,128.75 3,885.00 710.00 855 CONTRACTUAL SERVICES 8,801.91 144,572.00 4,210.11 200,283.45 55,711.45 139 T SUPPORT CONTRACTS 30.79 4,700.00 41.87 2,619.66 2,080.34 66 CONTRACT SERV-FDEP SRF EMGY TANK REI 0.00 0.00 0.00 0.00 2,000.00 0.00 COMMUNICATION SERVICES 515.70 7,900.00 588.01 4,710.61 3,189.39 60 COMMUNICATION SERVICES 15,920.96 170,000.00 0.00 303.00 1,697.00 16 DUTILITY SERVICES 15,920.96 170,000.00 11,289.89 79,582.45 90,417.55 47 RENTALS 5,146.15 15,000.00 0.00 9,582.45 33,39.64 74	GROUP INSURANCE HRA	520.46	7,000.00	278.07	2,113.91	4,886.09	30
PROFESSIONAL SERVICES - WWTP EXPANSI 0.00 0.00 0.00 304,787.40 304,787.40 0 ACCOUNTING AND AUDITING 0.00 4,595.00 1,128.75 3,885.00 710.00 85 CONTRACTUAL SERVICES 8,801.91 144,572.00 4,210.11 200,283.45 55,711.45 - 139 IT SUPPORT CONTRACTS 30.79 4,700.00 41.87 2,619.66 2,080.34 56 CONTRACT SERV-FDEP SRF EMGY TANK REI 0.00 0.00 0.00 425,354.00 0 0 COMMUNICATION SERVICES 515.70 7,900.00 588.01 4,710.61 3,189.39 60 POSTAGE AND FREIGHT 2.82 2,000.00 0.00 303.00 1,697.00 15 UTILITY SERVICES 15,920.96 170,000.00 11,289.89 79,582.45 90,417.55 47 RENTALS 5,146.15 15,000.00 0.00 477.86 3,339.64 74 OTHER CURRENT CHARGES 0.00 2,228.44 190,000.00 11,31.87 141,050.12 48,949.88	WORKMEN'S COMP INSURANCE	0.00	3,449.00	0.00	617.33	2,831.67	18
ACCOUNTING AND AUDITING0.004.595.001.128.753.885.00710.0085CONTRACTUAL SERVICES8.801.91144.572.004.210.11200.283.4555,711.45 -139IT SUPPORT CONTRACTS30.794.700.0041.872.619.662.080.3456CONTRACT SERV-FDEP SRF EMGY TANK REI0.000.000.00425,354.00425,354.00 -0CONTRACT SERV-FDEP SRF EMGY TANK REI0.000.000.000.002.000.0000COMMUNICATION SERVICES515.707.900.00588.014.710.613.189.3960POSTAGE AND FREIGHT2.822.000.000.00303.001.997.0015UTILITY SERVICES15.920.96170.000.0011.269.8979.582.4590.417.5547RENTALS5.146.1515.000.000.00477.8614,522.143GENERAL INSURANCE5.42.796.000.00477.863.339.6474COUNTY SHARE OF SURCHARGES0.002.435.000.000.0014.113.000.00OFFICE SUPPLIES308.29500.000.0097.000.0114.13.000.00OFFICE SUPPLIES308.29500.000.0097.00403.0019OPERATING SUPPLIES41.07470.000.00480.3710.3710.27CHEMICALS TREATMENT4.393.927.000.006.106.3534.617.4535.382.5549SMALL TOOLS39.997.000.000.004.558.262.441.74	PROFESSIONAL SERVICES	5,457.72	100,000.00	0.00	3,236.75	96,763.25	3
CONTRACTUAL SERVICES 8,801.91 144,572.00 4,210.11 200,283.45 55,711.45 - 139 IT SUPPORT CONTRACTS 30.79 4,700.00 41.87 2,619.66 2,080.34 56 CONTRACT SERV-FDEP SRF EMGY TANK REI 0.00 0.00 0.00 425,354.00 425,354.00 00 TRAVEL 65.83 2,000.00 0.00 0.00 2,000.00 0.00 COMMUNICATION SERVICES 515.70 7,900.00 588.01 4,710.61 3,199.39 600 POSTAGE AND FREIGHT 2.82 2,000.00 0.00 303.00 1,697.00 15 UTILITY SERVICES 15,920.96 170,000.00 11,269.89 79,582.45 90,417.55 47 RENTALS 5,146.15 15,000.00 0.00 477.86 3,339.64 74 REPAIR & MAINTENANCE 9,222.84 190,000.00 17,311.87 141,050.12 48,949.88 74 OTHER CURRENT CHARGES 0.00 2,835.00 0.00 9.000 2,745.00 3 <td< td=""><td>PROFESSIONAL SERVICES - WWTP EXPANSI</td><td>0.00</td><td>0.00</td><td>0.00</td><td>304,787.40</td><td>304,787.40 -</td><td>0</td></td<>	PROFESSIONAL SERVICES - WWTP EXPANSI	0.00	0.00	0.00	304,787.40	304,787.40 -	0
IT SUPPORT CONTRACTS 30.79 4,700.00 41.87 2,619.66 2,080.34 56 CONTRACT SERV-FDEP SRF EMGY TANK REI 0.00 0.00 0.00 425,354.00 425,354.00 0 TRAVEL 65.83 2,000.00 0.00 0.00 2,000.00 0.00 2,000.00 0 0 COMMUNICATION SERVICES 515.70 7,900.00 588.01 4,710.61 3,189.39 600 POSTAGE AND FREIGHT 2.82 2,000.00 0.00 303.00 1,697.00 15 DUTILITY SERVICES 15,920.96 170,000.00 11,269.89 79,582.45 90,417.55 47 REPTALS 5,146.15 15,000.00 0.00 477.86 14,522.14 3 GENERAL INSURANCE 9,222.84 190,000.00 17,311.87 141,050.12 48,949.88 74 OTHER CURRENT CHARGES 0.00 2,835.00 0.00 90.00 2,745.00 3 COUNTY SHARE OF SURCHARGE 0.00 2,835.00 0.00 90.00 14,113.00 00 OFFICE SUPPLIES 308.29 500.00 0.00	ACCOUNTING AND AUDITING	0.00	4,595.00	1,128.75	3,885.00	710.00	85
No. No. No. Autom	CONTRACTUAL SERVICES	8,801.91	144,572.00	4,210.11	200,283.45	55,711.45 -	139
TRAVEL 66.83 2,000.00 0.00 2,000.00 0.00 COMMUNICATION SERVICES 515.70 7,900.00 588.01 4,710.61 3,189.39 600 POSTAGE AND FREIGHT 2.82 2,000.00 0.00 303.00 1,697.00 15 UTILITY SERVICES 15,920.96 170,000.00 11,269.89 79,582.45 90,417.55 47 RENTALS 5,146.15 15,000.00 0.00 9,456.36 3,339.64 74 REPAIR & MAINTENANCE 9,222.84 190,000.00 17,311.87 141,050.12 48,949.88 74 OTHER CURRENT CHARGES 0.00 2,835.00 0.00 90.00 2,745.00 30 COUNTY SHARE OF SURCHARGE 0.00 14,113.00 0.00 14,113.00 0.00 14,113.00 0 0 OPERATING SUPPLIES 308.29 500.00 0.00 480.37 10.37 - 102 CHEMICALS TREATMENT 4,393.92 7,000.00 6,106.35 34,617.45 5,382.55 49	IT SUPPORT CONTRACTS	30.79	4,700.00	41.87	2,619.66	2,080.34	56
COMMUNICATION SERVICES 515.70 7,900.00 588.01 4,710.61 3,189.39 60 POSTAGE AND FREIGHT 2.82 2,000.00 0.00 303.00 1,697.00 15 UTILITY SERVICES 15,920.96 170,000.00 11,269.89 79,582.45 90,417.55 47 RENTALS 5,146.15 15,000.00 0.00 477.86 14,522.14 3 GENERAL INSURANCE 708.26 - 12,796.00 0.00 9,456.36 3,339.64 74 REPAIR & MAINTENANCE 9,222.84 190,000.00 17,311.87 141,050.12 48,949.88 74 OTHER CURRENT CHARGES 0.00 2,835.00 0.00 90.00 2,745.00 3 COUNTY SHARE OF SURCHARGE 0.00 14,113.00 0.00 97.00 403.00 19 OPERATING SUPPLIES 308.29 500.00 0.00 97.00 403.01 102 CHEMICALS TREATMENT 41.07 470.00 0.00 480.37 10.37 - 102 CHEMICALS TREATMENT	CONTRACT SERV-FDEP SRF EMGY TANK REI	0.00	0.00	0.00	425,354.00	425,354.00 -	0
POSTAGE AND FREIGHT 2.82 2,000.0 0.00 303.00 1,697.00 15 UTILITY SERVICES 15,920.96 170,000.00 11,269.89 79,582.45 90,417.55 47 RENTALS 5,146.15 15,000.00 0.00 477.86 14,522.14 3 GENERAL INSURANCE 708.26 - 12,796.00 0.00 9,456.36 3,339.64 74 REPAIR & MAINTENANCE 9,222.84 190,000.00 17,311.87 141,050.12 48,949.88 74 OTHER CURRENT CHARGES 0.00 2,835.00 0.00 90.00 2,745.00 3 COUNTY SHARE OF SURCHARGE 0.00 14,113.00 0.00 14,113.00 0.00 14,113.00 0 OFFICE SUPPLIES 308.29 500.00 0.00 97.00 403.00 19 OPERATING SUPPLIES 308.29 500.00 0.00 97.00 403.07 10.37 - 102 CHEMICALS TREATMENT 4,393.92 70,000.00 6,106.35 34,617.45 35,382.55 49 <td>TRAVEL</td> <td>65.83</td> <td>2,000.00</td> <td>0.00</td> <td>0.00</td> <td>2,000.00</td> <td>0</td>	TRAVEL	65.83	2,000.00	0.00	0.00	2,000.00	0
UTILITY SERVICES15,920.96170,000.0011,269.8979,582.4590,417.5547RENTALS5,146.1515,000.000.00477.8614,522.143GENERAL INSURANCE708.26 -12,796.000.009,456.363,339.6474REPAIR & MAINTENANCE9,222.84190,000.0017,311.87141,050.1248,949.8874OTHER CURRENT CHARGES0.002,835.000.0090.002,745.003COUNTY SHARE OF SURCHARGE0.0014,113.000.0090.002,745.009OPERATING SUPPLIES308.29500.000.0097.00403.0019OPERATING SUPPLIES41.07470.000.00480.3710.37 -102CHEMICALS TREATMENT4,393.9270,000.006,106.3534,617.4535,382.5549SMALL TOOLS39.997,000.000.004,558.262,441.7460	COMMUNICATION SERVICES	515.70	7,900.00	588.01	4,710.61	3,189.39	60
RENTALS5,146.1515,000.000.00477.8614,522.143GENERAL INSURANCE708.26 -12,796.000.009,456.363,39.6474REPAIR & MAINTENANCE9,222.84190,000.0017,311.87141,050.1248,949.8874OTHER CURRENT CHARGES0.002,835.000.0090.002,745.003COUNTY SHARE OF SURCHARGE0.0014,113.000.000.0014,113.000OFFICE SUPPLIES308.29500.000.0097.00403.0019OPERATING SUPPLIES909.2930,575.00787.9618,211.6612,363.3460IT OPERATING SUPPLIES41.07470.000.00480.3710.37 -102CHEMICALS TREATMENT4,393.9270,000.006,106.3534,617.4535,382.5549SMALL TOOLS39.997,000.000.004,558.262,441.7460	POSTAGE AND FREIGHT	2.82	2,000.00	0.00	303.00	1,697.00	15
GENERAL INSURANCE 708.26 - 12,796.00 0.00 9,456.36 3,339.64 74 REPAIR & MAINTENANCE 9,222.84 190,000.00 17,311.87 141,050.12 48,949.88 74 OTHER CURRENT CHARGES 0.00 2,835.00 0.00 90.00 2,745.00 3 COUNTY SHARE OF SURCHARGE 0.00 14,113.00 0.00 0.00 14,113.00 0 OFFICE SUPPLIES 308.29 500.00 0.00 97.00 403.00 19 OPERATING SUPPLIES 308.29 30,575.00 787.96 18,211.66 12,363.34 60 IT OPERATING SUPPLIES 41.07 470.00 0.00 480.37 10.37 - 102 CHEMICALS TREATMENT 4,393.92 70,000.00 6,106.35 34,617.45 35,382.55 49 SMALL TOOLS 39.99 7,000.00 0.00 4,558.26 2,441.74 65	UTILITY SERVICES	15,920.96	170,000.00	11,269.89	79,582.45	90,417.55	47
REPAIR & MAINTENANCE 9,222.84 190,000.00 17,311.87 141,050.12 48,949.88 74 OTHER CURRENT CHARGES 0.00 2,835.00 0.00 90.00 2,745.00 3 COUNTY SHARE OF SURCHARGE 0.00 14,113.00 0.00 0.00 14,113.00 0 OFFICE SUPPLIES 308.29 500.00 0.00 97.00 403.00 19 OPERATING SUPPLIES 999.29 30,575.00 787.96 18,211.66 12,363.34 60 IT OPERATING SUPPLIES 41.07 470.00 0.00 480.37 10.37 - 102 CHEMICALS TREATMENT 4,393.92 70,000.00 6,106.35 34,617.45 35,382.55 49 SMALL TOOLS 39.99 7,000.00 0.00 4,558.26 2,441.74 65	RENTALS	5,146.15	15,000.00	0.00	477.86	14,522.14	3
OTHER CURRENT CHARGES 0.00 2,835.00 0.00 90.00 2,745.00 3 COUNTY SHARE OF SURCHARGE 0.00 14,113.00 0.00 0.00 14,113.00 0 OFFICE SUPPLIES 308.29 500.00 0.00 97.00 403.00 19 OPERATING SUPPLIES 909.29 30,575.00 787.96 18,211.66 12,363.34 60 IT OPERATING SUPPLIES 41.07 470.00 0.00 480.37 10.37 - 102 CHEMICALS TREATMENT 4,393.92 70,000.00 6,106.35 34,617.45 35,382.55 49 SMALL TOOLS 39.99 7,000.00 0.00 4,558.26 2,441.74 65	GENERAL INSURANCE	708.26 -	12,796.00	0.00	9,456.36	3,339.64	74
COUNTY SHARE OF SURCHARGE0.0014,113.000.0014,113.000OFFICE SUPPLIES308.29500.000.0097.00403.0019OPERATING SUPPLIES909.2930,575.00787.9618,211.6612,363.3460IT OPERATING SUPPLIES41.07470.000.00480.3710.37 -102CHEMICALS TREATMENT4,393.9270,000.006,106.3534,617.4535,382.5549SMALL TOOLS39.997,000.000.004,558.262,441.7465	REPAIR & MAINTENANCE	9,222.84	190,000.00	17,311.87	141,050.12	48,949.88	74
OFFICE SUPPLIES 308.29 500.00 0.00 97.00 403.00 19 OPERATING SUPPLIES 909.29 30,575.00 787.96 18,211.66 12,363.34 60 IT OPERATING SUPPLIES 41.07 470.00 0.00 480.37 10.37 - 102 CHEMICALS TREATMENT 4,393.92 70,000.00 6,106.35 34,617.45 35,382.55 49 SMALL TOOLS 39.99 7,000.00 0.00 4,558.26 2,441.74 65	OTHER CURRENT CHARGES	0.00	2,835.00	0.00	90.00	2,745.00	3
OPERATING SUPPLIES909.2930,575.00787.9618,211.6612,363.3460IT OPERATING SUPPLIES41.07470.000.00480.3710.37 -102CHEMICALS TREATMENT4,393.9270,000.006,106.3534,617.4535,382.5549SMALL TOOLS39.997,000.000.004,558.262,441.7465	COUNTY SHARE OF SURCHARGE	0.00	14,113.00	0.00	0.00	14,113.00	0
IT OPERATING SUPPLIES 41.07 470.00 0.00 480.37 10.37 - 102 CHEMICALS TREATMENT 4,393.92 70,000.00 6,106.35 34,617.45 35,382.55 49 SMALL TOOLS 39.99 7,000.00 0.00 4,558.26 2,441.74 65	OFFICE SUPPLIES	308.29	500.00	0.00	97.00	403.00	19
CHEMICALS TREATMENT 4,393.92 70,000.00 6,106.35 34,617.45 35,382.55 49 SMALL TOOLS 39.99 7,000.00 0.00 4,558.26 2,441.74 65	OPERATING SUPPLIES	909.29	30,575.00	787.96	18,211.66	12,363.34	60
SMALL TOOLS 39.99 7,000.00 0.00 4,558.26 2,441.74 65	IT OPERATING SUPPLIES	41.07	470.00	0.00	480.37	10.37 -	102
	CHEMICALS TREATMENT	4,393.92	70,000.00	6,106.35	34,617.45	35,382.55	49
SAFETY EQUIPMENT 0.00 1,000.00 0.00 51.98 948.02 5	SMALL TOOLS	39.99	7,000.00	0.00	4,558.26	2,441.74	65
	SAFETY EQUIPMENT	0.00	1,000.00	0.00	51.98	948.02	5

City of Bushnell APRIL 2024 WASTEWATER FUND REVENUE-EXPENSE REPORT

05/21/2024 04:13 PM

Description (Expenditure)	Prior Yr Expd	Budgeted	Current Expd	YTD Expended	Unexpended	% Expd
IT LICENSES	374.05	2,452.00	441.50	1,529.09	922.91	62
OPERATING SUPPLIES - FUEL	699.13	17,000.00	862.33	4,791.10	12,208.90	28
BOOKS, PUBS, AND SUBS	225.00	2,000.00	0.00	0.00	2,000.00	0
EDUCATION	302.50	12,000.00	0.00	100.00	11,900.00	1
BAD DEBT EXPENSE	0.00	0.00	0.00	19.73 -	19.73	0
2017 WATER & SEWER BOND INTEREST	26,504.15	52,070.00	25,701.30	52,069.50	0.50	100
INTEREST SRF 676060 WEBSTER	0.00	6,074.00	0.00	3,207.58	2,866.42	53
SRF WW600440 SERVICE FEE EXPENSE	0.00	0.00	0.00	4,225.00	4,225.00 -	0
WASTEWATER UTILITY FUND Expenditure To	92,575.70	1,070,572.00	80,943.24	1,397,564.50	326,992.50 -	131

425 WASTEWATER UTILITY FUND	Prior	Current	YTD
Revenues:	115,814.96	151,112.09	973,416.61
Expenditures:	92,575.70	80,943.24	1,397,564.50
Net Income:	23,239.26	70,168.85	424,147.89 -

Grand Totals	Prior	Current	YTD
Revenues:	115,814.96	151,112.09	973,416.61
Expenditures:	92,575.70	80,943.24	1,397,564.50
Net Income:	23,239.26	70,168.85	424,147.89 -

City of Bushnell APRIL 2024 SANITATION FUND REVENUE-EXPENSE REPORT

05/21/2024 04:14 PM

Revenue Account Range: 430-314-1200 to 430-389-1000 Expend Account Range: 430-3400-000-0000 to 430-3400-582-7204 Print Zero YTD Activity: No	Include Non-Anticipated: Yes Include Non-Budget: No			Year To Date As Of: 04/30/24 Current Period: 04/01/24 to 04/30/24 Prior Year: 04/01/23 to 04/30/23			
Description (Revenue)	Prior Yr Rev	Anticipated	Curr Rev	YTD Rev	Excess/Deficit	% Real	
CITY SURCHARGE	1,573.55	17,000.00	1,714.74	11,226.02	5,773.98 -	66	
SAFETY GRANT PROCEEDS	0.00	500.00	0.00	0.00	500.00 -	0	
INSURANCE PROCEEDS	555.00	0.00	0.00	0.00	0.00	0	
PENALTIES AND RECONNECTS	292.38	4,423.00	389.62	2,909.07	1,513.93 -	66	
MISCELLANEOUS - MOWING FEES	0.00	200.00	0.00	180.00	20.00 -	90	
RESIDENTIAL GARBAGE	27,434.55	301,520.00	29,697.09	192,182.62	109,337.38 -	64	
COMMERCIAL GARBAGE	37,934.80	420,667.00	39,052.64	256,701.61	163,965.39 -	61	
EXTRAORDINARY GARBAGE	1,861.75	25,000.00	1,500.00	11,559.61	13,440.39 -	46	
MISCELLANEOUS REVENUES	846.00	3,500.00	0.00	1,008.30	2,491.70 -	29	
MISCELLANEOUS - NSF	0.00	0.00	0.00	40.00	40.00	0	
INTEREST	429.96	250.00	505.14	3,251.22	3,001.22	***	
SANITATION FUND Revenue Totals	70,927.99	773,060.00	72,859.23	479,058.45	294,001.55 -	61	
Description (Expenditure)	Prior Yr Expd	Budgeted	Current Expd	YTD Expended	Unexpended	% Expd	
SANITATION:	0.00	0.00	0.00	0.00	0.00	0	
EXECUTIVE SALARIES	2,184.43	30,074.00	2,313.36	17,185.70	12,888.30	57	
REGULAR SALARIES	10,474.03	144,032.00	13,897.79	89,780.87	54,251.13	62	
OTHER SALARIES, OT, HOLIDAY	918.49	5,678.00	1,518.97	9,695.83	4,017.83 -	171	
SPECIFIED COMPENSATION	0.00	2,836.00	0.00	0.00	2,836.00	0	
FICA TAXES	656.26	11,322.00	979.12	6,015.45	5,306.55	53	
MEDICARE TAXES	153.48	2,648.00	229.52	1,407.40	1,240.60	53	
RETIREMENT CONTRIBUTION	0.00	0.00	384.85	645.39	645.39 -	0	
REGULAR EMPLOYEE PENSION PLAN REPP	1,383.34	15,019.00	892.41	6,246.87	8,772.13	42	
DEFERRED COMP-CITY SHARE	19.62	288.00	29.51	433.40	145.40 -	150	
REGULAR EMPLOYEE DEFINED CONTRIBUTI	193.03 -	4,657.00	92.18	4,353.03	303.97	93	

City of Bushnell APRIL 2024 SANITATION FUND REVENUE-EXPENSE REPORT

Description (Expenditure)	Prior Yr Expd	Budgeted	Current Expd	YTD Expended	Unexpended	% Expd
GROUP INSURANCE	3,172.07	30,008.00	1,902.35	13,076.66	16,931.34	44
GROUP INSURANCE (DEPENDENT)	740.93	12,215.00	799.96	5,599.72	6,615.28	46
GROUP INSURANCE (RETIREES)	137.89	4,892.00	137.89	2,613.85	2,278.15	53
GROUP INSURANCE HRA	693.94	9,000.00	417.10	3,170.88	5,829.12	35
WORKMEN'S COMPENSATION INSURANCE	0.00	7,814.00	0.00	823.11	6,990.89	11
ACCOUNTING & AUDITING	0.00	4,595.00	1,128.75	3,885.00	710.00	85
CONTRACTUAL SERVICES	0.00	572.00	0.00	0.00	572.00	0
IT SUPPORT CONTRACTS	61.59	8,175.00	83.75	4,014.36	4,160.64	49
TRAVEL PER DIEM	0.00	200.00	0.00	0.00	200.00	0
COMMUNICATION SERVICES	40.27	500.00	40.65	283.56	216.44	57
POSTAGE AND FREIGHT	0.00	857.00	175.00	175.00	682.00	20
RENTALS	0.00	1,500.00	0.00	0.00	1,500.00	0
GENERAL INSURANCE	472.17 -	18,062.00	0.00	12,236.55	5,825.45	68
REPAIR & MAINTENANCE	4,258.36	56,000.00	7,268.64	45,549.01	10,450.99	81
OTHER CURRENT CHARGES	709.59	7,000.00	314.26	2,701.81	4,298.19	39
LANDFILL CHARGES	25,050.90	180,000.00	13,588.15	99,361.95	80,638.05	55
OPERATING SUPPLIES	767.93	14,575.00	63.86	12,011.38	2,563.62	82
IT OPERATING SUPPLIES	0.00	940.00	0.00	173.66	766.34	18
OPERATING SUPPLIES - FUEL	3,098.15	58,000.00	5,280.06	34,748.16	23,251.84	60
IT LICENSES	748.07	4,904.00	882.99	1,518.18	3,385.82	31
EDUCATION	0.00	1,000.00	0.00	62.17	937.83	6
BAD DEBT EXPENSE	27.55 -	0.00	0.00	23.00 -	23.00	0
SANITATION FUND Expenditure Totals	54,576.59	637,363.00	52,421.12	377,745.95	259,617.05	59

430 SANITATION FUND	Prior	Current	YTD
Revenues:	70,927.99	72,859.23	479,058.45
Expenditures:	54,576.59	52,421.12	377,745.95

City of Bushnell APRIL 2024 SANITATION FUND REVENUE-EXPENSE REPORT

05/21/2024 04:14 PM

Grand Totals	Prior	Current	YTD
Revenues:	70,927.99	72,859.23	479,058.45
Expenditures:	54,576.59	52,421.12	377,745.95
Net Income:	16,351.40	20,438.11	101,312.50

City of Bushnell APRIL 2024 REPP FUND REVENUE-EXPENSE REPORT

05/21/2024 04:15 PM

Revenue Account Range: 630-360-0000 to 630-368-0001 Expend Account Range: 630-6300-000-0000 to 630-6300-518-5200 Print Zero YTD Activity: No		Include Non-Anticipated: Yes Year To Date As Include Non-Budget: No Current Period: 0 Prior Year: 04/01/2			4/01/24 to 04/30/24			
Description (Revenue)	Prior Yr Rev	/ A	nticipated	Curr Rev		YTD Rev	Excess/Deficit	% Real
4NTEREST	8,89	90.47	99,506.00		0.00	61,174.37	38,331.63 -	61
REALIZED GAIN		0.00	651,707.00		0.00	0.00	651,707.00 -	0
CONTRIBUTIONS - REG EMP PENSION	10,68	37.49	78,399.00	I	0.00	37,081.08	41,317.92 -	47
REGULAR EMPLOYEE PENSION PLAN Reven	19,57	7.96	829,612.00	I	0.00	98,255.45	731,356.55 -	11
Description (Expenditure)	Prior Yr Exp	od E	udgeted	Current Ex	pd	YTD Expended	Unexpended	% Expd
REPP PENSION:		0.00	0.00		0.00	0.00	0.00	0
PROFESSIONAL SERVICES	8,45	50.00	8,492.00	1	0.00	0.00	8,492.00	0
UNREALIZED LOSS ON INVESTMENT	17,60)4.84 -	0.00		0.00	700,244.35 -	700,244.35	0
OTHER CURRENT CHARGES	8,57	74.35	48,698.00		0.00	22,658.19	26,039.81	47
PAYMENTS TO RETIREES	8,18	35.39	101,930.00		0.00	52,959.95	48,970.05	52
REGULAR EMPLOYEE PENSIO Expenditure T	7,60)4 .9 0	159,120.00	,	0.00	624,626.21 -	783,746.21	393 -
630 REGULAR EMPLOYEE PENSION P	LAN	Pri	or	Current		YTD		
F	Revenues:	19,577.9	6	0.00		98,255.45		
Exp	enditures:	7,604.9	0	0.00	(624,626.21 -		
Ne	et Income:	11,973.0	6	0.00		722,881.66		

Grand Totals	Prior	Current	YTD
Revenues:	19,577.96	0.00	98,255.45
Expenditures:	7,604.90	0.00	624,626.21 -

	City Of	⁵ Bushnell	
APRIL 2024	ALL FUNDS	REVENUE-EXPENSE	REPORT

Fund	Description	Prior Revenue	Curr Revenue	YTD Revenue	Prior Expended	Curr Expended	YTD Expended	Total Available Revenues
001	GENERAL FUND	230,391.22	204,275.69	2,444,789.81	322,038.10	317,869.84	1,889,572.52	555,217.29
131	CEMETERY FUND	3,280.00	10,728.15	18,277.40	1,775.81	2,149.45	8,801.04	9,476.36
410	ELECTRIC UTILITY FUND	866,295.15	526,059.14	3,957,565.02	602,867.37	403,600.81	2,908,812.51	1,048,752.51
420	WATER UTILITY FUND	96,113.23	109,171.02	716,257.10	68,269.11	67,529.91	491,573.68	224,683.42
425	WASTEWATER UTILITY FUND	115,814.96	151,112.09	973,416.61	92,575.70	80,943.24	1,397,564.50	-424,147.89
430	SANITATION FUND	70,927.99	72,859.23	479,058.45	54,576.59	52,421.12	379,147.20	99,911.25
630	REGULAR EMPLOYEE PENSION PLAN	19,577.96	0.00	98,255.45	7,604.90	0.00	-624,626.21	722,881.66
	Final Total	1,402,400.51	1,074,205.32	8,687,619.84	1,149,707.58	924,514.37	6,450,845.24	2,236,774.60

CITIZEN'S FORUM

(LIMITED TO 3 MINUTES PER PERSON)

ITEM # 1

SECOND AND FINAL READING OF **ORDINANCE 2024-25, AN ORDINANCE OF** THE CITY OF BUSHNELL, FLORIDA, ALLOWING AND AUTHORIZING THE **OPERATION OF GOLF CARTS ON CERTAIN** DESIGNATED CITY OF BUSHNELL MAINTAINED STREETS AND ROADS; **PROVIDING DEFINITIONS; REGULATING** THE USE OF GOLF CARTS UPON SUCH CITY STREETS AND ROADS; REGULATING PARKING OF GOLF CARTS; PROVIDING FOR **CONFLICT OF LAW; PROVIDING FOR** SEVERABILITY; AND PROVIDING FOR AN EFFECTIVE DATE.

ORDINANCE NO. 2024-25

AN ORDINANCE OF THE CITY OF BUSHNELL, FLORIDA, ALLOWING AND AUTHORIZING THE OPERATION OF GOLF CARTS ON CERTAIN DESIGNATED CITY OF BUSHNELL MAINTAINED STREETS AND ROADS; PROVIDING DEFINITIONS; REGULATING THE USE OF GOLF CARTS UPON SUCH CITY STREETS AND ROADS; REGULATING PARKING OF GOLF CARTS; PROVIDING FOR CONFLICT OF LAW; PROVIDING FOR SEVERABILITY; AND PROVIDING FOR AN EFFECTIVE DATE.

WHEREAS, Section 316.212(1), Florida Statutes, permits municipalities to allow golf carts to be operated on municipal roads provided that such vehicles may safely travel on or cross such public roads upon considering the speed, volume, and character of motor vehicle traffic using those roads or streets; and

WHEREAS, Section 316.212(4), Florida Statutes, provides that golf carts may only operate on such public roads during the hours between sunrise and sunset, unless the such golf carts may also safely operate during the hours outside sunset and sunrise hours if they possess headlights, brake lights, turn signals and windshields.

WHEREAS, Section 316.212(7), Florida Statutes, allows municipalities to enact restrictions and regulations regarding golf cart operations that are more restrictive than those contained in Section 316.212, Florida Statutes, on unlicensed golf cart operators; and

WHEREAS, the City Council of the City of Bushnell, Florida, has determined that golf carts may safely be operated in a limited manner on certain municipal roads within the City limits; and

WHEREAS, the City of Bushnell Council desires to provide additional regulations for the operation of golf carts on designated roads within City limits; and

WHEREAS, the City of Bushnell Council believes that regulating the operations of golf carts as proposed in this Ordinance promote and enhance the health, safety and welfare of its citizens.

NOW THEREFORE, BE IT ORDAINED AND ESTABLISHED BY THE CITY COUNCIL OF THE CITY OF BUSHNELL, FLORIDA, AS FOLLOWS:

GOLF CARTS

SECTION 1. DEFINITIONS

Golf Cart: The term "golf cart" is defined as stated in Florida Statutes, Subsection 320.01, as a motor vehicle that is designed and manufactured for operation on a golf course for sporting or recreational purposes and that is not capable of exceeding speeds of twenty (20) miles per hour.

Municipal Road: The term "Municipal Road" is defined as any street, road, or right-a-way under the jurisdictions of the City of Bushnell and maintained by the City.

Ordinance 2024-25

SECTION 2. OPERATION AND USE OF GOLF CARTS ON DESIGNATED MUNICIPAL ROADS

(a) Golf carts may be operated on all municipal roads subject to the provisions of this Ordinance and such other and further laws, ordinances, rules, and regulations as may hereinafter be imposed or enacted.

(b) Golf carts are prohibited from crossing, driving upon, or using the roads, highways, and right-a-ways designated and shown on **Exhibit A**, attached hereto and incorporated herein by reference. In accordance with Section 316.212, Florida Statutes, the City shall post appropriate signs along the roads designated and shown on **Exhibit A** indicating that it is not allowed and prohibited for a golf cart to cross, drive upon, or use such roads, highways, and right-a-ways.

(c) Operators shall comply with the requirements of Florida Statutes, Section 316.212, as presently constituted or hereafter enacted or imposed, which is applicable to the operation of golf carts on the forementioned designated roads, as well as the following restrictions set forth below that shall also apply within the City of Bushnell municipal boundaries.

(d) No persons shall operate golf carts on designated municipal roads without a valid driver's license issued in his or her home state.

(e) All golf carts operated under this Ordinance shall be restricted to a maximum attainable speed of twenty (20) miles per hour.

(f) All golf carts operating subject to this Ordinance must be equipped with all safety equipment currently required by Florida Statutes, rules, and regulations, as presently constituted or hereafter enacted or imposed, including efficient brakes, reliable steering apparatus, safe tires, a rearview mirror, and red reflectorized warning devices in both the front and rear at all times while operated on the designated roads.

(g) Golf carts may only be operated on the designated Municipal roads during the hours between sunrise and sunset, unless otherwise designated within exceptions below.

(g) Golf carts equipped with headlights, brake lights, turn signals, and windshields may operate at night. In accordance with the provisions of Florida Statute 322.16, as presently constituted or hereafter enacted or imposed, a person who holds a driver's license and who is under 17 years of age, when operating a golf cart after 11:00 p.m. and before 6:00 a.m., must be accompanied by a driver who holds a valid license to operate the type of vehicle being operated and is at least 21 years of age, unless that person is driving directly to or from work.

(h) In accordance with the provisions of Florida Statute 322.16, a person who holds a driver's license who is 17 years of age, when operating a golf cart after 1:00 a.m. and before 5:00 a.m., must be accompanied by a driver who holds a valid license to operate the type of vehicle being operated, and is at least 21 years of age, unless that person is driving directly to or from work.

Violations of this section shall constitute a non-criminal infraction enforceable by all duly authorized law enforcement officers pursuant to the provisions of Florida Statutes, Section 316.212(8) and 318.

(i) The City of Bushnell shall post signs along the designated roads where golf cart operation is allowed advising motorists of the possible presence of golf cart traffic and alerting the public that the operation of such golf carts is subject to the various requirements of this Ordinance.

(j) The City Manager, in the interest of the health, safety, and welfare of the citizens, residents, pedestrians, and operators of motor vehicles on the City's roads, is instructed and directed to restrict or prohibit the operation of golf carts on or upon Municipal Roads deemed unsafe by the City Manager for the operation of a golf cart.

SECTION 3. PARKING OF GOLF CARTS

(a) Golf carts are subject to the same parking requirements, regulations, and prohibition as all other motor vehicles. Golf carts are, however, prohibited from parking in designated parking lots and parking areas that expressly prohibit golf cart parking.

(b) Golf carts parked in a parking lot and parking areas that expressly prohibit golf cart parking are subject to the same fines and penalties as imposed for all other motor vehicles parked in restricted parking lots and areas.

SECTION 4. CONFLICT OF LAW

In the event this Ordinance conflicts with any Florida Statute, Ordinance of the City of Bushnell, or other applicable law or regulation, the more restrictive statute, ordinance, or regulation shall apply.

SECTION 5. SEVERABILITY

If any section, subsection, sentence, clause, or phrase of this Ordinance is, for any reason, held to be unconstitutional or unenforceable, the validity of the remaining portions of this Ordinance of the shall not be affected thereby.

SECTION 6. EFFECTIVE DATE

This Ordinance shall take effect upon its enactment by the City Council of the City of Bushnell, Florida.

THE PROPOSED Ordinance was read at the regularly scheduled meeting of the Bushnell City Council held on April 1, 2024. Upon motion made by Councilman Barnes, and seconded by Vice-Mayor Davis, it was moved that the Ordinance be published in a newspaper of general circulation in the City of Bushnell, Sumter County, Florida, in accordance with the requirements of Florida Statutes, and that the Ordinance again be presented to the City Council for a second reading and a public hearing at a regular or special meeting of the City Council, such meeting to be held not sooner than ten (10) days from the date of publication. Upon the matter being submitted to a vote, the results were as follows:

Mayor/Councilman Jessie Simmons Jr.	Yea
Councilwoman Margaret A. Thies	Yea
Councilman Dale Barnes	Yea
Vice-Mayor/Councilwoman Karen Davis	Yea
Councilman Dale Swain	Yea

THE ORDINANCE having been passed on the first reading, it was moved by _____

that the ordinance be passed and ordained on second reading pursuant to notice of public hearing published on the _______, 2024, in the Sumter Sun Times. This Motion was seconded by _______ and upon being submitted to a vote, the results were as follows:

Mayor/Councilman Jessie Simmons Jr.

Councilwoman Margaret A. Thies

Councilman Dale Barnes

Vice-Mayor/Councilwoman Karen Davis

Councilman Dale Swain

Approved by me this _____day of _____, 2024.

HONORABLE JESSIE SIMMONS JR. Mayor - Councilman

ATTEST:

Christina Dixon - City Clerk



Ordinance 2024-25

ITEM # 2

SECOND AND FINAL READING OF ORDINANCE 2024-30, AN ORDINANCE OF THE CITY OF BUSHNELL, FLORIDA, PROVIDING FOR A SMALL-SCALE COMPREHENSIVE PLAN AMENDMENT DESIGNATING CERTAIN REAL PROPERTY ANNEXED INTO THE CITY AS MFHD, MULTI -FAMILY HIGH DENSITY RESIDENTIAL, ON THE FUTURE LAND USE MAP; AND

PROVIDING AN EFFECTIVE DATE. PARCEL: N15A070 OWNERS: JESSICA MITCHELL AND JOHN MITCHELL JR.

ORDINANCE NUMBER 2024-30 Parcel Number N15A070

AN ORDINANCE OF THE CITY OF BUSHNELL, FLORIDA, PROVIDING FOR A SMALL-SCALE COMPREHENSIVE PLAN AMENDMENT DESIGNATING CERTAIN REAL PROPERTY ANNEXED INTO THE CITY AS MFHD, MULTI-FAMILY HIGH DENSITY RESIDENTIAL, ON THE FUTURE LAND USE MAP; AND PROVIDING AN EFFECTIVE DATE

WHEREAS, the City of Bushnell, Florida, has previously adopted a Comprehensive Plan which incorporated a Future Land Use Map showing the land use classification of all property located within the City limits; and

WHEREAS, subsequent to the adoption of the Comprehensive Plan and Future Land Use Map, the following described real property owned by Jessica Mitchell and John Mitchell, Jr., husband and wife, was annexed into the City:

SEE EXHIBIT "A" ATTACHED HERETO AND INCORPORATED HEREIN BY REFERENCE;

and

WHEREAS, the City Council of the City of Bushnell has determined that said land, as described in Exhibit "A" should be designated as MFHD, Multi-Family High Density Residential, land use category on the Future Land Use Map; and

WHEREAS, this amendment to the Comprehensive Plan is pursuant to the provisions for small scale amendments set forth in Chapter 163, Florida Statutes; and

WHEREAS, the Comprehensive Plan's Future Land Use Map should be amended to reflect this change.

NOW THEREFORE, BE IT ORDAINED AND ESTABLISHED BY THE CITY COUNCIL OF THE CITY OF BUSHNELL, FLORIDA, AS FOLLOWS:

1. The Future Land Use Map of the Comprehensive Plan is hereby amended to designate the following described land as MFHD, Multi-Family High Density Residential, land use classification:

SEE EXHIBIT "A" ATTACHED HERETO AND INCORPORATED HEREIN BY REFERENCE

2. This Ordinance shall take effect upon its enactment by the City Council.

THE PROPOSED Ordinance was read at the regularly scheduled meeting of the Bushnell City Council held on May 6, 2024. Upon motion made by Councilman Swain, and seconded by Councilman Barnes, it

was moved that the ordinance be published in a newspaper of general circulation in the City of Bushnell, Sumter County, Florida, in accordance with the requirements of Florida Statutes, and that the ordinance again be presented to the City Council for a second reading and a public hearing at a regular or special meeting of the City Council, such meeting to be held not sooner than ten (10) days from the date of publication. Upon the matter being submitted to a vote, the results were as follows:

Mayor/Councilman Jessie Simmons, Jr.	Yea
Councilwoman Margaret A. Thies	Absent
Vice-Mayor/Councilwoman Karen Davis	Yea
Councilman Dale Barnes	Yea
Councilman Dale Swain	Yea

Mayor/Councilman Jessie Simmons, Jr.

Councilwoman Margaret A. Thies

Vice-Mayor/Councilwoman Karen Davis

Councilman Dale Barnes

Councilman Dale Swain

Approved by me this ____ day of _____, 2024

HONORABLE JESSIE SIMMONS, JR. Mayor - Councilman

ATTEST:

Christina Dixon - City Clerk

EXHIBIT A

Ordinance Number 2024-30

Sumter County Property Appraiser Parcel Number N15A070

LOTS 10 AND 11, BLOCK C, CARVER'S SUBDIVISION, ACCORDING TO THE PLAT THEREOF AS RECORDED IN PLAT BOOK 2, PAGE(S) 47 1/2, OF THE PUBLIC RECORDS OF SUMTER COUNTY, FLORIDA.



Legend

AG

C-1

Ca

> CA CO

> > 14

R-1

R-2 R.3

RVP

R

Industrial Municipa Itie Public, Institutional, Educational

Recreation

NULL

Medium Density Residential Four units per ach High Density Residential Six units per acre Commercia

Mixed Use Overlay-subject to restriction Mixed Use: subject to Development Order

City of Bushnell Petition for Future Land Use and Zoning Map Amendment





Petitioner: Jessica & John Mitchell Jr Parcel Number(s): N15A070 Current Zoning: RMH Requested Zoning: RMF-15 **CURRENT FLU: MHDR Requested FLU: HDR**

ITEM # 3

SECOND AND FINAL READING OF ORDINANCE 2024-31, AN ORDINANCE OF THE CITY OF BUSHNELL, FLORIDA, DESIGNATING CERTAIN REAL PROPERTY ANNEXED INTO THE CITY AS A RMF-15, MULTIPLE FAMILY HIGH DENSITY RESIDENTIAL, ZONING DISTRICT; AND PROVIDING AN EFFECTIVE DATE. PARCEL: N15A070 OWNERS: JESSICA MITCHELL AND JOHN MITCHELL JR.

ORDINANCE NUMBER 2024-31 Parcel Number N15A070

AN ORDINANCE OF THE CITY OF BUSHNELL, FLORIDA, DESIGNATING CERTAIN REAL PROPERTY ANNEXED INTO THE CITY AS A RMF-15, MULTIPLE FAMILY HIGH DENSITY RESIDENTIAL, ZONING DISTRICT; AND PROVIDING AN EFFECTIVE DATE

WHEREAS, the City of Bushnell, Florida, has adopted a zoning ordinance assigning certain land use classification to all real property located within the City limits; and

WHEREAS, certain property, as described in Exhibit "A" attached hereto and incorporated herein, has been annexed into the City; and

WHEREAS, the City Council of the City of Bushnell, Florida, has determined that the most appropriate zoning classification for the property is a RMF-15, Multiple Family High Density Residential, zoning district.

NOW THEREFORE, BE IT ORDAINED AND ESTABLISHED BY THE CITY COUNCIL OF THE CITY OF BUSHNELL, FLORIDA, AS FOLLOWS:

1. The zoning classification of the land described in Exhibit "A" and located within the City limits of the City of Bushnell, Florida, is hereby designated as RMF-15, Multiple Family High Density Residential, zoning district.

2. This Ordinance shall take effect upon its enactment by the City Council.

THE PROPOSED Ordinance was read at the regularly scheduled meeting of the Bushnell City Council held on May 6, 2024. Upon motion made by Councilman Barnes, and seconded by Vice-Mayor Davis, it was moved that the ordinance be published in a newspaper of general circulation in the City of Bushnell, Sumter County, Florida, in accordance with the requirements of Florida Statutes, and that the ordinance again be presented to the City Council for a second reading and a public hearing at a regular or special meeting of the City Council, such meeting to be held not sooner than ten (10) days from the date of publication. Upon the matter being submitted to a vote, the results were as follows:

Mayor/Councilman Jessie Simmons, Jr.	Yea
Councilwoman Margaret A. Thies	Absent
Vice-Mayor/Councilwoman Karen Davis	Yea
Councilman Dale Barnes	Yea
Councilman Dale Swain	Yea

Mayor/Councilman Jessie Simmons, Jr.	
Councilwoman Margaret A. Thies	
Vice-Mayor/Councilwoman Karen Davis	
Councilman Dale Barnes	
Councilman Dale Swain	
Approved by me this day of , 20214	

HONORABLE JESSIE SIMMONS, JR. Mayor - Councilman

ATTEST:

Christina Dixon - City Clerk

EXHIBIT "A" Ordinance Number 2024-31

Sumter County Property Appraiser Parcel Number N15A070

LOTS 10 AND 11, BLOCK C, CARVER'S SUBDIVISION, ACCORDING TO THE PLAT THEREOF AS RECORDED IN PLAT BOOK 2, PAGE(S) 47 1/2, OF THE PUBLIC RECORDS OF SUMTER COUNTY, FLORIDA.

ITEM # 4

FIRST READING OF ORDINANCE 2024-32, AN ORDINANCE OF THE CITY OF BUSHNELL, FLORIDA, PROVIDING FOR A SMALL-SCALE COMPREHENSIVE PLAN AMENDMENT DESIGNATING CERTAIN REAL PROPERTY ANNEXED INTO THE CITY AS G-COMM, GENERAL COMMERCIAL, ON THE FUTURE LAND USE MAP; AND PROVIDING AN EFFECTIVE DATE. PARCEL: N07A010 OWNER: HSW ASSOCIATES, INC.

ORDINANCE NUMBER 2024-32 Parcel Number N07A010

AN ORDINANCE OF THE CITY OF BUSHNELL, FLORIDA, PROVIDING FOR A SMALL-SCALE COMPREHENSIVE PLAN AMENDMENT DESIGNATING CERTAIN REAL PROPERTY ANNEXED INTO THE CITY AS G-COMM, GENERAL COMMERCIAL, ON THE FUTURE LAND USE MAP; AND PROVIDING AN EFFECTIVE DATE

WHEREAS, the City of Bushnell, Florida, has previously adopted a Comprehensive Plan which incorporated a Future Land Use Map showing the land use classification of all property located within the City limits; and

WHEREAS, subsequent to the adoption of the Comprehensive Plan and Future Land Use Map, the following described real property owned by HSW Associates, Inc., was annexed into the City:

SEE EXHIBIT "A" ATTACHED HERETO AND INCORPORATED HEREIN BY REFERENCE;

and

WHEREAS, the City Council of the City of Bushnell has determined that said land, as described in Exhibit "A" should be designated as G-COMM, General Commercial, land use category on the Future Land Use Map; and

WHEREAS, this amendment to the Comprehensive Plan is pursuant to the provisions for small scale amendments set forth in Chapter 163, Florida Statutes; and

WHEREAS, the Comprehensive Plan's Future Land Use Map should be amended to reflect this change.

NOW THEREFORE, BE IT ORDAINED AND ESTABLISHED BY THE CITY COUNCIL OF THE CITY OF BUSHNELL, FLORIDA, AS FOLLOWS:

1. The Future Land Use Map of the Comprehensive Plan is hereby amended to designate the following described land as G-COMM, General Commercial, land use classification:

SEE EXHIBIT "A" ATTACHED HERETO AND INCORPORATED HEREIN BY REFERENCE

2. This Ordinance shall take effect upon its enactment by the City Council.

THE PROPOSED Ordinance was read at the regularly scheduled meeting of the Bushnell City Council held on ______, 2024. Upon motion made by , and seconded by ______, it was moved that the ordinance be published in a newspaper of general circulation in the City of Bushnell, Sumter County, Florida, in accordance with the requirements of Florida Statutes, and that the ordinance again be presented to the City Council for a second reading and a public hearing at a regular or special meeting of the City Council, such meeting to be held not sooner than ten (10) days from the date of publication. Upon the matter being submitted to a vote, the results were as follows:

Mayor/Councilman Jessie Simmons, Jr.	
Councilwoman Margaret A. Thies	
Vice-Mayor/ Councilwoman Karen Davis	
Councilman Dale Barnes	
Councilman Dale Swain	

Mayor/Councilman Jessie Simmons, Jr.

Councilwoman Margaret A. Thies

Vice-Mayor/ Councilwoman Karen Davis

Councilman Dale Barnes

Councilman Dale Swain

Approved by me this ____ day of _____, 20214

HONORABLE JESSIE SIMMONS, JR. Mayor - Councilman

ATTEST:

Christina Dixon - City Clerk

EXHIBIT A

Ordinance Number 2024-32

Sumter County Property Appraiser Parcel Number N07A010

Lot 10, BUSHNELL COMMERCE PARK, as recorded in Plat Book 8, Pages 22 and 22A, of the Public Records of Sumter County, Florida, LESS the South 100 feet thereof.

Memorandum

- To: Honorable Council Members
- CC: File
- From: BACE
- Date: 05/21/2024
- Re: Recommendation for Land Use and Rezoning on Parcel N07A010

After hearing the request at the May 14, 2024 Board of Adjustment Meeting, The Board of Adjustment and Code Enforcement voted to recommend that the City Council approve the land use change from Mid-High Density Residential to General Commercial and the zoning from R-3 to C-3 Thank you for your time and consideration.

Ela faubulur

Elvin J. Aubuchon B.A.C.E. Chairman

CITY OF BUSHNELL PETITION FOR LAND USE REDESIGNATION

١.

Please fill out all requested information. Application must be completely filled out and signed prior to processing. If this application is being made by an agent on behalf of the property owner, a notarized statement from the owner authorizing this application must be submitted at the time of application.

Name of Petitioner/Phone Number HSW ASSOCIATES, INC 352.793-6960
Name of Property Owner HSW ASSOC HATES, INC.
Address of Property CLD 313
Property Description (please use subdivision, block, lot and parcel number) LOT 10, BUSHINELL
COMMERCE PARK, AS RECORDED IN PBS, PG 22-22A OF THE
PUBLIC RECORDS OF SUMMER COUNTY, FLORIDA, LESS THE S 100' THERE OF
Current Land Use Designation
Requested Land Use Designation COMM
Specific Intended Use (indicate (a) type of dwelling, (b) nature of business, (c) type of industry or institution, (d) a brief description of the project, operation, etc.) RV STORAGE ω_1TH OFFICE
· · · · · · · · · · · · · · · · · · ·
· · · · · · · · · · · · · · · · · · ·
Impacts (include all known or anticipated impacts from this development, such as, (a) traffic generation, (b) lighting, noise, odor emission, (c) demand on utilities, (d) hours of operation, etc.) <u>MINIMAL TRAFFIC</u> , <u>SECURITY LIGHTING</u> , MINIMAL DEMAND ON UTILITIES, HOURS OF OPERATION 10.5, 6 DAYS A WEEK
٠
Signature of Petitioner Date 44424 Capacity: Owner, Agent, Other President, HSW Associates In
FOR OFFICE USE
Date of Hearing 5/14/24 Number of Notices 12. Number of Notices Received ()

.

.

- C-3 "General Business Arterial" This district is established to implement comprehensive plan policies to encourage economic activity and local employment opportunities. This district is intended for uses that generate large volumes of traffic. Sites will be primarily located on SR 48, CR 475, CR 48, and U.S. 301.
 - 1) Permitted uses.
 - A) Offices.
 - B) Laundromat and dry cleaning retail stores.
 - C) Convenience stores with or without fuel service.
 - D) Licensed day care centers.
 - E) Adult congregate living facilities/skilled nursing.
 - F) Financial services.
 - G) Retail sales and services/outdoor display.
 - H) Business services.
 - I) Office complex.
 - J) Medical office/clinics.
 - K) Bakery/deli.
 - L) Banks.
 - M) Game/indoor recreation facilities.
 - N) Health/exercise clubs.
 - O) Theaters.
 - P) Clubs, lodges and fraternal organizations.
 - Q) Parking garages.
 - R) Bars and lounges associated with restaurant use.
 - S) Restaurants.
 - T) Hotels/motels.
 - U) Car wash.
 - V) Repair shops except paint and body.
 - W) Mobile food vendors.
 - X) Truck stops.
 - Y) Shopping center/malls.
 - Z) Commercial recreation/entertainment/fitness facility.
 - AA) Rental storage facilities.
 - BB) Flea market.
 - CC) Kennels.
 - DD) Commercial portable or temporary structures.
 - EE) Commercial accessory structures/pole barn.
 - FF) RV Parks.
 - GG) Carnival/circus.
 - HH) Outdoor storage except parts and salvage.
 - II) Churches-parsonage.
 - JJ) Compound use.
 - KK) Private schools.
 - LL) Produce shipping and packing.
 - MM) Wholesale commercial warehousing.
 - NN) Bulk storage of fuel or other chemicals.
 - OO) Towers.
 - PP) Crematories.
 - QQ) Incinerators.
 - RR) Tents.
 - 2) Uses expressly prohibited.
 - A) Manufactured homes.
 - B) Industrial land uses.
 - C) Any use prohibited by city, state or federal law.
 - 3) Site Plan Approval.

- A) A site development plan shall be required per Article 8, Section 65-90 of this Code prior to final project approval.
- 4) Design standards.
 - A) The minimum lot area shall be one (1) acre.
 - B) The minimum lot width shall be two hundred (200) feet measured along the building setback line.
 - C) The maximum building height shall be forty (40) feet.
 - D) Minimum setback requirements:
 - 1. Front yard setback:
 - a. Local roadway: Twenty Five (25) feet.
 - b. Collector roadway: Thirty (30) feet.
 - c. Arterial roadway: Thirty five (35) feet.
 - 2. Side yard setback when adjoining:
 - a. Another lot: Twenty five (25) feet.
 - b. Local roadway: Twenty Five (25) feet.
 - c. Collector roadway: Thirty (30) feet.
 - d. Arterial roadway: Thirty five (35) feet.
 - 3. Rear yard setback: Twenty-five (25) feet.
 - E) The maximum impervious surface ratio (which includes building coverage) shall not exceed seventy (70) percent.
 - F) The maximum floor area ratio (FAR) shall not exceed fifty (50) percent within 1 mile radius of city center, and twenty-five (25) percent at other locations.



HDR Cons

C-1

0

C-M 00

1.1

R-1

R-2

R.3

RVP WRA

12

Industrial

NULL

Low Density Residential Two units per acre Medium Density Residential: Four units per acre

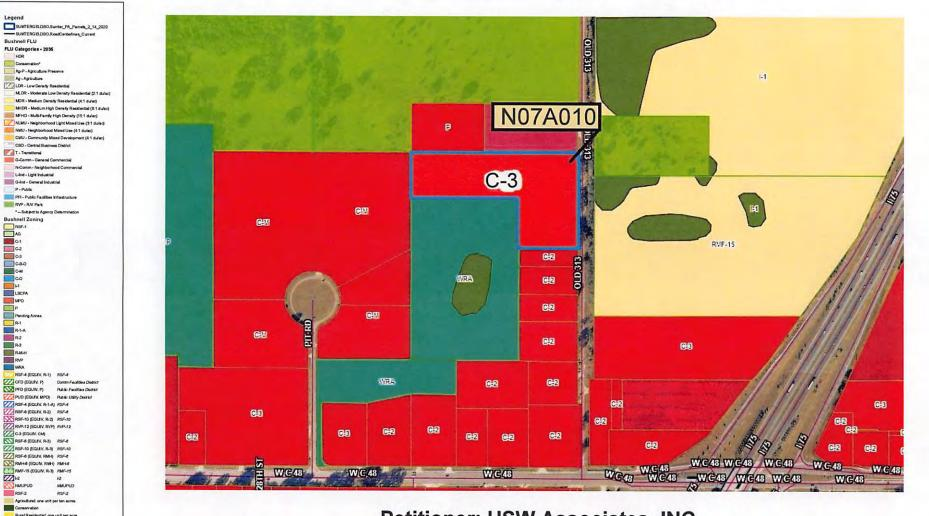
High Density Residential: Six units per acre

Public, Institutional, Educationa Recreation Mixed Use Overlan-subject to restriction

Mixed Use: subject to Development

City of Bushnell Petition for Future Land Use and Zoning Map Amendment





Petitioner: HSW Associates, INC. Parcel Number(s): N07A010 Current Zoning: R-3 Requested Zoning: C-3 **CURRENT FLU: Mid-High Density Residential Requested FLU: General Commercial**

ITEM # 5

FIRST READING OF ORDINANCE 2024-33, AN ORDINANCE OF THE CITY OF BUSHNELL, FLORIDA, DESIGNATING CERTAIN REAL PROPERTY ANNEXED INTO THE CITY AS A C-3, GENERAL BUSINESS ARTERIAL, ZONING DISTRICT; AND PROVIDING AN EFFECTIVE DATE. PARCEL: N07A010 OWNER: HSW ASSOCIATES, INC.

ORDINANCE NUMBER 2024-33 Parcel Number N07A010

AN ORDINANCE OF THE CITY OF BUSHNELL, FLORIDA, DESIGNATING CERTAIN REAL PROPERTY ANNEXED INTO THE CITY AS A C-3, GENERAL BUSINESS ARTERIAL, ZONING DISTRICT; AND PROVIDING AN EFFECTIVE DATE

WHEREAS, the City of Bushnell, Florida, has adopted a zoning ordinance assigning certain land use classification to all real property located within the City limits; and

WHEREAS, certain property, as described in Exhibit "A" attached hereto and incorporated herein, has been annexed into the City; and

WHEREAS, the City Council of the City of Bushnell, Florida, has determined that the most appropriate zoning classification for the property is a C-3, General Business Arterial, zoning district.

NOW THEREFORE, BE IT ORDAINED AND ESTABLISHED BY THE CITY COUNCIL OF THE CITY OF BUSHNELL, FLORIDA, AS FOLLOWS:

1. The zoning classification of the land described in Exhibit "A" and located within the City limits of the City of Bushnell, Florida, is hereby designated as C-3, General Business Arterial, zoning district.

2. This Ordinance shall take effect upon its enactment by the City Council.

THE PROPOSED Ordinance was read at the regularly scheduled meeting of the Bushnell City Council held on ______, 2024. Upon motion made by _______, and seconded by _______, it was moved that the ordinance be published in a newspaper of general circulation in the City of Bushnell, Sumter County, Florida, in accordance with the requirements of Florida Statutes, and that the ordinance again be presented to the City Council for a second reading and a public hearing at a regular or special meeting of the City Council, such meeting to be held not sooner than ten (10) days from the date of publication. Upon the matter being submitted to a vote, the results were as follows:

Mayor/Councilman Jessie Simmons, Jr.	
Councilwoman Margaret A. Thies	
Vice-Mayor/ Councilwoman Karen Davis	
Councilman Dale Barnes	
Councilman Dale Swain	

Mayor/Councilman Jessie Simmons, Jr.	
Councilwoman Margaret A. Thies	
Vice-Mayor/ Councilwoman Karen Davis	
Councilman Dale Barnes	
Councilman Dale Swain	

Approved by me this ____ day of _____, 2024

HONORABLE JESSIE SIMMONS, JR. Mayor - Councilman

ATTEST:

Christina Dixon - City Clerk

EXHIBIT "A" Ordinance Number 2024-33

Sumter County Property Appraiser Parcel Number N07A010

Lot 10, BUSHNELL COMMERCE PARK, as recorded in Plat Book 8, Pages 22 and 22A, of the Public Records of Sumter County, Florida, LESS the South 100 feet thereof.

CITY OF BUSHNELL PETITION FOR ZONING MAP AMENDMENT

Please fill out all requested information. The petition must be completely filled out and signed prior to processing. If this petition is being made by an agent on behalf of the property owner, a notarized statement from the owner authorizing this petition must be submitted at the time of application.

Name of Petitioner/Phone Number 1+SW ASSOCIATES INC. 352-793-14100
Name of Property Owner HSW ASSOCIATES, INC.
Address of PropertyOLD_3/3
Property Description (please use subdivision, block, lot and parcel number) LOT 10, BUSHNELL
COMMERCE PARK, AS RECORDED IN PB 8, PG 22+ 22A OF THE
PUBLIC RECORDS OF SUMTERCOUNTY, FLORIDA, LESS THE S 100' THEREOF
Current Zoning <u>R-3</u>
Requested Zoning C-3
Impacts (include all known or anticipated impacts from this development, such as, (a) traffic generation, (b)
lighting, noise, odor emission, (c) demand on utilities, (d) hours of operation, etc) minimal TRAFFIC,
SECURITY LIGHTING, MINIMAL DEMAND ON UTILITIES, HOURS OF
OPERATION 10-5, 6 DAYS AWEEK
Signature of Petitioner
Capacity: Owner, Agent, Other President HSW Associates, In
Date 4/4/24
FOR OFFICE USE
Date of Hearing 5/14/24 Number of Notices 12 Number of Notices Received

ITEM # 6

FIRST READING OF ORDINANCE 2024-34, AN ORDINANCE OF THE CITY OF BUSHNELL, FLORIDA, PROVIDING FOR A SMALL-SCALE COMPREHENSIVE PLAN AMENDMENT DESIGNATING CERTAIN REAL PROPERTY ANNEXED INTO THE CITY AS MFHD, MULTI-FAMILY HIGH DENSITY RESIDENTIAL, ON THE FUTURE LAND USE MAP; AND PROVIDING AN EFFECTIVE DATE. PARCEL: N04-072 OWNER: KATHRYN VICCHIULLO SEUFERT

ORDINANCE NUMBER 2024-34 Parcel Number N04-072

AN ORDINANCE OF THE CITY OF BUSHNELL, FLORIDA, PROVIDING FOR A SMALL-SCALE COMPREHENSIVE PLAN AMENDMENT DESIGNATING CERTAIN REAL PROPERTY ANNEXED INTO THE CITY AS MFHD, MULTI-FAMILY HIGH DENSITY RESIDENTIAL, ON THE FUTURE LAND USE MAP; AND PROVIDING AN EFFECTIVE DATE

WHEREAS, the City of Bushnell, Florida, has previously adopted a Comprehensive Plan which incorporated a Future Land Use Map showing the land use classification of all property located within the City limits; and

WHEREAS, subsequent to the adoption of the Comprehensive Plan and Future Land Use Map, the following described real property owned by Kathryn Vicchiullo, was annexed into the City:

SEE EXHIBIT "A" ATTACHED HERETO AND INCORPORATED HEREIN BY REFERENCE;

and

WHEREAS, the City Council of the City of Bushnell has determined that said land, as described in Exhibit "A" should be designated as MFHD, Multi-Family High Density Residential, land use category on the Future Land Use Map; and

WHEREAS, this amendment to the Comprehensive Plan is pursuant to the provisions for small scale amendments set forth in Chapter 163, Florida Statutes; and

WHEREAS, the Comprehensive Plan's Future Land Use Map should be amended to reflect this change.

NOW THEREFORE, BE IT ORDAINED AND ESTABLISHED BY THE CITY COUNCIL OF THE CITY OF BUSHNELL, FLORIDA, AS FOLLOWS:

1. The Future Land Use Map of the Comprehensive Plan is hereby amended to designate the following described land as MFHD, Multi-Family High Density Residential, land use classification:

SEE EXHIBIT "A" ATTACHED HERETO AND INCORPORATED HEREIN BY REFERENCE

2. This Ordinance shall take effect upon its enactment by the City Council.

THE PROPOSED Ordinance was read at the regularly scheduled meeting of the Bushnell City Council held on ______, 2024. Upon motion made by ______, it

was moved that the ordinance be published in a newspaper of general circulation in the City of Bushnell, Sumter County, Florida, in accordance with the requirements of Florida Statutes, and that the ordinance again be presented to the City Council for a second reading and a public hearing at a regular or special meeting of the City Council, such meeting to be held not sooner than ten (10) days from the date of publication. Upon the matter being submitted to a vote, the results were as follows:

Mayor/Councilman Jessie Simmons, Jr.	
Councilwoman Margaret A. Thies	
Vice-Mayor/ Councilwoman Karen Davis	
Councilman Dale Barnes	
Councilman Dale Swain	

Mayor/Councilman Jessie Simmons, Jr.

Councilwoman Margaret A. Thies

Vice-Mayor/ Councilwoman Karen Davis

Councilman Dale Barnes

Councilman Dale Swain

Approved by me this ____ day of _____, 2024

HONORABLE JESSIE SIMMONS, JR. Mayor - Councilman

ATTEST:

Christina Dixon - City Clerk

EXHIBIT A Ordinance Number 2024-34

Sumter County Property Appraiser Parcel Number N04-072

The North 372.85 feet of the Northwest ¼ of the Southeast ¼ of Section 4, Township 21 South, Range 22 East, lying West of State Road No. 475.

Memorandum

- To: Honorable Council Members
- CC: File
- From: BACE
- Date: 05/21/2024
- Re: Recommendation for Land Use and Rezoning on Parcel N04-072

After hearing the request at the May 14, 2024 Board of Adjustment Meeting, The Board of Adjustment and Code Enforcement voted to recommend that the City Council approve the land use change from General Commercial to Multi-Family High Density Residential and the zoning from C-2 to RMF-15

Thank you for your time and consideration.

Ela fanBuelen

Elvin J. Aubuchon B.A.C.E. Chairman

CITY OF BUSHNELL PETITION FOR LAND USE REDESIGNATION

Please fill out all requested information. Application must be completely filled out and signed prior to processing. If this application is being made by an agent on behalf of the property owner, a notarized statement from the owner authorizing this application must be submitted at the time of application.

Name of Petitioner/Phone Number Katthryn Vicchiullo Senfert 352-303-4310
Name of Property Owner Kathryn Vicchiullo Seufert 352-303-4310 Name of Property Owner Kathryn Vicchiullo Seufert
Address of Property 467 CR 314 Bushnell, FL 33513
Property Description (please use subdivision, block, lot and parcel number) GeoH 64-21-22-NO4-07-
NO4-072 paret#
Current Land Use Designation Med Dersty Res.
Requested Land Use Designation MFHD
Specific Intended Use (indicate (a) type of dwelling, (b) nature of business, (c) type of industry or institution, (d) a brief description of the project, operation, etc.) (csidential single function)
Impacts (include all known or anticipated impacts from this development, such as, (a) traffic generation, (b) lighting, noise, odor emission, (c) demand on utilities, (d) hours of operation, etc.)
Signature of Petitioner Date 4/2/24
Capacity: Owner, Agent, Other QWNUR
FOR OFFICE USE
Date of Hearing 5/8/2024 Number of Notices 8 Number of Notices Received 0

RMF-15 "Multiple Family High Density Residential" This district is established to implement comprehensive plan policies for managing high density residential development at a density not to exceed fifteen (15) units per acre. The RMF-15 district is established for residential high density development in the most urbanized areas that have adequate facilities in place to support the development, and where the majority of housing is within walking distance, defined as a ¼ mile radius of the City center.

- 1) Permitted uses.
 - A) Single-family conventional detached dwelling units.
 - B) Single-family attached conventional dwelling units.
 - C) Two-family (duplex) dwellings.
 - D) Multiple family dwellings.
 - E) Guest/servant quarters not to exceed thirty (30) percent of living area of the principal dwelling unit pursuant to Miscellaneous Regulations chapter of this Code.
 - F) Customary accessory structures and uses incidental to the principal structure. Accessory structures shall be limited in size to a maximum of thirty-five (35) percent of the square footage of the principal structure.
 - G) Licensed community residential homes with one to six (1-6) residents provided that a minimum of one thousand feet (1,000') separation is maintained from any other community residential home. F.S.419.001 (1)(a) F.S. 419.001(2)
 - H) Home occupations pursuant to Section 65.28 of this Code.
 - I) Neighborhood recreational facilities.
 - J) Adult congregate living facilities.
 - K) Licensed community residential homes with more than six (6) residents provided that a minimum of one thousand feet (1,000') separation is maintained from any other community residential home.
 - L) Public use recreation facilities, including marinas.
 - M) Bed and breakfast inns.
 - N) Day care center.
 - O) Public and private schools.
 - P) Community centers.
 - Q) Churches-parsonage.
 - R) Clubs, lodges and fraternal organizations.
 - S) Tents.
- 2) Uses expressly prohibited.
 - A) Manufactured homes.
 - B) Commercial land uses.
 - C) Industrial land uses.
 - D) Any use prohibited by city, state or federal law.
- 3) Design standards.
 - A) Minimum lot area shall be two thousand nine hundred four (2,904) square feet. Subdivisions may be designed to allow clustering of residential dwelling units; however, overall density may not exceed fifteen (15) dwelling units per acre.
 - B) Minimum lot width at the building setback line shall be sixty (60) feet. Minimum lot widths may be waived if clustering of units is provided.
 - C) Maximum building height shall not exceed forty (40) feet.
 - D) Minimum setback requirements:
 - 1. Front yard setback:
 - a. Local roadway: Twenty-five (25) feet.
 - b. Collector roadway: Thirty (30) feet.
 - c. Arterial roadway: Thirty five (35) feet.
 - 2. Side yard setback when adjoining:
 - a. Another lot: Ten (10) feet.
 - b. Local roadway: Twenty-five (25) feet.
 - c. Collector roadway: Thirty (30) feet.
 - d. Arterial roadway: Thirty five (35) feet.

- 3. Rear yard setback: Ten (10) feet
- 4. Where a front yard of lesser depth than required exists in front of dwellings on more than sixty (60) percent of lots of record on one (1) side of the street in any one (1) block in an RSF-15 district, the depth of the front yard for any building hereafter erected or replaced on any lot in such block need not be greater than the average depth of front yards of existing buildings.
- E) Minimum accessory uses and structures setback requirements. All accessory use buildings and uses shall be located only in the rear yard except that parking may be located in a side and front yard.
 1. Rear yard setback: Ten (10) feet
- F) The maximum impervious surface ratio (which includes building coverage) shall not exceed thirty-five (35) percent.
- G) Minimum floor area shall not be less than six hundred (600) square feet which does not include porches, garages, utility rooms, etc.
- 4) New development areas. New development areas shall be developed with neighborhoods that create a sense of place and incorporate the following features:
 - A) Supported by mixed use developments which incorporate schools, parks and open spaces and civic spaces.
 - B) Developed with an orderly transportation network that includes new collector roads and a recreational trail system.
 - C) Provision for facilities to support the development of a public transit system.
 - D) The enhanced conservation of lakes and wetlands through conservation designations, recreation areas and trails.
 - E) The identification and reservation of land, or provision of appropriate mitigation for the following public facilities and services, if it is determined that the proposed new development has an impact on the public facilities and services:
 - 1. Right-of-way for limited access, collector and local roads, bikeways and recreational trails.
 - 2. Water and wastewater treatment facility sites.
 - 3. Community and neighborhood parks.
 - 4. School sites.
 - 5. Police, EMS and fire station sites.
 - 6. Other facilities used to deliver public service.



RSF-2

Industrial

NULL

Municipalities Public, Institutional, Educationa Recreation

RSF-2 Agricultural: one unit per ten acree Conservation.

Rural Residential: one unit per acre Low Density Residential: Two units per acre Medium Density Residential: Four units per acre

High Density Residential Six units per acre

Mixed Use Overlay-subject to restrictions Mixed Use: subject to Development Orde

City of Bushnell Petition for Future Land Use and Zoning Map Amendment





Petitioner: Kathryn Vicchiullo Seufert Parcel Number(s): N04-072 Current Zoning: RSF-6 Requested Zoning: RMF-15 **CURRENT FLU: Mid-High Density Residential Requested FLU: Multifamily High Density Residential**

NEW BUSINESS

ITEM # 7

FIRST READING OF ORDINANCE 2024-35, AN ORDINANCE OF THE CITY OF BUSHNELL, FLORIDA, DESIGNATING CERTAIN REAL PROPERTY ANNEXED INTO THE CITY AS A RMF-15, MULTIPLE FAMILY HIGH DENSITY RESIDENTIAL, ZONING DISTRICT; AND PROVIDING AN EFFECTIVE DATE. PARCEL: N04-072 OWNER: KATHRYN VICCHIULLO SEUFERT

ORDINANCE NUMBER 2024-35 Parcel Number N04-072

AN ORDINANCE OF THE CITY OF BUSHNELL, FLORIDA, DESIGNATING CERTAIN REAL PROPERTY ANNEXED INTO THE CITY AS A RMF-15, MULTIPLE FAMILY HIGH DENSITY RESIDENTIAL, ZONING DISTRICT; AND PROVIDING AN EFFECTIVE DATE

WHEREAS, the City of Bushnell, Florida, has adopted a zoning ordinance assigning certain land use classification to all real property located within the City limits; and

WHEREAS, certain property, as described in Exhibit "A" attached hereto and incorporated herein, has been annexed into the City; and

WHEREAS, the City Council of the City of Bushnell, Florida, has determined that the most appropriate zoning classification for the property is a RMF-15, Multiple Family High Density Residential, zoning district.

NOW THEREFORE, BE IT ORDAINED AND ESTABLISHED BY THE CITY COUNCIL OF THE CITY OF BUSHNELL, FLORIDA, AS FOLLOWS:

1. The zoning classification of the land described in Exhibit "A" and located within the City limits of the City of Bushnell, Florida, is hereby designated as RMF-15, Multiple Family High Density Residential, zoning district.

2. This Ordinance shall take effect upon its enactment by the City Council. **THE PROPOSED** Ordinance was read at the regularly scheduled meeting of the Bushnell City Council held on _______, 2024. Upon motion made by _______, and seconded by _______, it was moved that the ordinance be published in a newspaper of general circulation in the City of Bushnell, Sumter County, Florida, in accordance with the requirements of Florida Statutes, and that the ordinance again be presented to the City Council for a second reading and a public hearing at a regular or special meeting of the City Council, such meeting to be held not sooner than ten (10) days from the date of publication. Upon the matter being submitted to a vote, the results were as follows:

Mayor/Councilman Jessie Simmons, Jr.	
Councilwoman Margaret A. Thies	
Vice-Mayor/ Councilwoman Karen Davis	
Councilman Dale Barnes	
Councilman Dale Swain	

Mayor/Councilman Jessie Simmons, Jr.	·····
Councilwoman Margaret A. Thies	
Vice-Mayor/ Councilwoman Karen Davis	
Councilman Dale Barnes	
Councilman Dale Swain	
Approved by me this day of, 2024	

HONORABLE JESSIE SIMMONS, JR. Mayor - Councilman

ATTEST:

Christina Dixon - City Clerk

EXHIBIT "A" Ordinance Number 2024-35

Sumter County Property Appraiser Parcel Number N04-072

The North 372.85 feet of the Northwest ¼ of the Southeast ¼ of Section 4, Township 21 South, Range 22 East, lying West of State Road No. 475.

CITY OF BUSHNELL PETITION FOR ZONING MAP AMENDMENT

Please fill out all requested information. The petition must be completely filled out and signed prior to processing. If this petition is being made by an agent on behalf of the property owner, a notarized statement from the owner
authorizing this petition must be submitted at the time of application. 352 - 303 - 4310
Name of Petitioner/Phone Number Kathryn Vicchiullo Seufert 352-303-4310
Name of Property Owner Kathnyn Vicchjullo - Seufert
Address of Property 461 County Rd. 314 Bushnell, FL 33513
Property Description (please use subdivision, block, lot and parcel number) The North 372.85 fect
of the N/W 1/4 of the SE 1/4 of section 4, Township 21 South,
Range 22 East, lying West of State Rd No 475. Less & except. the follow
The North 122.85ft. together withe S. (08.86ft of the North 231.71 ft. of the W. 435 ft Current Zoning of the NW 14 of the SEVA of Sect 4, township 21 5, Range 22 2.
Current Zoning of the NW 14 of the SEVA of Sect 4, township 21 S, Range 22 E.
all Ning W. of SR. No 475 Requested Zoning
Specific Intended Use (indicate (a) type of dwelling, (b) nature of business, (c) type of industry or institution, (d) a brief description of the project, operation, etc.)
RSF-15/MFHO
Impacts (include all known or anticipated impacts from this development, such as, (a) traffic generation, (b) lighting, noise, odor emission, (c) demand on utilities, (d) hours of operation, etc)
VELLITUS in place e 475
\mathcal{A}
Signature of Petitioner
Capacity: Owner, Agent, Other OWNER
Date 4 2 24
FOR OFFICE USE
Date of Hearing 5/8/24 Number of Notices 8 Number of Notices Received

NEW BUSINESS

ITEM # 8

FIRST READING OF ORDINANCE 2024-36, AN ORDINANCE OF THE CITY OF BUSHNELL, FLORIDA, ANNEXING CERTAIN REAL PROPERTY INTO THE CORPORATE LIMITS OF THE CITY BYVOLUNTARY ANNEXATION, REDEFINING THE BOUNDARIES OF THE CITY TO INCLUDE SUCH LANDS, AND PROVIDING AN EFFECTIVE DATE. PARCEL: N04-022 OWNER: JAMES & CHARLOTTE HENDERSON CO-TRUSTEES OF THE HENDERSON LIVING TRUST

ORDINANCE NUMBER 2024-36 Parcel Number: N04-022

AN ORDINANCE OF THE CITY OF BUSHNELL, FLORIDA, ANNEXING CERTAIN REAL PROPERTY INTO THE CORPORATE LIMITS OF THE CITY BY VOLUNTARY ANNEXATION, REDEFINING THE BOUNDARIES OF THE CITY TO INCLUDE SUCH LANDS, AND PROVIDING AN EFFECTIVE DATE

WHEREAS, Chapter 171, Florida Statutes, provides procedures whereby a municipality may annex real property reasonably compact and contiguous to the boundaries of the municipality upon petition of the owners of the real property; and

WHEREAS, James C. Henderson and Charlotte J. Henderson, husband and wife, and as Co-Trustees of The Henderson Living Trust, U/A dated June 5, 2023, is the owner (hereinafter "Owner") of certain real property described below, that is situated outside of the municipal limits of the City of Bushnell, Sumter County, Florida, and the Owner has petitioned that the described property be annexed to and become a part of the City of Bushnell. Said property being more particularly described as follows:

SEE LEGAL DESCRIPTION AND MAP ATTACHED HERETO AS EXHIBIT "A" AND INCORPORATED HEREIN BY REFERENCE;

and

WHEREAS, the City Council of the City of Bushnell, Florida, has determined that the subject property is the proper subject of annexation; and

WHEREAS, the Owner has formally petitioned the City Council for such voluntary annexation and that said petition bears the signature of the Owner or Owner's representative; and

WHEREAS, it has been determined by the City Council that it is in the best interest of the City of Bushnell, Florida, to have such property incorporated into the City limits; that the property is reasonably compact and contiguous to the boundaries of the City; that the requested annexation will not result in the creation of enclaves within the corporate boundaries of the City of Bushnell; and that the future use of the property to be annexed is for urban purposes.

NOW THEREFORE BE IT ORDAINED BY THE CITY COUNCIL OF THE CITY OF BUSHNELL, FLORIDA, AS FOLLOWS:

1. The following described property:

SEE EXHIBIT "A" ATTACHED HERETO AND INCORPORATED HEREIN BY REFERENCE

is hereby annexed to and is made part of the territorial boundaries of the City of Bushnell, Florida, a municipal corporation.

2. That the corporate limits and the territorial boundaries of the City of Bushnell, Sumter County, Florida, shall embrace, include, and contain the following real property lying in Sumter County, Florida, to-wit:

SEE EXHIBIT "A" ATTACHED HERETO AND INCORPORATED HEREIN BY REFERENCE

3. This ordinance shall take effect upon its enactment by the City Council.

THE PROPOSED Ordinance was read at the regularly scheduled meeting of the Bushnell City Council held on_______, 2024. Upon motion made by Councilman ________, and seconded by Councilman ________, it was moved that the ordinance be published in a newspaper of general circulation in the City of Bushnell, Sumter County, Florida, in accordance with the requirements of Florida Statutes, and that the ordinance again be presented to the City Council for a second reading and a public hearing at a regular or special meeting of the City Council, such meeting to be held not sooner than ten (10) days from the date of publication. Upon the matter being submitted to a vote, the results were as follows:

Mayor/Councilman Jessie Simmons Jr.

Councilwoman Margaret A. Thies

Councilman Dale Barnes

Councilwoman Karen Davis

Councilman Dale Swain

Mayor/Councilman Jessie Simmons Jr.	
Councilwoman Margaret A. Thies	
Councilman Dale Barnes	
Councilwoman Karen Davis	
Councilman Dale Swain	

That upon being finally passed and becoming an ordinance of the City of Bushnell, Florida, the ordinance so adopted, or a certified copy thereof, shall be filed with the Clerk of the Circuit Court in Sumter County, Florida, the Chief Administrative Office of Sumter County, and with the Department of State, State of Florida.

Approved by me this _____ day of ______, 2024.

HONORABLE JESSIE SIMMONS JR. Mayor – Councilman

ATTEST:

Christina Dixon - City Clerk

EXHIBIT "A" ORDINANCE NUMBER 2024-36

Sumter County Property Appraiser Parcel Identification Number: N04-022

Begin at the Southeast corner of Section 4, Township 21 South, Range 22 East, thence run North 264', West 609.76', South 264', East 609.76', to the Point of Beginning, in Sumter County, Florida.

Memorandum

- To: Honorable Council Members
- CC: File
- From: BACE
- Date: 05/21/2024
- Re: Recommendation for Annexation and Land Use and Rezoning Designation for Parcel N04-022

After hearing the request at the May 14, 2024 Board of Adjustment Meeting, The Board of Adjustment and Code Enforcement voted to recommend that the City Council approve the annexation, FLU amendment from Agriculture to General Commercial and Zoning amendment from R2C to C-2 Thank you for your time and consideration.

Ela fandular

Elvin J. Aubuchon B.A.C.E. Chairman

PETITION FOR VOLUNTARY ANNEXATION

TO:	THE BUSHNELL CITY COUNCIL
	City of Bushnell
	State of Florida

Come now the Owner or Legal Representative whose namets) appear below.

Mail Address 1873 W MORSE D City, State, Zip: ANTHEM, AZ 85	084
Phone No. ()	Home Cell [Business
being all of the owner(s) of the following d	lescribed property:
PARCEL NUMBER: NO4-022	SEC. 7 TWP. 21 RGE. 22
and the second sec	$ \begin{array}{l} & & \\ & & $
much descriptions on the property that is, to be seen as free, there is any of h	2

• REQUESTED CITY ZONING C-2 REQUESTED CITY LANDUSE

Do hereby petition the City council for the City of Bushnell, Florida, to annex the described property into the City of Bushnell, and to re-define the City limits of the City of Bushnell in such manner as to include such property.

Petitioner(s) hereby state.

I understand that all rules, ordinances, land development regulations and taxation of the City will apply upon annexation to the City of Bushnell. I have been provided a summary of abovementioned information

MARCH

This petition has been executed on

OWNER(S) OF LEGAL REPRESENTATIVE

CHARLOTTE J. HENDERSON Printed Name

SIGNATURE

. OUDS WITNESS

13

Tulefili Applicable Collett

C

21) 24

Printed Name	Title (if Applicable)
SWORN TO ME AND SUBSCRIBED B	EFORE ME THIS 13 DAY OF March 20 24
PERSONALLY KNOWN TO ME OR II	DENTIFICATION PROVIDED DE NO DE H
Repecca My gatt	Motion Frigona Maricopa County Maricopa County My Commission £582730 My Commission £582730 My Commission £582730
COPY OF DRIVER LICENSE ATTACHED	ILYAM MOODEBANDY DEED ATTA THED
LAND USE VERIFIED ZONING VERIFIED _	CONFIRMED BY APPLICANT
APPLICATION RECEIVED BY THE CITY OF BUSHN	IELL FLORIDA ON 20

C-2 "General Commercial" This district is established to implement comprehensive plan policies to encourage economic activity and local employment opportunities. Sites will be primarily located on SR 48, CR 475, CR 48, and U.S. 301.

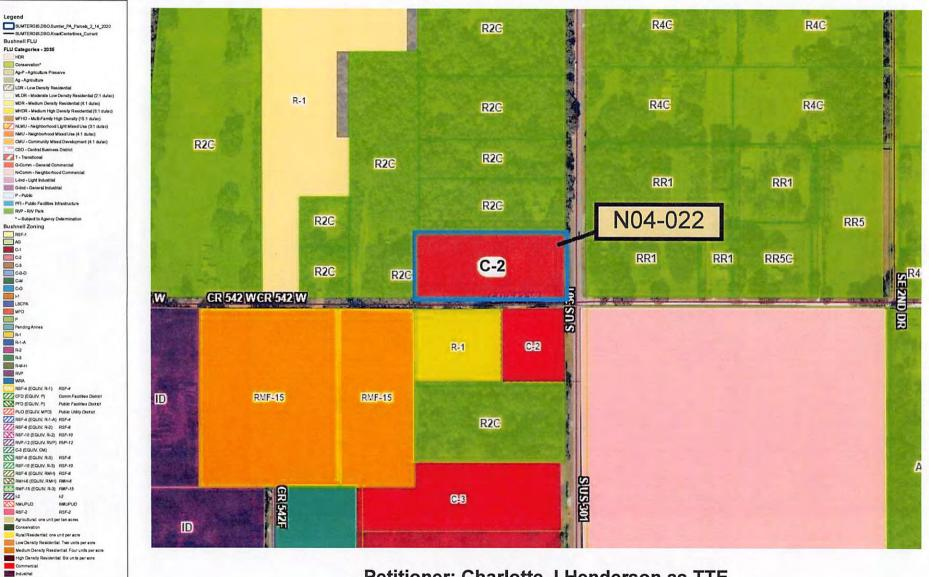
1) Permitted uses.

- A) Offices.
- B) Personal services.
- C) Laundromat and dry cleaning retail stores.
- D) Convenience stores with or without fuel service.
- E) Licensed day care centers.
- F) Single-family conventional detached dwelling units.
- G) Two-family (duplex) dwellings.
- H) Multiple family dwellings.
- I) Adult congregate living facilities/skilled nursing.
- J) Licensed Community residential homes with more than six (6) residents provided that a minimum of one thousand feet (1,000') separation is maintained from any other community residential home. F.S.419.001 (1)(a) F.S. 419.001(2)
- K) Financial services.
- L) Retail sales and services/outdoor display.
- M) Business services.
- N) Bed and breakfast inns.
- O) Office complex.
- P) Medical Office/Clinics.
- Q) Bakery/deli.
- R) Banks.
- S) Health/exercise clubs.
- T) Churches-parsonage.
- U) Game/indoor recreation facilities.
- V) Theaters.
- W) Clubs, lodges and fraternal organizations.
- X) Parking garages.
- Y) Bars and lounges associated with restaurant use.
- Z) Restaurants.
- AA) Hotels/motels.
- BB) Car wash.
- CC) Repair shops except paint and body.
- DD) Mobile food vendors.
- EE) Rental storage facilities.
- FF) Commercial portable or temporary structures.
- GG) Commercial accessory structures.
- HH) Compound use.
- II) Corporate service office.
- JJ) Commercial portable or temporary structure.
- KK) Commercial Pole barns or sheds.
- LL) Crematories.
- MM) Kennels.
- NN) Flea markets.
- OO) Tents.
- 2) Uses expressly prohibited.
 - A) Manufactured homes.
 - B) Industrial land uses.
 - C) Any use prohibited by city, state or federal law.
- 3) Site Plan Approval.

- A) A site development plan shall be required per Article 8, Section 65-90 of this Code prior to final project approval.
- 4) Design standards.
 - A) The minimum lot area shall be twelve thousand (12,000) square feet.
 - B) The minimum lot width shall be one hundred (100) feet measured along the building setback line.
 - C) The maximum building height shall be forty (40) feet.
 - D) Minimum setback requirements:
 - I. Front yard setback:
 - a. Local roadway: Twenty Five (25) feet.
 - b. Collector roadway: Thirty (30) feet.
 - c. Arterial roadway: Thirty five (35) feet.
 - 2. Side yard setback when adjoining:
 - a. Another lot: Ten (10) feet.
 - b. Local roadway: Twenty Five (25) feet.
 - c. Collector roadway: Thirty (30) feet.
 - d. Arterial roadway: Thirty five (35) feet.
 - 3. Rear yard setback: Ten (10) feet.
 - E) The maximum impervious surface ratio (which includes building coverage) shall not exceed seventy (70) percent.
 - F) The maximum floor area ratio (FAR) shall not exceed fifty (50) percent within 1 mile radius of city center, and twenty-five (25) percent at other locations.
 - G) Residential uses may be permitted as a secondary use at 2nd floor or above, subject to PUD zoning. Residential density shall not exceed 8 units/acre.

City of Bushnell Petition for Annexation Petition for Future Land Use and Zoning Map Amendment





Municipalities Public, Institutional, Educational

Mixed Use Overlay-subject to restrictions Mixed Use: subject to Development Orde

Recreation

NULL

Petitioner: Charlotte J Henderson as TTE Parcel Number(s): N04-022 Current County Zoning: R4C Requested City Zoning: C-2 County FLU: AGRICULTURE Requested City FLU: GENERAL COMMERCIAL

NEW BUSINESS

ITEM # 9

FIRST READING OF ORDINANCE 2024-37, AN ORDINANCE OF THE CITY OF BUSHNELL, FLORIDA, PROVIDING FOR A SMALL-SCALE COMPREHENSIVE PLAN AMENDMENT DESIGNATING CERTAIN REAL PROPERTY ANNEXED INTO THE CITY AS G-COMM, GENERAL COMMERCIAL, ON THE FUTURE LAND USE MAP; AND PROVIDING AN EFFECTIVE DATE. PARCEL: N04-022 OWNER: JAMES & CHARLOTTE HENDERSON CO-TRUSTEES OF THE HENDERSON LIVING TRUST

ORDINANCE NUMBER 2024-37 Parcel Number N04-022

AN ORDINANCE OF THE CITY OF BUSHNELL, FLORIDA, PROVIDING FOR A SMALL-SCALE COMPREHENSIVE PLAN AMENDMENT DESIGNATING CERTAIN REAL PROPERTY ANNEXED INTO THE CITY AS G-COMM, GENERAL COMMERCIAL, ON THE FUTURE LAND USE MAP; AND PROVIDING AN EFFECTIVE DATE

WHEREAS, the City of Bushnell, Florida, has previously adopted a Comprehensive Plan which incorporated a Future Land Use Map showing the land use classification of all property located within the City limits; and

WHEREAS, subsequent to the adoption of the Comprehensive Plan and Future Land Use Map, the following described real property owned by James C. Henderson and Charlotte J. Henderson, husband and wife, and as Co-Trustees of The Henderson Living Trust, U/A dated June 5, 2023, was annexed into the City:

SEE EXHIBIT "A" ATTACHED HERETO AND INCORPORATED HEREIN BY REFERENCE;

and

WHEREAS, the City Council of the City of Bushnell has determined that said land, as described in Exhibit "A" should be designated as G-COMM, General Commercial, land use category on the Future Land Use Map; and

WHEREAS, this amendment to the Comprehensive Plan is pursuant to the provisions for small scale amendments set forth in Chapter 163, Florida Statutes; and

WHEREAS, the Comprehensive Plan's Future Land Use Map should be amended to reflect this change.

NOW THEREFORE, BE IT ORDAINED AND ESTABLISHED BY THE CITY COUNCIL OF THE CITY OF BUSHNELL, FLORIDA, AS FOLLOWS:

1. The Future Land Use Map of the Comprehensive Plan is hereby amended to designate the following described land as G-COMM, General Commercial, land use classification:

SEE EXHIBIT "A" ATTACHED HERETO AND INCORPORATED HEREIN BY REFERENCE

2. This Ordinance shall take effect upon its enactment by the City Council.

THE PROPOSED Ordinance was read at the regularly scheduled meeting of the Bushnell City Council held on ______, 2024. Upon motion made by ______, and seconded by ______, it was moved that the ordinance be published in a newspaper of general circulation in the City of Bushnell, Sumter County, Florida, in accordance with the requirements of Florida Statutes, and that the ordinance again be presented to the City Council for a second reading and a public hearing at a regular or special meeting of the City Council, such meeting to be held not sooner than ten (10) days from the date of publication. Upon the matter being submitted to a vote, the results were as follows:

Mayor/Councilman Jessie Simmons, Jr.	
Councilwoman Margaret A. Thies	
Vice-Mayor/ Councilwoman Karen Davis	
Councilman Dale Barnes	
Councilman Dale Swain	

THE ORDINANCE having been passed on the first reading, it was moved by ______ that the ordinance be passed and ordained on second reading pursuant to notice of public hearing published on the ____ days of _____, 2024, in the Sumter County Times. This Motion was seconded by ______, and upon being submitted to a vote, the results were as follows:

Mayor/Councilman Jessie Simmons, Jr.

Councilwoman Margaret A. Thies

Vice-Mayor/ Councilwoman Karen Davis

Councilman Dale Barnes

Councilman Dale Swain

Approved by me this ____ day of _____, 2024

HONORABLE JESSIE SIMMONS, JR. Mayor - Councilman

ATTEST:

Christina Dixon - City Clerk

EXHIBIT A

Ordinance Number 2024-37

Sumter County Property Appraiser Parcel Identification Number: N04-022

Begin at the Southeast corner of Section 4, Township 21 South, Range 22 East, thence run North 264', West 609.76', South 264', East 609.76', to the Point of Beginning, in Sumter County, Florida.

NEW BUSINESS

ITEM # 10

FIRST READING OF ORDINANCE 2024-38, AN ORDINANCE OF THE CITY OF BUSHNELL, FLORIDA, DESIGNATING CERTAIN REAL PROPERTY ANNEXED INTO THE CITY AS A C-2, GENERAL COMMERCIAL, ZONING DISTRICT; AND PROVIDING AN EFFECTIVE DATE. PARCEL: N04-022 OWNER: JAMES & CHARLOTTE HENDERSON CO-TRUSTEES OF THE HENDERSON LIVING TRUST

ORDINANCE NUMBER 2024-38 Parcel Number N04-022

AN ORDINANCE OF THE CITY OF BUSHNELL, FLORIDA, DESIGNATING CERTAIN REAL PROPERTY ANNEXED INTO THE CITY AS A C-2, GENERAL COMMERCIAL, ZONING DISTRICT; AND PROVIDING AN EFFECTIVE DATE

WHEREAS, the City of Bushnell, Florida, has adopted a zoning ordinance assigning certain land use classification to all real property located within the City limits; and

WHEREAS, certain property, as described in Exhibit "A" attached hereto and incorporated herein, has been annexed into the City; and

WHEREAS, the City Council of the City of Bushnell, Florida, has determined that the most appropriate zoning classification for the property is a C-2, General Commercial, zoning district.

NOW THEREFORE, BE IT ORDAINED AND ESTABLISHED BY THE CITY COUNCIL OF THE CITY OF BUSHNELL, FLORIDA, AS FOLLOWS:

1. The zoning classification of the land described in Exhibit "A" and located within the City limits of the City of Bushnell, Florida, is hereby designated as C-2, General Commercial, zoning district.

2. This Ordinance shall take effect upon its enactment by the City Council.

THE PROPOSED Ordinance was read at the regularly scheduled meeting of the Bushnell City Council held on ______, 2024. Upon motion made by ______, and seconded by ______, it was moved that the ordinance be published in a newspaper of general circulation in the City of Bushnell, Sumter County, Florida, in accordance with the requirements of Florida Statutes, and that the ordinance again be presented to the City Council for a second reading and a public hearing at a regular or special meeting of the City Council, such meeting to be held not sooner than ten (10) days from the date of publication. Upon the matter being submitted to a vote, the results were as follows:

Mayor/Councilman Jessie Simmons, Jr.	
Councilwoman Margaret A. Thies	
Vice-Mayor/ Councilwoman Karen Davis	
Councilman Dale Barnes	
Councilman Dale Swain	

Mayor/Councilman Jessie Simmons, Jr.	
Councilwoman Margaret A. Thies	
Vice-Mayor/ Councilwoman Karen Davis	
Councilman Dale Barnes	
Councilman Dale Swain	

Approved by me this _____ day of ______, 2024

HONORABLE JESSIE SIMMONS, JR. Mayor - Councilman

ATTEST:

Christina Dixon - City Clerk

EXHIBIT "A" Ordinance Number 2024-38

Sumter County Property Appraiser Parcel Identification Number: N04-022

Begin at the Southeast corner of Section 4, Township 21 South, Range 22 East, thence run North 264', West 609.76', South 264', East 609.76', to the Point of Beginning, in Sumter County, Florida.

.

NEW BUSINESS

ITEM # 11

FIRST READING OF ORDINANCE 2024-39, AN ORDINANCE OF THE CITY OF BUSHNELL, FLORIDA, REPEALING CITY OF BUSHNELL ORDINANCE NUMBER 1975-114 REGULATING THE MAINTENANCE, KEEPING, OR HARBORING OF DOGS; PROVIDING FOR SEVERABILITY; AND PROVIDING AN EFFECTIVE DATE.

ORDINANCE NUMBER 2024-39

AN ORDINANCE OF THE CITY OF BUSHNELL, FLORIDA, REPEALING CITY OF BUSHNELL ORDINANCE NUMBER 1975-114 REGULATING THE MAINTENANCE, KEEPING, OR HARBORING OF DOGS; PROVIDING FOR SEVERABILITY; AND PROVIDING AN EFFECTIVE DATE

WHEREAS, the City of Bushnell, Florida, adopted Ordinance 1975-114 that provided for regulating the maintenance, keeping, or harboring of dogs; and

WHEREAS, the City Council of the City of Bushnell, Florida, has determined that City Ordinance 1975-114 is no longer necessary as Sumter County now handles all animal services on behalf of the City of Bushnell; and

WHEREAS, the City Council of the City of Bushnell, Florida, has determined that City Ordinance 1975-114 does not provide any regulatory function that benefits the health, safety, and welfare of the citizens of the City; and

WHEREAS, the City Council of the City of Bushnell, Florida, has determined that the City Ordinance 1975-114 does not enhance or benefit the health, safety, and welfare of the citizens of the City; and that City Ordinance 1975-114 should be repealed.

NOW THEREFORE, BE IT ORDAINED AND ESTABLISHED BY THE CITY COUNCIL OF THE CITY OF BUSHNELL, FLORIDA, AS FOLLOWS:

SECTION 1: REPEAL OF CITY OF BUSHNELL ORDINANCE 1975-114

City of Bushnell, Florida, Ordinance Number 1975-114 is hereby repealed in its entirety effective as of the effective date of this City of Bushnell, Florida, Ordinance Number 2024-39.

SECTION 2: SEVERABILITY

If any clause, section, or provision of this Ordinance shall be declared unconstitutional or invalid for any reason or cause, the remaining portion of the Ordinance shall continue to be valid and continue in full force and effect.

SECTION 3: EFFECTIVE DATE

This Ordinance shall take effect upon its enactment by the City Council.

THE PROPOSED Ordinance was read at the regularly scheduled meeting of the Bushnell City Council held on June 3, 2024. Upon motion made by _______, and seconded by _______, it was moved that the ordinance be published in a newspaper of general circulation in the City of Bushnell, Sumter County, Florida, in accordance with the requirements of Florida Statutes, and that the ordinance again be presented to the City Council for a second reading and a public hearing at a regular or special meeting of the City Council, such meeting to be held not sooner than ten (10) days from the date of publication. Upon the matter being submitted to a vote, the results were as follows:

Mayor/Councilman Jessie Simmons, Jr.	
Councilwoman Margaret A. Thies	
Vice-Mayor/ Councilwoman Karen Davis	
Councilman Dale Barnes	
Councilman Dale Swain	

Mayor/Councilman Jessie Simmons, Jr.	
Councilwoman Margaret A. Thies	
Vice-Mayor/ Councilwoman Karen Davis	
Councilman Dale Barnes	
Councilman Dale Swain	
Approved by me this day of, 2024	

HONORABLE JESSIE SIMMONS, JR. Mayor - Councilman

ATTEST:

Christina Dixon - City Clerk



CITY OF BUSHNELL AGENDA MEMO

TO: HONORABLE CITY COUNCIL

- FROM: MORGAN WILSON, ASSISTANT CITY MANAGER
- SUBJECT: ORDINANCE 2024-39 REPEALING ORDINANCE 1975-114, REGULATING MAINTENANCE, KEEPING OR HARBORING OF DOGS
- DATE: JUNE 3, 2024

It is requested that the Bushnell City Council consider the following information and recommendation(s):

BACKGROUND:

The City of Bushnell was contacted by a citizen who was concerned about verbiage incorporated in Ordinance 1975-114, which regulates the maintenance, keeping or harboring of dogs, that she interpreted to be harsh. The citizen requested City Staff to repeal this ordinance due to this language. This ordinance is extremely outdated as the City does not register dogs, nor does it operate its own animal services department.

RECOMMENDATIONS:

 Adopt Ordinance 2024-39 to repeal Ordinance 1975-114 that regulates the maintenance, keeping or harboring of dogs. AN EMERGENCY ORDINANCE PERTAINING TO AND REGULATING THE MAINTENANCE, KEEPING OR HARBORING OF DOGS; AND, PROVIDING A PENALTY FOR VIOLATION THEREOF.

BE IT ORDAINED BY THE CITY COUNCIL OF THE CITY OF BUSHNELL, FLORIDA:

<u>Section 1.</u> No dog shall be permitted to be or remain in the city without being licensed.

<u>Section 2.</u> All dogs kept in the city shall be registered as to sex, breed, name and address of the owner and name of the dog. At the time of such registration such owner shall obtain a license for such dog and shall pay a fee of \$1.00 for each dog. It shall be the duty of said owner to cause such license tag to be securely attached around the dog's neck and kept there during the license period, which period shall be from July 15th to July 14th of the ensuing year.

<u>Section 3</u>. No dog shall be permitted to run at large in the city, at any time; and, except when penned or confined, it shall be the duty of the registered owner of every dog to keep same leashed and securely muzzled.

<u>Section 4</u>. No person owning any dog shall suffer or permit such dog to run at large anywhere in the city at any time.

<u>Section 5</u>. No person owning any dog shall suffer or permit such dog to disturb the peace and quiet of the neighborhood by barking or making other loud or unusual noises.

<u>Section 6</u>. Any dog found in the city either without a license or running at large is hereby declared a nuisance and shall be impounded without notice to the owner.

<u>Section 7</u>. The fees for impounding under this ordinance shall be SEVEN (\$7.00) DOLLARS. The actual expense necessary for feeding and caring for each animal shall be added at the rate of \$1.00 per day after the day of impounding. It shall be the duty of the City Clerk to enter upon a record kept for that purpose the date of impounding, a description of the dog impounded, and a record as to whether or not such dog has been licensed and tagged as herein required.

Public notice of the impounding of such dog shall be given by posting one copy of the description of such dog and date of impounding at the pound and one copy of such notice on the bulletin board at city hall. Any such dog not redeemed by the owner thereof within five (5) days after posting of such notice by the poundkeeper shall be and he is hereby declared to be a public nuisance. The poundkeeper shall immediately thereafter kill or destroy such dog.

<u>Section 8</u>. Any person found guilty of violation of any provision of this ordinance shall on conviction be punished by Section 1-8 of the Code of Ordinances.

<u>Section 9</u>. Any ordinance or any section thereof in conflict with this ordinance is hereby repealed.

Section 10. This Ordinance shall become effective immediately upon passage.

PASSED AND APPROVED as an emergency ordinance this22ndday of January, A. D., 1975.

Chairman, City Council City of Bushnell, Florida

ATTEST:

City Glerk & Strieldand

Approved this 22nd day of January, A. D., 1975.

James The Etherdge Mayor



CITY OF BUSHNELL BUSINESS IMPACT ESTIMATE ORDINANCE 2024-39

TO: Honorable City Council

FROM: Mike Eastburn, City Manager

DATE: June 3, 2024

SUBJECT: Ordinance 2024-39 - Business Impact Estimate

Section 166.041, Florida Statutes, effective October 1, 2023, requires the City to prepare (or cause to be prepared) a business impact estimate prior to final consideration of an ordinance, subject to exemptions noted in the Law. The new law requires that the business impact estimate be posted on the City's website at the time of the published notice of the City Council's final consideration of the ordinance, or ten (10) days prior to the adoption public hearing, whichever is longer. Ordinance No. 2024-39 is proposed to be adopted by the City at the July 2024 Council meeting, and is subject to this new requirement. Following are the categories required to be addressed for the proposed ordinance based on the new legislation:

1. Summary of Proposed Ordinance 2024-39:

The purpose of this ordinance is to repeal Ordinance 1975-114, regulating the maintenance, keeping or harboring of dogs. The City of Bushnell was contacted by a citizen who was concerned about verbiage incorporated in Ordinance 1975-114, that she interpreted to be harsh. The citizen requested City Staff to repeal this ordinance due to this language. This ordinance is extremely outdated as the City does not register dogs, nor does it operate its own animal services department.

- 2. Estimate of the direct economic impact of the proposed ordinance on private, for-profit businesses in the City:
 - a. Estimate of direct compliance costs that businesses may reasonably incur if the ordinance is enacted.

The direct compliance cost for businesses is \$0.

b. Identification of any new charge or fee on businesses subject to the proposed ordinance or for which businesses will be financially responsible.

The proposed ordinance does not establish any new charges or fees.

c. An estimate of the City's regulatory costs, including an estimate of revenues from any new charges or fees that will be imposed on businesses to cover such costs.

There will be no new charges or fees imposed, and revenue will not be generated from this ordinance. The Sumter County Sheriff's Office will be charged with compliance and enforcement of this ordinance.

3. A good faith estimate of the number of businesses likely to be impacted by the ordinance:

Businesses will not be impacted by this ordinance.

4. Any additional information the board determines may be useful:

N/A

NEW BUSINESS

ITEM # 12

REQUEST FOR APPROVAL OF THE INTERLOCAL SERVICE BOUNDARY AGREEMENT BETWEEN THE CITY OF BUSHNELL AND THE CITY OF WEBSTER.

INTERLOCAL SERVICE BOUNDARY AGREEMENT BETWEEN THE CITY OF BUSHNELL AND THE CITY OF WEBSTER

This Interlocal Service Boundary Agreement (hereinafter the "Agreement") is made and entered into this _____ day of June 2024, by and between the City of Bushnell, Florida, a Florida municipal corporation (hereinafter "Bushnell"), and the City of Webster, Florida, a Florida municipal corporation (hereinafter ""Webster""). Bushnell and Webster may be collectively referenced herein as the "Parties" or individually as the "Party."

WHEREAS, Bushnell and Webster possess Municipal Home Rule Powers pursuant to Article VIII, Section 2 (b), Florida Constitution and Section 166.021, Florida Statutes; and,

WHEREAS, the Florida Interlocal Cooperation Act of 1969, Section 163.01, Florida Statutes, encourages and empowers local governments to cooperate with one another on matters of mutual interest and advantage, and provides for interlocal agreements between local governments on matters such as annexation and joint planning; and,

WHEREAS, the Local Government Comprehensive Planning and Land Development Regulation Act, Chapter 163, Part II, Florida Statutes, requires that counties and cities include in their respective planning efforts intergovernmental coordination and particularly, mechanisms for identifying and implementing joint planning areas; and,

WHEREAS, Chapter 180, Florida Statutes, provides municipalities with the power to extend utilities outside of municipal limits; and,

WHEREAS, both Bushnell and Webster have extended water and wastewater into unincorporated areas of Sumter County; and,

WHEREAS, the State Comprehensive Plan requires local governments to protect the substantial investment in public facilities that already exist and to plan for and finance new facilities in a timely, orderly, and efficient manner; and,

WHEREAS, both Bushnell and Webster find that the benefits of intergovernmental communications and coordination will accrue to both Parties.

NOW, THEREFORE, in consideration of the mutual covenants set forth in this Agreement, the receipt and sufficiency of which are hereby acknowledged, Bushnell and Webster agree as follows:

1. Incorporation of Preamble. The Preamble above is true and correct and incorporated into this Agreement as if fully set forth herein.

2. Termination of Agreement. Either Bushnell or Webster may terminate this Agreement at any time upon delivery of a notice of termination to the other Party at least 180 days prior to the proposed date of termination. A party delivering such a notice of termination as aforesaid may, in such Party's sole discretion, revoke such notice of termination at any time prior to the termination date.

3. Utility Service Areas (USA).

a. The Webster Utility Service Area (WUSA) is the area within which Webster provides water, wastewater, and reclaimed water services, consistent with Chapter 180, Florida Statutes, as indicated on the attached Map 1.

b. The Bushnell Utility Service Area (BUSA) is the area within which Bushnell provides water, wastewater, and reclaimed water services, consistent with Chapter 180, Florida Statutes, as indicated on the attached Map 2.

4. Right of First Refusal.

a. The Parties agree that retail customers and new development within their respective USA's, which require central water and/or sewer services, shall be required to connect, if available, to the respective City's water and/or sewer system.

b. Within its respective USA, each city has first right of refusal to provide water, wastewater, and reclaimed water services to a project.

c. If the City in whose USA the project is located cannot serve that project, the adjacent USA nearest to the project has the first right of refusal to serve the project.

d. If no City can serve the project, the developer may construct a system approved by the City in whose USA the system is located; and if agreed upon by the City and developer, turn the system over to that City upon completion.

5. Portion of Property in USA.

a. If at least 50% of the area of a property or combined contiguous properties under the same ownership or control, is within the WUSA, then the property shall be treated as if it were all within the WUSA for purposes of this Agreement. If at least 50% of the area of a property or combined contiguous properties under the same ownership or control is within the BUSA, then the property shall be treated as if it were all within the BUSA, then the property shall be treated as if it were all within the BUSA for purposes of this Agreement.

b. If less than 50% of the area of property or combined contiguous properties under the same ownership is within the WUSA, then it shall be outside of the WUSA for purposes of this Agreement. If less than 50% of the area of property or combined contiguous properties under the same ownership is within the BUSA, then it shall be outside of the BUSA for purposes of this Agreement.

6. Agreement Regarding Provision of Service in USA. Webster will not provide service in the BUSA, nor will Bushnell provide service in the WUSA, unless both Bushnell and Webster agree in writing to such service being provided pursuant to the provisions of this Agreement.

7. **Dispute Resolution**. Webster and Bushnell agree to resolve any dispute related to the interpretation or performance of this Agreement in the manner described in this section. Either Party may initiate the dispute resolution process by providing written notice to the other Party. Initiation of the dispute resolution process shall operate as a stay of the action which is the subject of the dispute.

Notwithstanding the foregoing, in the event that either Party determines in its sole discretion and good faith that it is necessary to file a lawsuit or other formal challenge in order to meet a jurisdictional time deadline, to obtain a temporary injunction, or otherwise to preserve a legal or equitable right related to this Agreement, such lawsuit or challenge may be filed, but upon the filing and any other act necessary to preserve the legal or

equitable right or to obtain the temporary injunction, the Parties shall thereafter promptly file a joint motion with the reviewing court or administrative law judge requesting that the case be abated in order to afford the actions provided for in this Section. If the abatement is granted, the Parties shall revert to and pursue the dispute resolution procedures set forth herein.

a. Within ten (10) days of the abatement order, the allegedly aggrieved party shall then affect the transmittal of a notice of conflict, in the form of a certified letter, to all governmental bodies involved in the dispute at issue. Upon receipt of the notice, which shall specify the areas of disagreement, the Parties agree to conduct a conflict assessment meeting at a reasonable time and place, as mutually agreed upon, within thirty (30) days of receipt of the notice of conflict.

b. If discussions between the Parties at the conflict resolution meeting fail to resolve the dispute, within forty (40) days of the receipt of the notice described in Subparagraph a, above, the Parties shall conduct mediation in the presence of a neutral third third-party mediator. If the Parties are unable to agree upon a mediator, either Party may request appointment of a mediator by the Chief Judge of the Circuit Court in and for Sumter County, Florida. The mediation contemplated by this Section is intended to be informal and non-adversarial processes with the objective of helping the Parties reach a mutually acceptable and voluntary agreement. The decision-making shall rest solely with the Parties. The mediator shall assist the Parties in identifying issues, fostering joint problem-solving and exploring settlement alternatives.

c. If the Parties are unable to reach a mediated settlement, within fifty (50) days of the receipt of the initial notice of conflict, the Parties shall hold a joint intergovernmental meeting. If the joint intergovernmental meeting does not successfully resolve the issues identified in the notice of conflict the entities participating in the dispute resolution procedures described herein may avail themselves of any otherwise available rights, including the suspension of abatement of existing actions.

d. The Parties agree that this dispute resolution procedure satisfies the requirements of Chapter 164, Florida Statutes.

8. Noticing. All notices, consents, approvals, waivers, and elections that any Party requests or gives under this Agreement will be in writing and shall be given only by hand delivery for which a receipt is obtained, or certified mail, prepaid with confirmation of delivery requested. Notices will be delivered or mailed to the addresses set forth below or as either Party may otherwise designate in writing.

If to Webster:

City of Webster Attn: City Manager 85 E Central Avenue Webster, FL 33597

If to Bushnell: City of Bushnell Attn: City Clerk 117 E. Joe P. Strickland, Jr. Ave. Bushnell, FL 33513

Notices, consents, approvals, waivers, and elections will be deemed given when received by the Party for who intended.

9. Sole Benefit. This Agreement is solely for the benefit of Bushnell and Webster, and no right or cause of action shall accrue upon or by reason hereof, to or for the benefit of any third party. Nothing in this Agreement, either expressed or implied, is intended or shall be construed to confer upon or give any person, corporation or governmental entity other than the Parties any right, remedy or claim under or by reason of this Agreement or any provisions or conditions herein contained shall inure to the sole benefit of and shall be binding upon the Parties and their respective representatives, successors and assigns.

10. Authority. Bushnell and Webster each represent and warrant to the other its respective authority to enter into this Agreement, and acknowledge the validity and enforceability of this Agreement. Bushnell and Webster each represent, warrant and covenant that this Agreement, when executed, will constitute a legal, valid and binding contract enforceable by the Parties in accordance with its terms, and that the enforceability hereof is not subject to any impairment by the applicability of any public policy or police powers.

11. Enforcement. This Agreement shall be enforceable by the Parties hereto in accordance with the provisions set forth in Section 7 hereinabove.

12. Defense. If this Agreement or any portion hereof is challenged by any judicial, administrative, or appellate proceeding (each Party hereby covenanting with the other Party not to initiate or acquiesce to such challenge or not to appeal any decision invalidating any portion of this Agreement), the Parties collectively and individually agree, at their individual sole cost and expense, to defend in good faith its validity through to a final judicial determination, unless both Parties mutually agree in writing not to defend such challenge or not to appeal any decision invalidating any portion of this Agreement.

13. Periodic Review. Each month, during the term of this Agreement, the City Manager or City's designee for Bushnell and for Webster shall meet to discuss and resolve any issues or concerns related to this Agreement. The Parties may mutually agree to a different time frame for such meetings to be held.

14. Amendments. Amendments may be proffered by either Party at any time. Proposed amendments shall be in writing and must be approved by both the City Council of Bushnell and the City Council of Webster or shall be considered not adopted.

15. Supremacy. The Parties agree and covenant, having given and received valuable consideration for the promises and commitments made herein, that it is their desire, intent and firm agreement to be bound by and observe the terms of this Agreement wherever such terms are more stringent than those subsequently enacted by the Legislature. Should the terms of this Agreement conflict with previous agreements between the Parties, the terms of this Agreement shall control.

16. Entire Understanding. Except as otherwise set forth herein, this Agreement embodies and constitutes the entire understanding of the Parties with respect to the subject matters addressed herein, and all prior agreements, understandings, representations and statements, oral or written, are superseded by this Agreement.

17. Governing Law and Venue. The laws of the State of Florida shall govern this Agreement, and venue for any action to enforce the provisions of this Agreement shall only be in the Circuit Court in and for Sumter County, Florida. Federal Jurisdiction and

venue, if applicable, shall only be in the Middle District of Florida, Tampa Division. If circumstances arise which cause a conflict between this Section and Section 7 ("Dispute Resolution"), Section 7 shall control.

18. Severability. If any part, term or provision of this Agreement is held to be illegal, in conflict with any law or otherwise invalid, the remaining portion or portions shall be considered severable and not be affected by such determination, and the rights and obligations of the Parties shall be construed and enforced as if the Agreement did not contain the particular part, term or provisions held to be illegal or invalid.

19. Preparation of Agreement. Each Party and its counsel have had an opportunity to review and suggest revisions to the language of this Agreement. Accordingly, no provision of this Agreement shall be construed for or against or interpreted to the benefit or disadvantage of any party by reason of any party having or being deemed to have drafted such provision.

20. Time of the Essence. Time is of the essence with respect to all matters contained herein.

21. Captions. The captions of the paragraphs of this Agreement are for convenience only and shall not control or affect the meaning, interpretation or construction of any of the provisions of this Agreement.

22. No Waiver. No waiver of any provision of this Agreement shall be effective unless it is in writing and signed by the party against whom it is asserted, and any such written waiver shall only be applicable to the specific instance to which it relates and shall not be deemed to be a continuing or future waiver.

23. Cooperation. Both Parties agree to cooperate fully with each other to carry out effectively the intent of this Agreement in accordance herewith and the satisfaction and compliance with all of the conditions and requirements set forth herein and shall execute such instruments and perform such acts as may be reasonably requested by either Party hereto.

IN WITNESS WHEREOF, each of the undersigned has executed this Agreement on behalf of the respective Party set forth below, pursuant to the authority granted to each of the undersigned in the resolution by which each Party approved and adopted this Agreement.

CITY COUNCIL OF THE CITY OF WEBSTER, FLORIDA

Anagalys Vigoa, Mayor

CITY COUNCIL OF THE CITY OF BUSHNELL, FLORIDA

Jessie Simmons, Jr., Mayor

ATTEST:

Amy Flood, City Clerk ATTEST:

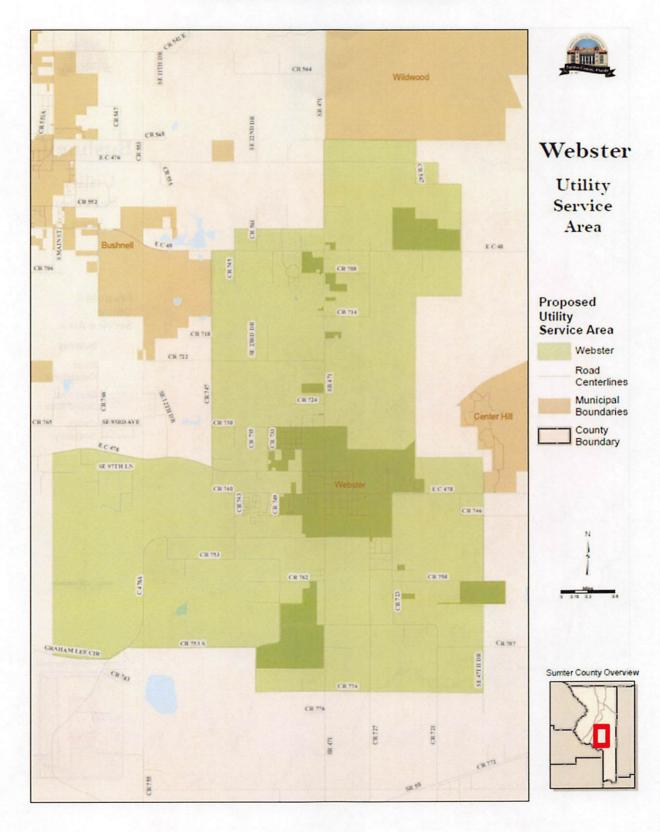
Christina Dixon, City Clerk

Approved as to form and Legality:

William L. Colbert, City Attorney

Felix Adams, City Attorney

Map 1 Webster Utility Service Area (WUSA)



CR 514 1 000 01416 CR 479 105 701 Bushnell R EC.478 Utility Service Area Proposed Utility Service Area S SRATI CR 532 E CRSIS 4 . Bushnell CR 326 CR 546A Road Centerlines CR 564 CRUTCH Municipal Boundaries CREAT CR 561 County Boundary EC.a CR 651 CR 714 CR 631 CHES CR6.M CRELAN CR 722 CR6N SW NTHAVE CR.766 N CR 765 W.C.478 EC Ca 200 COLUMN ST CR 138 CR673 179 CR 153 CANA CR 721 CR 753 S CR 727 CR 63. Sumter County Overview CR 178 12 10

Map 2 Bushnell Utility Service Area (BUSA)

NEW BUSINESS

ITEM # 13

REQUEST FOR APPROVAL OF CR 313 BETWEEN CR 48 TO JUST NORTH OF FIRE STATION 22 DRIVEWAY AGREEMENT BETWEENTHE CITY OF BUSHNELL AND SUMTER COUNTY.

CR 313 BETWEEN CR 48 TO JUST NORTH OF FIRE STATION 22 DRIVEWAY AGREEMENT BETWEEN THE CITY OF BUSHNELL AND SUMTER COUNTY

This CR 313 from C 48 to Fire Station 22 Driveway Asphalt Overlay Interlocal Agreement (the "Agreement") is made and entered into this _____ day of _____ 2024, by and between the City of Bushnell ("Bushnell") and Sumter County ("County").

WHEREAS, Bushnell possesses Municipal Home Rule Powers pursuant to Article VIII, Section 2(b), Florida Constitution and Section 166.021, Florida Statutes; and

WHEREAS, the County possesses Home Rule powers pursuant to Article VIII, Section 1(g), Florida constitution and Section 125.01, Florida Statutes; and

WHEREAS, the Florida Interlocal Cooperation Act of 1969, Section 163.01, Florida Statutes, encourages and empowers local government to cooperate with one another on matters of mutual interest and advantage, and provides for Interlocal agreements between local governments on such matters as joint planning; and

WHEREAS, Bushnell and the County, after due consideration and deliberation of the existing Interlocal Service Boundary Agreements, determined this Agreement is not a conflict and does not create a precedent for conflicts with the Road Sub-Agreements of any Interlocal Service Boundary Agreements and is in the best interest of the public; and

WHEREAS, County desires to improve the access for fire and emergency medical response for the City of Bushnell from its fire station located on CR 313; and

WHEREAS, County agrees to fund the design of the connection of the asphalt overlay of CR 313 from C 48 to Fire Station 22 Driveway.

NOW, THEREFORE, in consideration of the mutual covenants set forth in this Agreement, the receipt and sufficiency of which are hereby acknowledged, Bushnell and the County agree as follow:

- 1. <u>Incorporation of Preamble.</u> The Preamble above is true, correct, and incorporated into this Agreement as if fully set forth herein.
- 2. <u>Term of Agreement.</u> The effective date shall be the date of final adoption by Bushnell or County, whichever is later but not sooner than <u>June 17, 2024</u>. The initial term of the Agreement shall be one year from the effective date of the Agreement.
- 3. <u>Renewal of Agreement.</u> This Agreement shall not be renewed.
- 4. <u>Termination of Agreement</u>. This Agreement shall terminate upon the completion of the asphalt overlay of CR 313 from C 48 to Fire Station 22 Driveway or <u>June 30, 2025</u>, whichever is earlier.
- 5. <u>Dispute Resolution</u>. Bushnell and County agree to resolve and dispute related to the interpretation or performance of this Agreement in the manner described in this section. Either Party may initiate the dispute resolution process by providing written notice to the other Party. Initiation of the dispute resolution process shall operate as a stay of the action which is the subject of the dispute.

- a. Notwithstanding the foregoing, in the event that either Party determines in its sole discretion and good faith that it is necessary to file a lawsuit or other formal challenge in order to meet a jurisdictional time deadline, to obtain a temporary injunction, or otherwise to preserve a legal or equitable right related to this Agreement, such lawsuit or challenge may be filed, but upon the filing and any other act necessary to preserve the legal or equitable right or to obtain the temporary injunction , the Parties shall thereafter promptly file a joint motion with the reviewing court or administrative law judge requesting that the case be abated in order to afford the Parties an opportunity to pursue the dispute resolution procedures set forth herein. If the abatement is granted, the Parties shall revert to and pursue the dispute resolution procedures set forth herein.
- b. Within ten (10) days of the abatement order, the allegedly aggrieved party shall then effect the transmittal of a notice of conflict, in the form of a certified letter, to all governmental bodies involved in the dispute at issue. Upon receipt of the notice, which shall specify the areas of disagreement, the Parties agree to conduct a conflict assessment meeting at a reasonable time and place, as mutually agreed upon, within thirty (30) days of receipt of the notice of conflict.
- c. If discussions between the Parties at the conflict resolution meeting fail to resolve the dispute, within forty (40) days of the receipt of the notice described in subparagraph a., above, the Parties shall conduct mediation in the presence of a neutral third-party mediator. If the Parties are unable to agree upon a mediator, the County shall request the appointment of a mediator to be selected or recommended by an independent conflict resolution organization, such as the Florida Conflict Resolution Consortium. The mediation contemplated by this Section is intended to be an informal and non-adversarial process with the objective of helping the Parties reach a mutually acceptable and voluntary agreement. The decision making shall rest solely with the Parties. The mediator shall assist the Parties in identifying issues, fostering joint problem-solving and exploring settlement alternatives.
- d. If the Parties are unable to reach a mediated settlement, within fifty (50) days of the receipt of the initial notice of conflict, the parties shall hold a joint intergovernmental meeting. If the joint intergovernmental meeting does not successfully resolve the issues identified in the notice of conflict, the entities participating in the dispute resolution procedures described herein may avail themselves of any otherwise available rights, including the suspension of abatement of existing actions.
- e. The parties agree that this dispute resolution procedure satisfies the requirements of Florida Statutes.
- 6. <u>Noticing.</u> All notices, consents, approvals, waivers, and elections that any Party requests or gives under this Agreement will be in writing and shall be given only by hand delivery for which a receipt is obtained, or certified mail, prepaid with confirmation of delivery requested. Notices will be delivered or mailed to the addresses set forth below or as either Party may otherwise designated in writing.

If to the County:

Sumter County Attn: County Administrator 7375 Powell Road Wildwood, FL 34785

If to Bushnell: City of Bushnell Attn: City Manager PO Box 115 Bushnell, FL 33513

Notices, consents, approvals, waivers, and elections will be deemed given when received by the Party for whom intended.

- 7. Sole Benefit. This Agreement is solely for the benefit of Bushnell and the County, and no right or cause of action shall accrue upon or by reason hereof, to or for the benefit of any other party. Nothing in this Agreement, either expressed or implied, is intended or shall be construed to confer upon or give any person, corporation, or governmental entity other than the Parties any right, remedy or claim under or by reason of this Agreement or any provisions or conditions hereof, and all of the provisions, representations, covenants, and conditions herein contained shall inure to the sole benefit of and shall be binding upon the Parties and their respective representatives, successors and assigns.
- 8. <u>Authority.</u> Bushnell and the County each represent and warrant to the other its respective authority to enter into this Agreement, acknowledge the validity and enforceability of this Agreement. Bushnell and the County hereby represents, warrants and covenants this Agreement constitutes a legal, valid, and binding contract enforceable by the Parties in accordance with its terms, and that the enforceability hereof is not subject to any impairment by the applicability of any public policy or police powers.
- 9. <u>Enforcement.</u> This Agreement shall be enforceable by the Parties hereto by whatever remedies are available in law or equity, including but not limited to injunctive relief and specific performance.
- 10. <u>Amendments.</u> This Agreement may only be amended in writing and executed by both parties, and subject to the same authorization and approvals as the original Agreement.
- 11. <u>Entire Understanding.</u> Except as otherwise set forth herein, this Agreement embodies and constitutes the entire understanding of the Parties with respect to the subject matters addressed herein, and all prior agreements, understandings, representations, and statements, oral or written, are superseded by this Agreement.
- 12. <u>Governing Law and Venue</u>. The laws of the State of Florida shall govern this Agreement, and venue for any action to enforce the provisions of this Agreement shall lie solely and exclusively in a state court of competent jurisdiction in and for Sumter County, Florida. If circumstances arise, which cause a conflict between this paragraph and paragraph 5 ("Dispute Resolution") paragraph 5 shall control.
- 13. <u>Severability</u>. Any term or provision of this Agreement that is invalid or unenforceable in any situation in any jurisdiction shall not affect the validity or enforceability of the remaining terms and provision hereof or the validity or enforceability of the offending term or provision in any other situation or in any other jurisdiction.

- 14. <u>Bushnell Obligations.</u> Bushnell agrees to fund fifty percent (50%) of the cost for the asphalt overlay of CR 313 from C 48 to Fire Station 22 Driveway including the County's cost for the design and project management of the same.
- 15. <u>County Obligations</u>. County agrees to fund fifty percent (50%) of the costs for the asphalt overlay of CR 313 from C 48 to Fire Station 22 Driveway including the design and project management of the same.
- 16. Sunshine Law and Public Records. Both parties, shall, at all times, comply with the Florida Public Records Law, the Florida Open Meeting Law, and all other applicable laws, rules, and regulations of the State of Florida. IF EITHER PARTY HAS QUESTIONS REGARDING THE APPLICATION OF CHAPTER 119, FLORIDA STATUTES, TO THE OTHER'S DUTY TO PROVIDE PUBLIC RECORDS RELATING TO THIS AGREEMENT, CONTACT THE COUSTODIAN OF PUBLIC RECOREDS AT 352-689-4400, Sumter County Board of County Commissioners, 7375 Powell Road, Wildwood, Florida 34785 or via email at Records@sumtercountyfl.gov

IN WITNESS WHEREOF, each of the undersigned has executed this Agreement on behalf of the respective party set forth below, pursuant to the authority granted to each of the undersigned in the ordinance by which each party approved and adopted this Agreement.

COUNTY

Deputy Clerk

Craig A. Estep, Chairman

BUSHNELL

Clerk Finance Manager

Jessie Simmons, Jr., Mayor

NEW BUSINESS

ITEM # 14

AMENDING AND UPDATING THE DRESS CODE INCLUDED IN THE CITY OF BUSHNELL PERSONNEL POLICY.

Memorandum

TO: Honorable Mayor and Council Members

FROM: Ricardo Lafont, HR Director

DATE: June 3, 2024

RE: Request to modify the Dress Code policy on the City of Bushnell's Personnel Policy

Staff is asking for Council's approval to edit/update verbiage and incorporate the following into the Personnel Policy:

- Section IV A, Employee Code of Conduct item 3, Dress Code Policy
 - Proposal to update what is appropriate/inappropriate to wear while at work

Attached, please find the proposed addition in detail.

1. Dress Code

Maintaining a professional business appearance is very important to the image of the City of Bushnell. The image we project must demonstrate that we are the most professional, productive, and reliable organization in our field. Appearance is a major element of our image to the citizens of Bushnell and the outside world. Part of the impression that you make on others depends on your choice of dress, personal hygiene and courteous behavior.

As an employee of the City of Bushnell, you are expected to report to work dressed according to your work assignment. Some employees may be required to wear uniforms and/or safety equipment. Employees should speak to their supervisor for specific department guidelines.

A neat professional appearance appropriate to your work assignment is a requirement. It is expected that all employees will exercise good judgment and dress appropriately. for their jobs.

Because we work for a public entity, you are always a representative of the City of Bushnell. Part of the impression that you make on others depends on your choice of dress, personal hygiene and courteous behavior.

Acceptable office attire includes:

- Collared shirts (long or short sleeves)
- Polo shirts
- City logo apparel
- Sweaters
- Blouses
- Skirts and dresses (no higher than four inches above the knee)
- Dress pants, slacks, or khaki pants
- Capri pants
- Business appropriate shoes (open-toe footwear and sandals are acceptable for women; closed shoe style footwear for men)*
- Denim "blue jeans" may be worn on casual Fridays

*Shoes are to be worn at all times

Acceptable field personnel attire includes:

- City assigned uniforms
- Personal protective equipment (PPE) as required by work assignment
- Protective footwear as required by work assignment

- Shorts as part of City regulated uniform
- Jeans as part of City regulated uniform

Unacceptable attire includes:

- Sheer clothing without proper undergarments.
- Shorts
- Garments that are strapless (without a jacket, blouse or sweater worn over at all times).
- Outfits that have spaghetti straps (without a jacket, blouse or sweater worn over at all times).
- Tank tops with straps less than 3 inches in width (without a jacket, blouse or sweater worn over at all times).
- Workout clothes.
- Lingerie
- T-shirts with offensive words or pictures.
- Skirts or dresses that are higher than four inches above the knee.
- Clothes exposing (or that may expose) midriff/torso.
- Ripped, torn, bleached, faded or revealing clothing (i.e. low-cut blouses, seethrough garments)
- T-shirts (unless part of City regulated uniform)
- Flip-flops or beach sandals, Crocs

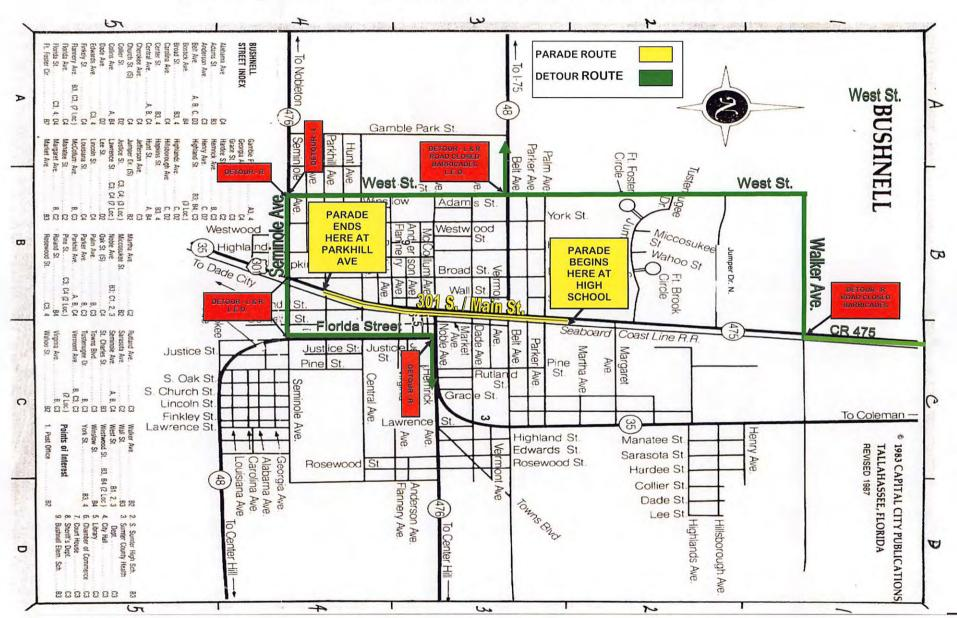
Denim "blue jeans" may be worn on casual Fridays or as a part of a City issued uniform. If meeting with a vendor or customer, business professional attire is expected, no exceptions. Special events and work situations may necessitate a temporary deviation from the standard businesslike appearance.

This list is These lists are not all-inclusive, but serve s as a general guide. If your supervisor deems necessary, you may be mandated to make adjustments to your clothing, personal hygiene or behavior. It is the supervisor's responsibility to determine if there is any deviation from the policy by their staff. Any employee who appears for work inappropriately dressed, may be required to return home to correct the situation and the time absent from work will be treated as unpaid leave. Failure to do so shall result in disciplinary action.

NEW BUSINESS

ITEM # 15

APPROVAL OF THE 2024 FALL FESTIVAL PARADE ROUTE.



BUSHNELL FALL FESTIVAL 2024 PARADE AND DETOUR MAP

INFORMATION

ITEM # 1

COUNCILWOMAN MARGE THIES – CITY OF BUSHNELL RECREATION ADVISORY COMMITTEE UPDATE.

CORRESPONDENCE

CITY CLERK REPORT & REQUEST

CHRISTINA DIXON

ITEM # 1

CITY ELECTION & QUALIFYING INFORMATION- CITY COUNCIL QUALIFICATION PERIOD FOR SEATS 2, 4 AND THE CITY CLERK WILL BE 12:00 NOON ON JUNE 10, 2024 AND ENDS AT 12:00 NOON ON JUNE 14, 2024.

PUBLIC NOTICE

CITY OF BUSHNELL

PLEASE TAKE NOTICE - The City of Bushnell's qualification period for Council Members and the City Clerk **opens at 12 Noon, June 10th, 2024 and ends at 12 Noon, June 14th, 2024**.

Seats available for the term beginning January 2024 will be as follows:

Council Member	Seat # 2	Four Year Term (Seat currently held by Councilwoman Thies)
Council Member	Seat # 4	Four Year Term (Seat currently held by Councilman Swain)
City Clerk		Four Year Term (Seat currently held by Christina Dixon)

The Municipal Election for the above-mentioned seats will be November 5, 2024 on General Election Day.

Any interested party may inquire at Bushnell City Hall, 117 E. Joe P. Strickland, Jr. Avenue, Bushnell, 793-2591 or the Sumter County Supervisor of Elections Office, 7375 Powell Road Suite #125, Wildwood, 569-1540. Please contact the Sumter County Supervisor of Elections Office to schedule your appointment for qualifying as a candidate.

MAY 28, 2024 - "PRE"QUALIFYING PAPERWORK SUBMISSION

Qualifying paperwork may be accepted and held 2 weeks prior to qualifying period (Pursuant to Florida Statute 99.061(8). For Local County Candidates - Constitutional, Commissioners, School Board, Cities, Special Districts, State Senator, State Representative.

Christina Dixon

Bushnell City Clerk

To be published in the Sumter County Times on May 24TH and May 30th as a legal display.

CITY MANAGER PUBLIC WORKS DIRECTOR REPORT & REQUEST

MIKE EASTBURN

CITY ATTORNEY REPORT & REQUEST

FELIX ADAMS

STAFF REPORT AND REQUEST

CUSTOMER SERVICE AND INFORMATION SYSTEMS DIRECTOR

CHRISTINA SIMMONS

DIRECTOR OF ZONING & CODE COMPLIANCE

KRISTIN GREEN

ITEM # 1

NEXT BACE MEETING TO BE HELD ON TUESDAY, JUNE 11, 2024 AT 5:30 P.M.

ASSISTANT CITY MANAGER/GRANT ADMINISTRATOR

MORGAN WILSON

ELECTRIC UTILITY DIRECTOR

RONALD STRICKLAND

FINANCE DIRECTOR

SHELLEY RAGAN

HUMAN RESOURCES DIRECTOR

RICARDO LAFONT

SUMTER COUNTY SHERIFF'S DEPT.

LT. MICHAEL CASSIDY

CITY COUNCIL COMMENTS & INFORMATION

DEPARTMENT REPORTS

CITY OF BUSHNELL MONTHLY REPORT ADMINISTRATION AND CUSTOMER RELATED SERVICES FOR PERIOD APRIL TO MAY FOR JUNE COUNCIL REPORT

WATER			
MONTHLY	RES.	4,059,000 GALS.	1022 # OF CUSTOMERS
COMM.	COMM.	11,093,000 GALS.	358 # OF CUSTOMERS
MONTHLY	RES.	765,927 KWH	1218 # OF CUSTOMERS
ELECTRIC	COMM.	3,301,664 KWH	407 # OF CUSTOMERS
DEMAND		7,336 KW	46 # OF CUSTOMERS
		3742 Solar	11 CUSTOMER
MONTHLY	RES.	2,153,000 GALS	544 # OF CUSTOMERS
SEWER	COMM.	8,223,000 GAL	239 # OF CUSTOMERS
WHOLESALE		1,848,000 GALS.	1 CUST. (WEBSTER)
LEACHATE		GALS	CUST.
MONTHLY	RES.		1259 # OF CUSTOMERS
SANITATION	COMM.		224 # OF CUSTOMERS

Power Cost Adjustment: 0.025 In April- (May Bills) Total Number of Community Center Rentals to Public: 3 Rentals Total Number of Service Orders processed by Customer Service staff: 427

BOARD OF ADJUSTMENT & CODE ENFORCEMENT: Number of Applications and Actions addressed to BACE: REZONING:1 SPECIAL EXCEPTIONS: 0 VARIANCES: 0 LAND USE CHANGES: 1 CODE ENFORCEMENT: 0 ANNEXATIONS: 1 LARGE SCALE COMP. PLAN AMENDMENT: 0 ODOR/LANDFILL COMPLAINT: 0 LAND DEVELOPMENT REGULATIONS TEXT AMENDMENTS: 1 SUBDIVISION: 1 Number of Building Permits issued for month: 31

ADMINISTRATIVE PROJECTS IN PROGRESS

DOCUMENTATION AND FINANCIAL REPORTING:

• Fiscal Year 2022-23 Financial Closeout Completed

TRAINING AND PROJECTS:

MATED

- Staff coordination of the 2024-2028 Strategic Plan in progress
- Staff coordination of the 2023-2024 FRDAP Splash Pad Grant in progress
- Staff coordination of Trademark Metals Recycling Facility Project
- Staff coordination of Hanson WWTP Basin 4 Repair Construction in progress
- Staff coordination of Electric GIS Map Updates in progress
- Staff coordination of City-Wide Vulnerability Assessment
- Staff coordination of Evergreen Cemetery Overlay and Paving
- Staff coordination of Lowery Street Overlay
- Staff attended FMPA Board of Directors & Executive Committee meetings
- Staff attended FMEA Board of Directors meeting
- Staff attended FMEA Hurricane and Storm Preparedness Forum
- Staff attended Lake-Sumter MPO Technical Advisory Committee Meeting
- Staff attended Florida Government Finance Officers Association Annual Conference
- Staff attended Florida City and County Management Association Annual Conference
- Staff attended various meetings with developers regarding future City development projects

PLANNED PUBLIC EVENTS & PAST EVENTS UPDATE:

• Bluegrass, Brews & BBQ – May 18, 2024 from 11:00 a.m. to 4:00 p.m.

Electric Monthly Report

June 2024 Council Meeting

Electric

- Completed Meter reading.
- Completed 105 Locates
- Completed 93 Service Orders

Annual Projects

- Osmose rejects poles scheduled. Only one left and must be scheduled on a Saturday.
- Osmose contract accepted. Start Date 5/25/24.
- New GIS Budget Proposal, Small Municipal GIS Activated
- Monthly Vehicle Inspection Completed
- BBQ bash prep and completed.
- Received bids back from SPE Group, Fishel. Bids delivered. Still no word back. Pike working with Heart of Florida
- Prevention Maintenance and Inspection Checklist on all trucks.
- Safety devices and equipment meeting
- Press box footer restored.
- Multiple days spent locating for new Clerk of Court project in Sumterville
- Installed GIS numbers on all DOT light poles.
- Warning Stickers on UG transformers
- Sumter County Supervisor of Elections begins.



PUBLIC WORKS DEPARTMENT

Monthly Report May 2024

(April 21st, 2024 to May 20th, 2024)

Administrative:

- Estimated Sheriff's Department Inmate Man-Hours: <u>0</u> Hours
- Estimated Sumter Correctional Institute Inmate Man-hours: 0 Hours
- o Refuse Tonnage 317.84 Tons
- o Brush / Miscellaneous Yardage: 252 yards
- o Service Orders Completed: 137 Service Orders
- o Major Maintenance:
- Training: Wyatt training on commercial routes.

Sanitation Department:

- o Refuse collected from routine residential & commercial routes
- Serviced trucks and equipment and replaced tires as needed (on-going)
- o 6 New residential customers.

Streets:

- Mowed and maintained city properties, street right-of-ways & R/R property (on-going)
- Removed trees around City as needed (on-going)
- o Edged streets throughout Bushnell City limits (on-going)
- o Potholes filled: 26 Potholes on City Streets
- Replaced 1 Stop Sign(s) around City

Parks and Recreation:

- o Mowed and maintained all City parks (on-going)
- Prepared ball fields for league usage (on-going)
- Assist Baseball League with 35 hours of labor for Tournament.

Water & Wastewater Monthly Report From May 2024 for June 2024 Council Meeting

<u>Water</u>

- Read all water meters.
- Completed approximately 70 service orders between April 16th to May 15th.
- Water plant one is undergoing renovations in preparation to return to service.
- Required compliance sampling and testing was performed.
- Water flushing continues to be performed per consent order, and to maintain water freshness.
- Water pumping during April amounted to 13,276,000 gallons

<u>Wastewater</u>

- Hanson wastewater treatment plant average daily flow for April was 0.293MGD (million gallons per day) influent and 0.319MGD Effluent.
- CBOD and TSS testing of restaurants.
- Required routine compliance sampling and testing was performed.
- Woodard & Curran are actively working in design planning at the wastewater treatment plant on the next iteration
- SBR4 emergency repairs are underway

<u>Miscellaneous</u>

- We continue to perform preventative flushing around the city to address water complaints
- We continue to perform preventative maintenance with the collections and transmissions systems
- We are working closely with the County and School Board on future water and wastewater extensions that will eventually benefit the City

Incident Number	Primary Unit	Date Time Recieved	Complaint Type	Address	DispCode1	DispCode2	DispCode22	Offense Number
SCS024CAD044303	TEONDRE WILSON, 217	04/25/2024 02:37:44	EXTRA PATROL	401 N WALL ST	8901	C4		
SCSO24CAD044310		04/25/2024 04:12:51	SICK/INJURED	6233 LOWERY ST	6301	M8		
SCSO24CAD044363	JASON VOIGT, 201	04/25/2024 09:44:47	FCIC/NCIC HIT	507 W PARKHILL AVE	8801	C11		
SCSO24CAD044377		04/25/2024 10:14:52	SICK/INJURED	2159 W C 48	6301	M8		
SCSO24CAD044380	DERRICK CANNA, K174	04/25/2024 10:18:41	FCIC/NCIC HIT	412 S PINE ST	8801	C11		
SCSO24CAD044397	JACOB HOLLOWAY, T117	04/25/2024 10:49:57	INFORMATION	706 N MAIN ST	2201	E2	Z1	
SCS024CAD044407	JASON VOIGT, 201	04/25/2024 11:05:21	INFORMATION	220 S YORK ST	4402	R6		
SCSO24CAD044412	BRENT SARGENT, C116	04/25/2024 11:07:54	CIVIL	250 E MCCOLLUM AVE	2501	C2		
SCSO24CAD044413	BRENT SARGENT, C116	04/25/2024 11:09:27	STOLEN TAG	250 E MCCOLLUM AVE	2501	R6		
SCSO24CAD044428	EDWARD HINDERHOFER, 158	04/25/2024 11:32:36	MENTAL PATIENT	205 JUMPER DR N 22	2501	C1		
SCS024CAD044431	TAYLOR VIEU, 232	04/25/2024 11:33:37	INFORMATION	250 E MCCOLLUM AVE	2501	R6		
SCSO24CAD044444	JASON VOIGT, 201	04/25/2024 11:49:31	BOLO/AREA CHECK	W C 48	6101	C11		
SCS024CAD044443	SHAWN DECKARD, B126	04/25/2024 11:49:56	CIVIL PROCESS	6233 LOWERY ST	2201	C7		
SCSO24CAD044455		04/25/2024 12:05:49	SICK/INJURED	118 S MAIN ST	6301	M8		
SCS024CAD044509	JARROD MARSHALL, T172	04/25/2024 13:41:11	INFORMATION	218 W FLANNERY AVE \	4401	R1		SCS0240FF002406
SCSO24CAD044526	JACOB HOLLOWAY, T117	04/25/2024 14:03:16	INFORMATION	706 N MAIN ST	5101	R1	Z1	SCSO240FF002408
SCS024CAD044566		04/25/2024 15:34:23	911 MISDIAL	706 N MAIN ST	9201	C4		
SCSO24CAD044567	TYLER THOMPSON, Z193	04/25/2024 15:35:52	TRAFFIC STOP	E C 48	7301	T4		
SCSO24CAD044568	KAELIN NEIGER, 211	04/25/2024 15:44:53	THEFT	218 N FLORIDA ST 2	6806	R6		SCS0240FF002413
SCS024CAD044573		04/25/2024 15:53:28	911 MISDIAL	706 N MAIN ST	9201	C4		
SCS024CAD044596		04/25/2024 16:53:59	SICK/INJURED	5592 DAISY BLVD	6301	M8		
SCSO24CAD044598	SHAWN DECKARD, B126	04/25/2024 16:54:46	CIVIL PROCESS	6233 LOWERY ST	2201	C7		
SCSO24CAD044607	BRENT SARGENT, C116	04/25/2024 17:07:43	CIVIL-SERV PAPER	250 E MCCOLLUM AVE	2501	C1		
SCSO24CAD044622	CORBIN HRADECKY, 249	04/25/2024 17:51:56	INFORMATION	250 E MCCOLLUM AVE	4402	R6		
SCS024CAD044623	KAELIN NEIGER, 211	04/25/2024 17:55:03	INVESTIGATION FOLLOW	2055 W C 48	3801	R5	-	
SCS024CAD044650		04/25/2024 19:26:47	SICK/INJURED	200 S JUMPER DR 3C	6301	M8		
SCS024CAD044651	KAELIN NEIGER, 211	04/25/2024 19:27:54	INVESTIGATION FOLLOW	2055 W C 48	3801	R5		
SCS024CAD044655		04/25/2024 19:33:25	SICK/INJURED	200 S JUMPER DR 3C	6301	M8		
SCSO24CAD044664	CHRISTOPHER MCPETERS, S55	04/25/2024 19:52:57	FCIC/NCIC HIT	507 W PARKHILL AVE	8801	C11		
SCSO24CAD044698	CORBIN HRADECKY, 249	04/25/2024 22:54:03	BATTERY	219 E ANDERSON AVE	9901	Z1		
SCS024CAD044706		04/25/2024 23:30:14	911 MISDIAL	2223 OLD 313	9201	C4		
SCSO24CAD044713		04/26/2024 00:10:50	SICK/INJURED	6233 LOWERY ST	6301	M8		
SCS024CAD044718	DANIEL FLOYD, 229	04/26/2024 00:42:51	BATTERY	219 E ANDERSON AVE	1801	R2	A1	SCS0240FF002425
SCS024CAD044727	CHRISTOPHER MCPETERS, S55	04/26/2024 02:15:11	ALARM-COMRCL	420 N MAIN ST	1402	A1		
SCS024CAD044731	CHRISTOPHER MCPETERS, S55	04/26/2024 02:49:35	BUSINESS ASSIST	420 N MAIN ST	2501	C1		
SCS024CAD044776	JAMES TOBIN, X504	04/26/2024 08:05:46	SPECIAL DETAIL	5260 S US 301	2501	C1		
SCS024CAD044781	ROBERT VACHON, 246	04/26/2024 08:13:06	THEFT	250 E MCCOLLUM AVE	6803	R1		SCS0240FF002429
SCSO24CAD044795	ROBERT VACHON, 246	04/26/2024 08:58:53	THEFT	217 W BELT AVE	4401	R1		SCSO240FF002431
SCS024CAD044804	PETER GLIM, S44	04/26/2024 09:27:27	INFORMATION	406 JUMPER DR S	2501	C1		
SCS024CAD044811	ROBERT HANSEN, X133	04/26/2024 09:53:29	DISTURBANCE-UNK	215 E MCCOLLUM AVE	3101	R6		
SCSO24CAD044819	PAMELA WARREN, D122	04/26/2024 10:26:05	INFORMATION	250 E MCCOLLUM AVE	6207	R1		SCS0240FF002434
SCSO24CAD044851	JARROD MARSHALL, T172	04/26/2024 11:53:52	INFORMATION	218 W FLANNERY AVE	4401	R1		SCSO240FF002436
SCS024CAD044867	ARIEL TORRES, 191	04/26/2024 12:24:44	TRAFFIC STOP	2460 W C 48	7301	T3		
SCSO24CAD044873		04/26/2024 12:41:16	ACCIDENT	314 S I-75	2501	M6		
SCS024CAD044872		04/26/2024 12:42:15	ACCIDENT	315 S I-75	2501	M6		
	CAMERON REILLY, 223	04/26/2024 12:52:02	INFORMATION	250 E MCCOLLUM AVE	2501	C1		

SCSO24CAD044890	ARIEL TORRES, 191	04/26/2024 13:34:24	TRAFFIC STOP	2460 W C 48	7301	T3		
SCSO24CAD044895	ARIEL TORRES, 191	04/26/2024 13:56:15	DISTURBANCE-UNK	119 W NOBLE AVE	3101	R6		
SCSO24CAD044903	CAMERON REILLY, 223	04/26/2024 14:16:49	ACCIDENT	2163 W C 48	7102	T7		666034055003445
SCSO24CAD044955	ROBERT VACHON, 246	04/26/2024 16:04:05	THEFT	850 N MAIN ST	6808	R1		SCSO24OFF002445
SCSO24CAD044975	TYLER FROEHLICH, 194	04/26/2024 17:18:56	TRAFFIC STOP	W SEMINOLE AVE	7301	T3		
SCSO24CAD044990	MICHAEL DAVIS, 263	04/26/2024 18:08:34	SUSPICIOUS PERSON	1225 W C 48	6602	C4	Z1	
SCS024CAD044994	ANTHONY LEE, 144	04/26/2024 18:28:56	RECOVERED PROPERTY	1225 W C 48	5702	C4	Z1	
SCSO24CAD044995	DAVID KELLY, 212	04/26/2024 18:29:20	TRAFFIC STOP	2163 W C 48	7301	T4		
SCS024CAD045005	DAVID KELLY, 212	04/26/2024 19:01:32	TRAFFIC STOP	2163 W C 48	7301	T4		
SCSO24CAD045008	DAVID KELLY, 212	04/26/2024 19:11:26	TRAFFIC STOP	1963 W C 48	7301	T1		
SCSO24CAD045012	DAVID KELLY, 212	04/26/2024 19:32:08	TRAFFIC STOP	W C 48	7301	T2		
SCSO24CAD045013	MICHAEL DAVIS, 263	04/26/2024 19:33:18	ALARM-RES	1729 OHIO RD	1403	A1	Z1	
SCSO24CAD045019	SHAWN WHITE, 244	04/26/2024 19:48:53	TRANS/PANHANDLE	2055 W C 48	7501	C6		
SCSO24CAD045021	ANTHONY LEE, 144	04/26/2024 19:52:14	FCIC/NCIC HIT	219 E ANDERSON AVE	8801	R3	A4	
SCSO24CAD045026		04/26/2024 20:00:40	CITIZENS ASSIST	315 N I-75	2501	M6		
SCSO24CAD045029	HECTOR OTERO JR, S54	04/26/2024 20:10:50	PHONE COMPLT	W C 48	2501	C1		
SCSO24CAD045062		04/26/2024 22:07:37	SICK/INJURED	2224 W C 48 R 109	6301	M8		
SCSO24CAD045084	SHAWN WHITE, 244	04/26/2024 23:23:09	TRAFFIC STOP	W C 48	7301	T3		
SCSO24CAD045085		04/26/2024 23:24:07	911 HANGUP	2110 OLD 313	9201	M8		
SCSO24CAD045091	SHAWN WHITE, 244	04/27/2024 00:08:22	ALARM-BANK	802 N MAIN ST	1401	C4		
SCS024CAD045103	SHAWN WHITE, 244	04/27/2024 01:10:51	EXTRA PATROL	424 W SEMINOLE AVE	8901	C4		
SCSO24CAD045106	TYLER FROEHLICH, 194	04/27/2024 01:19:34	EXTRA PATROL	330 S US 301	8901	C4		
SCSO24CAD045108	SHAWN WHITE, 244	04/27/2024 01:35:43	EXTRA PATROL	6233 LOWERY ST 344	8901	C4		
SCSO24CAD045109	SHAWN WHITE, 244	04/27/2024 01:36:04	EXTRA PATROL	6233 LOWERY ST	8901	C4		
SCSO24CAD045115	SHAWN WHITE, 244	04/27/2024 02:10:59	TRAFFIC STOP	W C 48	7301	C5		
SCSO24CAD045128	DONOVAN REYNOLDS, 176	04/27/2024 04:34:37	DISTURBANCE-PHYSICAL	728 BOITNOTT LN	1804	R1		SCSO240FF002455
SCSO24CAD045144	ROBERT VACHON, 246	04/27/2024 07:10:29	CITIZENS ASSIST	2159 W C 48	2501	C2		Contraction of the second
SCS024CAD045205	ARIEL TORRES, 191	04/27/2024 11:32:51	ALARM-BANK	802 N MAIN ST	1401	A1		
SCS024CAD045208	ARIEL TORRES, 191	04/27/2024 11:40:09	PHONE COMPLT	220 S YORK ST	2501	C1		
SCS024CAD045219	ARIEL TORRES, 191	04/27/2024 12:08:39	TRAFFIC STOP	706 N MAIN ST	7301	T3		
SCS024CAD045224	ARIEL TORRES, 191	04/27/2024 12:35:00	ALARM-BANK	217 W BELT AVE	1401	A1		
SCS024CAD045262	, MILE 1011120, 191	04/27/2024 15:19:57	SICK/INJURED	506 W NOBLE AVE	6301	M8		
SCS024CAD045269		04/27/2024 16:00:01	911 HANGUP	3772 VETERANS DR	9901	C4		
SCS024CAD045279	ARIEL TORRES, 191	04/27/2024 16:40:47	SEX OFFENSE	250 E MCCOLLUM AVE	6207	R1		SCSO24OFF002464
SCS024CAD045293	ARIEL TORRES, 151	04/27/2024 17:13:41	RECKLESS DRIVER	314 S I-75	7203	M6		
SCS024CAD045255	DONOVAN REYNOLDS, 176	04/27/2024 18:46:49	INVESTIGATION FOLLOW	720 BOITNOTT LN	3801	R5		
SCS024CAD045318	DENNIS HENRY, K148	04/27/2024 18:53:13	HARASS PX	6233 LOWERY ST 167	2501	C1		
SCS024CAD045338	DEMNISTIENT, RI40	04/27/2024 19:57:15	SICK/INJURED	205 JUMPER DR N	6301	M8		
SCS024CAD045338		04/27/2024 19:37:13	911 MISDIAL	205 JUMPER DR N	9201	L1		
	ANTHONY LEE 144	04/27/2024 20:04:32	BATTERY	219 E ANDERSON AVE	1803	R2	A1	SCSO24OFF002472
SCSO24CAD045347 SCSO24CAD045375	ANTHONY LEE, 144 PATRICK FLYNN, K163	04/27/2024 20:19:34	TRAFFIC STOP	W C 48	7301	T1		COULTON COL TE
			TRAFFIC STOP	W C 48	7301	T4		
SCSO24CAD045385	SHAWN WHITE, 244	04/27/2024 22:36:43		407 E BELT AVE	6603	C4		
SCSO24CAD045394	SHAWN WHITE, 244	04/27/2024 23:04:07	SUSPICIOUS VEH		2501	C4		
SCSO24CAD045399	HECTOR OTERO JR, S54	04/27/2024 23:17:03	BURGLARY	401 N WALL ST 40	and the second se	C9		
SCS024CAD045400	SHAWN WHITE, 244	04/27/2024 23:28:48	FCIC/NCIC HIT	214 N JASPER ST	8801 8901	C9 C4		
SCSO24CAD045402	TYLER FROEHLICH, 194	04/27/2024 23:32:55	EXTRA PATROL	330 S US 301		M8		
SCSO24CAD045408	the second s	04/27/2024 23:48:10	SICK/INJURED	5551 SW 18TH TER	6301	IVIð		

SCSO24CAD045424	SHAWN WHITE, 244	04/28/2024 01:42:38	EXTRA PATROL	424 W SEMINOLE AVE	8901	C4		
SCS024CAD045488	ARIEL TORRES, 191	04/28/2024 09:38:47	INVESTIGATION FOLLOW	501 W HUNT AVE	3801	C11		
SCSO24CAD045494		04/28/2024 10:21:23	911 HANGUP	2224 W C 48	9201	C4		
SCSO24CAD045500	ARIEL TORRES, 191	04/28/2024 10:55:26	INFORMATION	N HOPKINS ST	7105	T8		and the second
SCSO24CAD045554	ARIEL TORRES, 191	04/28/2024 14:10:15	THEFT	601 BOITNOTT LN	2501	C1		
SCSO24CAD045562	ARIEL TORRES, 191	04/28/2024 14:34:08	SUSPICIOUS INCIDENT	2055 W C 48	6601	R6		
SCSO24CAD045575	ROBERT VACHON, 246	04/28/2024 15:05:14	FCIC/NCIC HIT	219 E ANDERSON AVE	8801	R2	A2	SCSO240FF002480
SCS024CAD045581		04/28/2024 15:33:30	INFORMATION	219 E ANDERSON AVE	9901	Z1		
SCSO24CAD045587	ARIEL TORRES, 191	04/28/2024 16:07:03	INVESTIGATION FOLLOW	501 W HUNT AVE	3801	C11		
SCS024CAD045615	Company and the	04/28/2024 17:42:04	911 HANGUP	2163 W C 48	9201	C4		
SCSO24CAD045620	SHAWN WHITE, 244	04/28/2024 17:51:25	FCIC/NCIC HIT	219 E ANDERSON AVE	8801	C12	A4	
SCSO24CAD045629	SHAWN WHITE, 244	04/28/2024 18:22:34	FCIC/NCIC HIT	219 E ANDERSON AVE	8801	R5		
SCSO24CAD045664		04/28/2024 21:23:22	SICK/INJURED	200 S JUMPER DR 3C	6301	M8		
SCSO24CAD045670	- charge	04/28/2024 21:27:18	EXTRA PATROL	330 S US 301	8901	C4		
SCSO24CAD045691	SHAWN WHITE, 244	04/28/2024 22:29:50	SUICIDE THREATS	421 N WEST ST	5101	R1		SCSO240FF002488
SCSO24CAD045690		04/28/2024 22:32:12	EXTRA PATROL	6233 LOWERY ST 344	8901	C5		
SCSO24CAD045692	and the second s	04/28/2024 22:32:38	EXTRA PATROL	6233 LOWERY ST	8901	C5		
SCSO24CAD045705	SHAWN WHITE, 244	04/28/2024 23:40:28	TRESPASSING	2460 W C 48	5404	R2	A2	SCSO240FF002490
SCSO24CAD045720	SHAWN WHITE, 244	04/29/2024 01:11:10	SICK/INJURED	6233 LOWERY ST 408	6301	M8		
SCS024CAD045729		04/29/2024 02:02:47	SICK/INJURED	205 JUMPER DR N APT 2	6301	M8		
SCS024CAD045735		04/29/2024 03:08:41	ALARM FIRE	219 E ANDERSON AVE	3702	M8		
SCS024CAD045749	the second s	04/29/2024 07:18:46	SICK/INJURED	506 W NOBLE AVE	6301	M8		
SCS024CAD045757	WILLIAM SMITH, L31	04/29/2024 07:36:55	ALARM-BANK	802 N MAIN ST	1401	C4		
SCS024CAD045765	JENNIFER ADKINS, 182	04/29/2024 08:21:39	SUSPICIOUS INCIDENT	115 N ROSEWOOD ST	6601	R6		
SCSO24CAD045766	JEREMY WILLIAMS, D110	04/29/2024 08:30:22	INFORMATION	219 E ANDERSON AVE	8801	R3		SCSO240FF002492
SCS024CAD045769		04/29/2024 08:44:40	OBSTRUCTION ON HWY	706 N MAIN ST	2501	C1		
SCS024CAD045784	ROBERT HANSEN, X133	04/29/2024 09:24:37	TRAFFIC STOP	S MAIN ST	7301	T1		
SCS024CAD045791		04/29/2024 09:52:41	911 MISDIAL	706 N MAIN ST	9201	C1		
SCS024CAD045794	JENNIFER ADKINS, 182	04/29/2024 09:58:59	BURGLARY OW	201 W NOBLE AVE	2105	R1		SCSO240FF002493
SCS024CAD045800	SERVICE AND MILES, 102	04/29/2024 10:09:02	SICK/INJURED	302 S CHURCH ST	6301	M8		000021011002100
SCS024CAD045835		04/29/2024 11:32:09	SICK/INJURED	302 W SEMINOLE AVE	6301	M8		
SCS024CAD045851	CHRISTIAN CALLAWAY, 204	04/29/2024 12:12:46	ALARM-BANK	228 E MCCOLLUM AVE	1102	A1		
SCS024CAD045853	CHRISTIAN CALLAWAT, 204	04/29/2024 12:12:40	SICK/INJURED	1104 N MAIN ST	6301	M8		
SCS024CAD045865	SHAWN DECKARD, B126	04/29/2024 13:11:23	CIVIL PROCESS	2615 W C 48	2201	C7		
SCS024CAD045873	SHAWN DECKARD, B126	04/29/2024 13:34:37	CIVIL PROCESS	6233 LOWERY ST	2201	C7		
SCS024CAD045878	JASON VOIGT, 201	04/29/2024 13:34:37	OBSTRUCTION ON HWY	W C 48	2501	C1		
SCS024CAD045879	SHAWN DECKARD, B126	04/29/2024 13:44:10	CIVIL PROCESS	322 N MAIN ST	2201	C7		
the second se				507 W PARKHILL AVE	8801	C9		
SCSO24CAD045889	CHRISTIAN CALLAWAY, 204	04/29/2024 14:19:38	FCIC/NCIC HIT		2501	CJ C1		
SCSO24CAD045893	CHRISTIAN CALLAWAY, 204	04/29/2024 14:29:38	CIVIL	250 E MCCOLLUM AVE	and the second s			
SCS024CAD045907	SHAWN DECKARD, B126	04/29/2024 15:10:15	CIVIL PROCESS	2615 W C 48	2201	C7 R1		505034055003400
SCSO24CAD045910	CHRISTIAN CALLAWAY, 204	04/29/2024 15:16:24	STOLEN TAG	2615 W C 48	4401	1371		SCSO240FF002499
SCSO24CAD045913	SHAWN DECKARD, B126	04/29/2024 15:21:32	CIVIL PROCESS	6233 LOWERY ST	2201	C7		
SCSO24CAD045940		04/29/2024 15:48:22	SICK/INJURED	304 W PARKHILL AVE	6301	M8		
SCSO24CAD045962	CHRISTIAN CALLAWAY, 204	04/29/2024 16:30:14	TRANS/PANHANDLE	2221 W C 48	4401	R6		
SCSO24CAD046004	CHRISTOPHER MCPETERS, S55	04/29/2024 18:12:41	CIVIL-SERV PAPER	250 E MCCOLLUM AVE	9901	C5		
SCSO24CAD046011	CHRISTIAN CALLAWAY, 204	04/29/2024 18:25:36	FIRE-STRUCTURE	401 N WALL ST	3702	R6		
SCSO24CAD046039	CHRISTIAN CALLAWAY, 204	04/29/2024 19:44:07	EXTRA PATROL	424 W SEMINOLE AVE	8901	C4		

SCSO24CAD046053	DANIEL FLOYD, 229	04/29/2024 20:35:54	TRAFFIC STOP	2055 W C 48	7301	T3		
SCSO24CAD046055		04/29/2024 20:42:58	911 HANGUP	2223 OLD 313	9201	C11		
SCSO24CAD046062	CHRISTIAN CALLAWAY, 204	04/29/2024 20:59:39	SUSPICIOUS PERSON	401 N WALL ST	6601	C9		
SCSO24CAD046063	CODY MUNSTER, 165	04/29/2024 21:06:02	BURGLARY IP	2133 KANSAS RD	6601	R6		
SCSO24CAD046070	CHRISTIAN CALLAWAY, 204	04/29/2024 21:24:24	INVESTIGATION FOLLOW	401 N WALL ST	2501	C1		
SCSO24CAD046079	DANIEL FLOYD, 229	04/29/2024 22:22:23	TRAFFIC STOP	W BELT AVE	7301	T3		
SCSO24CAD046080	ROBERTH MATA, K143	04/29/2024 22:27:29	TRAFFIC STOP	800 N MAIN ST	7301	T3		
SCSO24CAD046088	DANIEL FLOYD, 229	04/29/2024 22:56:13	EXTRA PATROL	6233 LOWERY ST	8901	C4		
SCSO24CAD046100	DANIEL FLOYD, 229	04/30/2024 00:15:00	THREATS	2615 W C 48	6901	R6		
SCSO24CAD046109		04/30/2024 02:55:17	SICK/INJURED	473 CR 314	6301	M8		
SCSO24CAD046113	CORBIN HRADECKY, 249	04/30/2024 03:58:27	CITIZENS ASSIST	1104 N MAIN ST	2501	C11		
SCSO24CAD046132	NICHOLAS TORCHIA, 556	04/30/2024 06:45:48	INFORMATION	215 E MCCOLLUM AVE	9901	R6		
SCSO24CAD046136	JASON VOIGT, 201	04/30/2024 07:15:51	TRAFFIC ENFORCEMENT	218 W FLANNERY AVE	7001	C1		
SCSO24CAD046141	JASON VOIGT, 201	04/30/2024 07:35:21	TRAFFIC STOP	N YORK ST	7301	T4		
SCSO24CAD046142	JASON VOIGT, 201	04/30/2024 07:43:04	TRAFFIC STOP	N YORK ST	7301	T2		
SCSO24CAD046149	JUSTIN WILSON, C141	04/30/2024 08:01:26	INFORMATION	250 E MCCOLLUM AVE	2501	C1		
SCSO24CAD046165		04/30/2024 08:43:56	ANIMAL COMPLAINT	W C 48	2501	M6		
SCSO24CAD046197		04/30/2024 10:04:55	911 MISDIAL	410 N WEST ST	6301	C4		
SCSO24CAD046204	and the second se	04/30/2024 10:28:01	INFORMATION	930 N MAIN ST	2501	M6		
SCSO24CAD046208	JASON VOIGT, 201	04/30/2024 10:40:16	DISTURBANCE-UNK	250 E MCCOLLUM AVE	3101	R6		
SCSO24CAD046262	CHRISTIAN CALLAWAY, 204	04/30/2024 12:51:38	HARASS PX	250 E MCCOLLUM AVE	6701	R1		SCSO240FF002508
SCSO24CAD046261	ROBERT HANSEN, X133	04/30/2024 12:51:40	TRAFFIC STOP	706 N MAIN ST	7301	T4		
SCSO24CAD046268	ROBERT HANSEN, X133	04/30/2024 13:00:23	SUSPICIOUS PERSON	220 E MCCOLLUM AVE	6602	C4		
SCSO24CAD046269		04/30/2024 13:02:38	INFORMATION	215 E MCCOLLUM AVE	9901	C4		
SCSO24CAD046286		04/30/2024 14:01:33	INFORMATION	102 N MAIN ST	2501	C5		
SCSO24CAD046307	JENNIFER ADKINS, 182	04/30/2024 14:51:24	PHONE COMPLT	7207 CR 763	2501	C1		
SCSO24CAD046343	JASON VOIGT, 201	04/30/2024 16:26:46	CIVIL	250 E MCCOLLUM AVE	2501	C1		
SCSO24CAD046345	CHRISTIAN CALLAWAY, 204	04/30/2024 16:29:16	CRIMINAL MISCHIEF	2163 W C 48	2702	R1		SCSO240FF002515
SCSO24CAD046358	CORBIN HRADECKY, 249	04/30/2024 17:17:02	SICK/INJURED	1104 N MAIN ST	6301	R1		SCSO240FF002516
SCSO24CAD046370		04/30/2024 18:29:47	SICK/INJURED	1104 N MAIN ST	6301	M8		
SCSO24CAD046384	CHRISTIAN CALLAWAY, 204	04/30/2024 19:01:06	SUSPICIOUS INCIDENT	175	6602	R6		
SCSO24CAD046387		04/30/2024 19:09:08	SICK/INJURED	205 JUMPER DR N	6301	M8		
SCSO24CAD046393	CHRISTIAN CALLAWAY, 204	04/30/2024 19:38:42	ACCIDENT	2163 W C 48	7102	C9		
SCSO24CAD046402	CHRISTIAN CALLAWAY, 204	04/30/2024 20:07:57	FCIC/NCIC HIT	219 E ANDERSON AVE	8801	R1		SCSO24OFF002520
SCSO24CAD046411	CORBIN HRADECKY, 249	04/30/2024 20:24:51	INVESTIGATION FOLLOW	250 E MCCOLLUM AVE	3801	R5		
SCSO24CAD046438	CHRISTIAN CALLAWAY, 204	04/30/2024 21:48:50	TRAFFIC STOP	2192 W C 48	7301	T3		
SCSO24CAD046461	KAELIN NEIGER, 211	04/30/2024 23:12:08	ELECTR LINES DOWN	408 S PINE ST	2501	R6		
SCSO24CAD046472	DANIEL FLOYD, 229	05/01/2024 00:47:19	BATTERY	219 E ANDERSON AVE	1803	R2	A1	SCSO24OFF002521
SCSO24CAD046481	DANIEL FLOYD, 229	05/01/2024 02:46:34	FCIC/NCIC HIT	219 E ANDERSON AVE	8501	R2	A1	SCSO240FF002522
SCSO24CAD046483		05/01/2024 03:15:20	SICK/INJURED	1104 N MAIN ST	6301	M8		
	ARIEL TORRES, 191	05/01/2024 06:57:31	ASSIST OTHER AGENCY	W C 48	6101	M8		
SCSO24CAD046498	ADRIAN SUKHDEO, 215	05/01/2024 07:03:06	ABANDON VEHICLE	W BELT AVE	2501	R6		
SCS024CAD046503	and the second se		TRAFFIC STOP	W FLANNERY AVE	7301	T3		
	JARROD MARSHALL, T172	05/01/2024 07:31:39						
SCS024CAD046510	JARROD MARSHALL, T172 MASON DESFONDS, 252	05/01/2024 07:31:39 05/01/2024 08:01:01			7301	T3	Z1	
SCSO24CAD046510 SCSO24CAD046517	MASON DESFONDS, 252	05/01/2024 08:01:01	TRAFFIC STOP	W SEMINOLE AVE		T3 C4	Z1	
SCSO24CAD046510 SCSO24CAD046517 SCSO24CAD046534					7301 9201 9201		Z1	

SCS024CAD046562	ROBERT HANSEN, X133	05/01/2024 10:17:58	TRAFFIC STOP	N LAWRENCE ST	7301	T1		
SCS024CAD046567	JARROD MARSHALL, T172	05/01/2024 10:23:14	INFORMATION	218 W FLANNERY AVE	4401	R1		SCS0240FF002524
SCS024CAD046569	5,11100 1111011120 1272	05/01/2024 10:25:17	SICK/INJURED	6233 LOWERY ST 110	6301	M8		505021011002521
SCS024CAD046615	CAMERON REILLY, 223	05/01/2024 12:04:42	INFORMATION	250 E MCCOLLUM AVE	2501	C2		
SCSO24CAD046620	CAMERON REILLY, 223	05/01/2024 12:22:40	BURGLARY OW	129 W NOBLE AVE	2107	R1		SCSO240FF002527
SCS024CAD046623	MICHAEL DAVIS, 263	05/01/2024 12:33:24	TRAFFIC ENFORCEMENT	N MAIN ST	7001	C4	Z1	
SCSO24CAD046626	MICHAEL DAVIS, 263	05/01/2024 12:35:28	ANIMAL COMPLAINT	2163 W C 48	1601	C4	Z1	
SCS024CAD046637	ANTHONY LEE, 144	05/01/2024 13:02:15	CITIZENS ASSIST	2163 W C 48	2501	C1	Z1	
SCSO24CAD046663	CAMERON REILLY, 223	05/01/2024 14:04:43	THEFT	250 E MCCOLLUM AVE	4401	R1		SCSO240FF002531
SCSO24CAD046684		05/01/2024 15:13:50	911 HANGUP	E C 48	9201	C4		
SCSO24CAD046697	TAYLOR PREVATT, C166	05/01/2024 15:54:00	TRAFFIC STOP	1122 N MAIN ST	7301	T4		
SCS024CAD046702	MASON DESFONDS, 252	05/01/2024 16:14:55	UNK REFUSED REF	250 E MCCOLLUM AVE	2501	C5		
SCSO24CAD046732	CAMERON REILLY, 223	05/01/2024 17:45:25	INVESTIGATION FOLLOW	129 W NOBLE AVE	3801	R5		
SCSO24CAD046770		05/01/2024 19:14:47	911 HANGUP	2195 W C 48	9201	C5		
SCSO24CAD046771		05/01/2024 19:18:20	911 HANGUP	2195 W C 48	9201	L1		
SCS024CAD046776	CAMERON REILLY, 223	05/01/2024 19:31:21	RECKLESS DRIVER	507 ETHEREDGE ST	2501	R6		
SCSO24CAD046786	FRANCO GESTRO, 248	05/01/2024 20:22:26	TRAFFIC STOP	N WEST ST	7301	T4		
SCS024CAD046837		05/01/2024 23:24:28	911 HANGUP	2110 OLD 313	9201	C11		
SCS024CAD046852	DONOVAN REYNOLDS, 176	05/02/2024 00:50:52	SUSPICIOUS INCIDENT	2055 W C 48	6204	R1		SCSO24OFF002540
SCS024CAD046869	PATRICK FLYNN, K163	05/02/2024 03:07:48	EXTRA PATROL	424 W SEMINOLE AVE	9901	K1		
SCSO24CAD046876		05/02/2024 03:39:05	SICK/INJURED	6189 SW 18TH WAY	6301	M8		
SCS024CAD046883		05/02/2024 04:08:36	EXTRA PATROL	6233 LOWERY ST 344	9901	К1		
SCSO24CAD046937	ROBERT HANSEN, X133	05/02/2024 08:42:52	ACCIDENT/OBSTRUCTION	W C 48	7102	T8		
SCSO24CAD046952	CAMERON REILLY, 223	05/02/2024 09:42:50	SUSPICIOUS PERSON	114 W BELT AVE	6602	R6		
SCSO24CAD046953	CAMERON REILLY, 223	05/02/2024 09:49:58	CITIZENS ASSIST	114 W BELT AVE	2501	C1		
SCS024CAD046962	CAMERON REILLY, 223	05/02/2024 10:11:08	ANIMAL COMPLAINT	2161 W C 48	1601	R6		
SCSO24CAD046996	NICHOLAS TORCHIA, S56	05/02/2024 11:49:32	ASSIST OTHER AGENCY	2680 W C 476	4402	C1	-	
SCS024CAD047001	JARROD MARSHALL, T172	05/02/2024 12:02:03	DCF/ABUSE REG	218 W FLANNERY AVE	3801	R6		
SCS024CAD047037		05/02/2024 13:54:10	SICK/INJURED	5786 CAPE COD CIR	6301	M8		
SCS024CAD047073	ROBERT HANSEN, X133	05/02/2024 15:27:24	INVESTIGATION FOLLOW	2615 W C 48	3801	C4		
SCS024CAD047080	MASON DESFONDS, 252	05/02/2024 15:43:55	ATTEMPT TO CONTACT	306 W PARKER AVE	9901	L1		
SCS024CAD047109	JUSTIN ST CLAIR, 210	05/02/2024 17:06:50	THEFT -IDENTITY	250 E MCCOLLUM AVE	6803	R1		SCS0240FF002556
SCS024CAD047114		05/02/2024 17:16:32	911 HANGUP	2110 OLD 313	9201	L1		
SCS024CAD047148		05/02/2024 18:26:36	REPOSSESSION	5962 CR 551	7704	\$75		
SCS024CAD047177	CAMERON REILLY, 223	05/02/2024 19:39:46	ACCIDENT W/ INJURIES	6233 LOWERY ST	6301	M8		
SCS024CAD047192	JUSTIN ST CLAIR, 210	05/02/2024 20:22:16	TRAFFIC STOP	2258 W C 48	7301	T4		
SCSO24CAD047198	ANTHONY LEE, 144	05/02/2024 20:40:06	FCIC/NCIC HIT	219 E ANDERSON AVE	3801	R5	A1	
SCS024CAD047244	ANTHONY LEE, 144	05/02/2024 23:29:39	DISTURBANCE-PHYSICAL	6233 LOWERY ST	3102	K1		
SCS024CAD047251	HECTOR OTERO JR, S54	05/02/2024 23:59:38	INFORMATION	6233 LOWERY ST	2501	C1		
SCSO24CAD047268	JUSTIN ST CLAIR, 210	05/03/2024 03:22:04	SUSPICIOUS INCIDENT	401 N WALL ST LOT 2	6601	C4		
SCSO24CAD047269	HECTOR OTERO JR, S54	05/03/2024 03:33:10	SUSPICIOUS VEH	110 E NOBLE AVE	6601	C1		
SCS024CAD047300	RONNIE MURCHINSON, 225	05/03/2024 07:22:21	TRAFFIC ENFORCEMENT	218 W FLANNERY AVE	2501	C1		
SCSO24CAD047310	ROBERT HANSEN, X133	05/03/2024 08:02:10	TRAFFIC ENFORCEMENT	706 N MAIN ST	7001	C1		
SCSO24CAD047324	ROBERT HANSEN, X133	05/03/2024 08:37:28	TRAFFIC STOP	JUMPER DR S	7301	T1		
SCSO24CAD047330	ROBERT HANSEN, X133	05/03/2024 08:59:15	TRAFFIC STOP	JUMPER DR S	7301	T1		
SCS024CAD047340		05/03/2024 09:19:01	RECKLESS DRIVER	316 N I-75	2501	M6		
SCSO24CAD047358	SHAWN DECKARD, B126	05/03/2024 10:01:38	CIVIL PROCESS	322 N MAIN ST	2201	C7		

SCSO24CAD047387RONNIE MSCSO24CAD047390BRADLEY MSCSO24CAD047490SCSO24CAD047460SCSO24CAD047466SCSO24CAD047468SCSO24CAD047469RONNIE MSCSO24CAD047469RONNIE MSCSO24CAD047474SCSO24CAD047474SCSO24CAD047499KELSEY BRISCSO24CAD047535DANIEL FLCSCSO24CAD047593SCSO24CAD047593SCSO24CAD047608TEONDRE MSCSO24CAD047635KELSEY BRISCSO24CAD047635TEONDRE MSCSO24CAD047635KELSEY BRISCSO24CAD047635KELSEY BRISCSO24CAD047635KELSEY BRISCSO24CAD047635CHRISTIANSCSO24CAD047636TEONDRE MSCSO24CAD047635CHRISTIAN	05/03/2024 19:41 WILSON, 217 05/03/2024 20:29 WILSON, 217 05/03/2024 20:48 DGEMAN, 171 05/03/2024 21:53 WILSON, 217 05/03/2024 21:54 CALLAWAY, 204 05/03/2024 22:36	ACCIDENT19DCF/ABUSE REG22911 HANGUP:58INFORMATION:21SICK/INJURED:43DCF/ABUSE REG:00ACCIDENT/OBSTRUCTION:23CIVIL-EXPARTE:37INFORMATION:13SICK/INJURED:44TRAFFIC STOP:37EXTRA PATROL:49TRAFFIC STOP:16TRAFFIC STOP	250 E MCCOLLUM AVE 250 E MCCOLLUM AVE 250 E MCCOLLUM AVE 1969 W C 48 W C 476 129 W NOBLE AVE E C 48	2201 7102 3801 9201 8702 6301 1102 7102 2501 2501 2501 6301 7301 8901 7301	E1 T7 R5 C5 R2 M8 R5 T8 C1 C1 C1 C1 C4 M8 T4 C4	21	SCSO24OFF002576
SCSO24CAD047390BRADLEY NSCSO24CAD047400SCSO24CAD047460SCSO24CAD047457JEREMY WSCSO24CAD047468JENNIFER ASCSO24CAD047469RONNIE MSCSO24CAD047474SCSO24CAD047474SCSO24CAD047499KELSEY BRISCSO24CAD047535DANIEL FLCSCSO24CAD047593SCSO24CAD047593SCSO24CAD047608TEONDRE NSCSO24CAD047635KELSEY BRISCSO24CAD047635KELSEY BRISCSO24CAD047635KELSEY BRISCSO24CAD047635KELSEY BRISCSO24CAD047635KELSEY BRISCSO24CAD047636TEONDRE NSCSO24CAD047636TEONDRE NSCSO24CAD047636TEONDRE NSCSO24CAD047635KELSEY BRISCSO24CAD047635CHRISTIAN	MELANSON, 207 05/03/2024 11:04 05/03/2024 11:24 05/03/2024 11:24 ILLIAMS, D110 05/03/2024 13:47 05/03/2024 13:47 05/03/2024 14:11 ADKINS, 182 05/03/2024 14:12 URCHINSON, 225 05/03/2024 14:22 DGEMAN, 171 05/03/2024 15:21 DYD, 229 05/03/2024 16:41 05/03/2024 19:41 05/03/2024 20:29 WILSON, 217 05/03/2024 20:29 WILSON, 217 05/03/2024 20:48 DGEMAN, 171 05/03/2024 21:53 MILSON, 217 05/03/2024 21:53 VILSON, 217 05/03/2024 21:54 CALLAWAY, 204 05/03/2024 22:36	19DCF/ABUSE REG22911 HANGUP:58INFORMATION:21SICK/INJURED:43DCF/ABUSE REG:00ACCIDENT/OBSTRUCTION:23CIVIL-EXPARTE:37INFORMATION:59INFORMATION:13SICK/INJURED:46TRAFFIC STOP:37EXTRA PATROL:49TRAFFIC STOP:16TRAFFIC STOP	706 N MAIN ST416 N LAWRENCE ST219 E ANDERSON AVE5551 SW 18TH TER317 W PALM AVEW C 48250 E MCCOLLUM AVE250 E MCCOLLUM AVE250 E MCCOLLUM AVE1969 W C 48W C 476129 W NOBLE AVEE C 48	3801 9201 8702 6301 1102 7102 2501 2501 2501 6301 7301 8901	R5 C5 R2 M8 R5 T8 C1 C1 C1 C1 C4 M8 T4 C4		SCSO24OFF002576
SCSO24CAD047400SCSO24CAD047457JEREMY WSCSO24CAD047457JEREMY WSCSO24CAD047468JENNIFER ASCSO24CAD047469RONNIE MSCSO24CAD047474SCSO24CAD047474SCSO24CAD047499KELSEY BRISCSO24CAD047535DANIEL FLGSCSO24CAD047593SCSO24CAD047593SCSO24CAD047599TEONDRE MSCSO24CAD047608TEONDRE MSCSO24CAD047635KELSEY BRISCSO24CAD047635KELSEY BRISCSO24CAD047635KELSEY BRISCSO24CAD047635KELSEY BRISCSO24CAD047636TEONDRE MSCSO24CAD047636TEONDRE MSCSO24CAD047636TEONDRE MSCSO24CAD047636TEONDRE M	05/03/2024 11:24 ILLIAMS, D110 05/03/2024 13:47 05/03/2024 13:47 05/03/2024 14:11 ADKINS, 182 05/03/2024 14:13 05/03/2024 14:13 05/03/2024 14:22 DGEMAN, 171 05/03/2024 15:21 07D, 229 05/03/2024 16:41 05/03/2024 19:41 WILSON, 217 05/03/2024 20:29 WILSON, 217 05/03/2024 20:48 DGEMAN, 171 05/03/2024 21:53 WILSON, 217 05/03/2024 21:54 CALLAWAY, 204 05/03/2024 22:36	22911 HANGUP58INFORMATION21SICK/INJURED23DCF/ABUSE REG00ACCIDENT/OBSTRUCTION23CIVIL-EXPARTE37INFORMATION13SICK/INJURED46TRAFFIC STOP37EXTRA PATROL49TRAFFIC STOP16TRAFFIC STOP	416 N LAWRENCE ST219 E ANDERSON AVE5551 SW 18TH TER317 W PALM AVEW C 48250 E MCCOLLUM AVE250 E MCCOLLUM AVE250 E MCCOLLUM AVE1969 W C 48W C 476129 W NOBLE AVEE C 48	9201 8702 6301 1102 7102 2501 2501 2501 6301 7301 8901	C5 R2 M8 R5 T8 C1 C1 C1 C4 M8 T4 C4		SCSO24OFF002576
SCSO24CAD047457JEREMY WSCSO24CAD047466SCSO24CAD047468SCSO24CAD047469RONNIE MSCSO24CAD047469KELSEY BRISCSO24CAD047474SCSO24CAD047474SCSO24CAD047535DANIEL FLOSCSO24CAD047593SCSO24CAD047593SCSO24CAD047599TEONDRE MSCSO24CAD047608TEONDRE MSCSO24CAD047635KELSEY BRISCSO24CAD047635KELSEY BRISCSO24CAD047635KELSEY BRISCSO24CAD047635KELSEY BRISCSO24CAD047636TEONDRE MSCSO24CAD047636TEONDRE MSCSO24CAD047636TEONDRE MSCSO24CAD047633CHRISTIAN	LLIAMS, D110 05/03/2024 13:47 05/03/2024 14:11 ADKINS, 182 05/03/2024 14:12 URCHINSON, 225 05/03/2024 14:13 05/03/2024 14:22 DGEMAN, 171 05/03/2024 15:21 0YD, 229 05/03/2024 16:41 05/03/2024 19:41 NILSON, 217 05/03/2024 20:29 WILSON, 217 05/03/2024 20:48 DGEMAN, 171 05/03/2024 21:53 WILSON, 217 05/03/2024 21:54 CALLAWAY, 204 05/03/2024 22:36	100100101<	219 E ANDERSON AVE5551 SW 18TH TER317 W PALM AVEW C 48250 E MCCOLLUM AVE250 E MCCOLLUM AVE250 E MCCOLLUM AVE1969 W C 48W C 476129 W NOBLE AVEE C 48	8702 6301 1102 7102 2501 2501 2501 6301 7301 8901	R2 M8 R5 T8 C1 C1 C1 C4 M8 T4 C4		SCSO24OFF002576
SCSO24CAD047466SCSO24CAD047468JENNIFER ASCSO24CAD047469RONNIE MSCSO24CAD047474SCSO24CAD047474SCSO24CAD047535DANIEL FLOSCSO24CAD047593SCSO24CAD047593SCSO24CAD047599TEONDRE MSCSO24CAD047608TEONDRE MSCSO24CAD047635KELSEY BRISCSO24CAD047635KELSEY BRISCSO24CAD047635KELSEY BRISCSO24CAD047635KELSEY BRISCSO24CAD047636TEONDRE MSCSO24CAD047636TEONDRE MSCSO24CAD047636TEONDRE MSCSO24CAD047633CHRISTIAN	05/03/2024 14:11 ADKINS, 182 URCHINSON, 225 05/03/2024 14:12 URCHINSON, 225 05/03/2024 14:22 DGEMAN, 171 05/03/2024 15:21 05/03/2024 16:41 05/03/2024 19:41 WILSON, 217 05/03/2024 20:29 WILSON, 217 05/03/2024 20:48 DGEMAN, 171 05/03/2024 21:53 WILSON, 217 05/03/2024 21:54 CALLAWAY, 204 05/03/2024 22:36	21 SICK/INJURED 243 DCF/ABUSE REG 200 ACCIDENT/OBSTRUCTION 223 CIVIL-EXPARTE 237 INFORMATION 259 INFORMATION 213 SICK/INJURED 246 TRAFFIC STOP 237 EXTRA PATROL 249 TRAFFIC STOP 216 TRAFFIC STOP	5551 SW 18TH TER 317 W PALM AVE W C 48 250 E MCCOLLUM AVE 250 E MCCOLLUM AVE 250 E MCCOLLUM AVE 1969 W C 48 W C 476 129 W NOBLE AVE E C 48	6301 1102 7102 2501 2501 2501 6301 7301 8901	M8 R5 T8 C1 C1 C4 M8 T4 C4		SCSO24OFF002576
SCSO24CAD047468JENNIFER ASCSO24CAD047469RONNIE MSCSO24CAD047474SCSO24CAD047474SCSO24CAD047535DANIEL FLOSCSO24CAD047593SCSO24CAD047593SCSO24CAD047599TEONDRE MSCSO24CAD047608TEONDRE MSCSO24CAD047635KELSEY BRISCSO24CAD047635KELSEY BRISCSO24CAD047635KELSEY BRISCSO24CAD047635KELSEY BRISCSO24CAD047636TEONDRE MSCSO24CAD047636TEONDRE MSCSO24CAD047636TEONDRE MSCSO24CAD047653CHRISTIAN	NDKINS, 182 05/03/2024 14:12 URCHINSON, 225 05/03/2024 14:13 05/03/2024 14:13 05/03/2024 14:13 DGEMAN, 171 05/03/2024 14:12 DYD, 229 05/03/2024 15:21 0YD, 229 05/03/2024 16:41 05/03/2024 19:41 05/03/2024 19:41 VILSON, 217 05/03/2024 20:29 WILSON, 217 05/03/2024 20:48 DGEMAN, 171 05/03/2024 21:53 VILSON, 217 05/03/2024 21:53 VILSON, 217 05/03/2024 21:54 CALLAWAY, 204 05/03/2024 22:36	43 DCF/ABUSE REG 00 ACCIDENT/OBSTRUCTION 23 CIVIL-EXPARTE 37 INFORMATION 59 INFORMATION 13 SICK/INJURED 46 TRAFFIC STOP 37 EXTRA PATROL 49 TRAFFIC STOP 16 TRAFFIC STOP	317 W PALM AVEW C 48250 E MCCOLLUM AVE250 E MCCOLLUM AVE250 E MCCOLLUM AVE1969 W C 48W C 476129 W NOBLE AVEE C 48	1102 7102 2501 2501 2501 6301 7301 8901	R5 T8 C1 C1 C4 M8 T4 C4		
SCSO24CAD047469RONNIE MSCSO24CAD047474SCSO24CAD047474SCSO24CAD047535DANIEL FLOSCSO24CAD047593SCSO24CAD047593SCSO24CAD047599TEONDRE MSCSO24CAD047608TEONDRE MSCSO24CAD047635KELSEY BRISCSO24CAD047635KELSEY BRISCSO24CAD047636TEONDRE MSCSO24CAD047636TEONDRE MSCSO24CAD047636TEONDRE MSCSO24CAD047633CHRISTIAN	URCHINSON, 225 05/03/2024 14:13 05/03/2024 14:22 DGEMAN, 171 05/03/2024 15:21 0YD, 229 05/03/2024 15:21 05/03/2024 16:41 05/03/2024 19:41 WILSON, 217 05/03/2024 20:29 WILSON, 217 05/03/2024 20:48 DGEMAN, 171 05/03/2024 21:53 WILSON, 217 05/03/2024 21:54 CALLAWAY, 204 05/03/2024 22:36	ACCIDENT/OBSTRUCTION CIVIL-EXPARTE INFORMATION INFORMATION SICK/INJURED ACCIDENT/OBSTRUCTION SICK/INJURED ACCIDENT/OBSTRUCTION SICK/INJURED ACCIDENTATION SICK/INJURED ACCIDENT SICK/INJURED ACCIDENT SICK/INJURED ACCIDENT ACCIDENT ACCIDENT ACCIDENT ACCIDENT SICK/INJURED ACCIDENT ACCIDENT	W C 48 250 E MCCOLLUM AVE 250 E MCCOLLUM AVE 250 E MCCOLLUM AVE 1969 W C 48 W C 476 129 W NOBLE AVE E C 48	7102 2501 2501 2501 6301 7301 8901	T8 C1 C1 C4 M8 T4 C4		
SCSO24CAD047474SCSO24CAD047499KELSEY BRISCSO24CAD047535DANIEL FLOSCSO24CAD047593SCSO24CAD047599SCSO24CAD047599TEONDRESCSO24CAD047608TEONDRESCSO24CAD047635KELSEY BRISCSO24CAD047636TEONDRESCSO24CAD047636TEONDRESCSO24CAD047633CHRISTIAN	05/03/2024 14:22 DGEMAN, 171 05/03/2024 15:21 DYD, 229 05/03/2024 15:41 05/03/2024 16:41 WILSON, 217 05/03/2024 20:29 WILSON, 217 05/03/2024 20:48 DGEMAN, 171 05/03/2024 21:53 WILSON, 217 05/03/2024 21:54 CALLAWAY, 204 05/03/2024 22:36	23 CIVIL-EXPARTE 37 INFORMATION 59 INFORMATION 13 SICK/INJURED 46 TRAFFIC STOP 37 EXTRA PATROL 49 TRAFFIC STOP 16 TRAFFIC STOP	250 E MCCOLLUM AVE 250 E MCCOLLUM AVE 250 E MCCOLLUM AVE 1969 W C 48 W C 476 129 W NOBLE AVE E C 48	2501 2501 2501 6301 7301 8901	C1 C1 C4 M8 T4 C4		
SCSO24CAD047499KELSEY BRSCSO24CAD047535DANIEL FLGSCSO24CAD047593SCSO24CAD047599SCSO24CAD047599TEONDRESCSO24CAD047608TEONDRESCSO24CAD047635KELSEY BRSCSO24CAD047636TEONDRESCSO24CAD047636TEONDRESCSO24CAD047633CHRISTIAN	DGEMAN, 171 05/03/2024 15:21 DYD, 229 05/03/2024 16:41 05/03/2024 19:41 WILSON, 217 05/03/2024 20:29 WILSON, 217 05/03/2024 20:48 DGEMAN, 171 05/03/2024 21:53 WILSON, 217 05/03/2024 21:54 CALLAWAY, 204 05/03/2024 22:36	37 INFORMATION 59 INFORMATION 13 SICK/INJURED :46 TRAFFIC STOP :37 EXTRA PATROL :49 TRAFFIC STOP :16 TRAFFIC STOP	250 E MCCOLLUM AVE 250 E MCCOLLUM AVE 1969 W C 48 W C 476 129 W NOBLE AVE E C 48	2501 2501 6301 7301 8901	C1 C4 M8 T4 C4		
SCSO24CAD047535DANIEL FLGSCSO24CAD047593SCSO24CAD047599SCSO24CAD047599TEONDRESCSO24CAD047608TEONDRESCSO24CAD047635KELSEY BRISCSO24CAD047636TEONDRESCSO24CAD047636TEONDRESCSO24CAD047653CHRISTIAN	OYD, 229 05/03/2024 16:41 05/03/2024 19:41 WILSON, 217 05/03/2024 20:29 WILSON, 217 05/03/2024 20:48 DGEMAN, 171 05/03/2024 21:53 WILSON, 217 05/03/2024 21:53 VILSON, 217 05/03/2024 21:54 CALLAWAY, 204 05/03/2024 22:36	100 100 13 SICK/INJURED 146 TRAFFIC STOP 137 EXTRA PATROL 149 TRAFFIC STOP 146 TRAFFIC STOP	250 E MCCOLLUM AVE 1969 W C 48 W C 476 129 W NOBLE AVE E C 48	2501 6301 7301 8901	C4 M8 T4 C4		
SCSO24CAD047593 SCSO24CAD047599 TEONDRE SCSO24CAD047608 TEONDRE SCSO24CAD047635 KELSEY BRI SCSO24CAD047636 TEONDRE SCSO24CAD047633 CHRISTIAN	05/03/2024 19:41 WILSON, 217 05/03/2024 20:29 WILSON, 217 05/03/2024 20:48 DGEMAN, 171 05/03/2024 21:53 WILSON, 217 05/03/2024 21:54 CALLAWAY, 204 05/03/2024 22:36	13 SICK/INJURED :46 TRAFFIC STOP :37 EXTRA PATROL :49 TRAFFIC STOP :16 TRAFFIC STOP	1969 W C 48 W C 476 129 W NOBLE AVE E C 48	6301 7301 8901	M8 T4 C4		
SCSO24CAD047599 TEONDRE V SCSO24CAD047608 TEONDRE V SCSO24CAD047635 KELSEY BRI SCSO24CAD047636 TEONDRE V SCSO24CAD047633 CHRISTIAN	WILSON, 217 05/03/2024 20:29 WILSON, 217 05/03/2024 20:48 DGEMAN, 171 05/03/2024 21:53 WILSON, 217 05/03/2024 21:54 CALLAWAY, 204 05/03/2024 22:36	46 TRAFFIC STOP 37 EXTRA PATROL 49 TRAFFIC STOP 16 TRAFFIC STOP	W C 476 129 W NOBLE AVE E C 48	7301 8901	T4 C4		
SCSO24CAD047608TEONDRESCSO24CAD047635KELSEY BRSCSO24CAD047636TEONDRESCSO24CAD047653CHRISTIAN	WILSON, 217 05/03/2024 20:48 DGEMAN, 171 05/03/2024 21:53 WILSON, 217 05/03/2024 21:54 CALLAWAY, 204 05/03/2024 22:36	37 EXTRA PATROL :49 TRAFFIC STOP :16 TRAFFIC STOP	129 W NOBLE AVE E C 48	8901	C4		
SCSO24CAD047635 KELSEY BR SCSO24CAD047636 TEONDRE SCSO24CAD047653 CHRISTIAN	DGEMAN, 171 05/03/2024 21:53 WILSON, 217 05/03/2024 21:54 CALLAWAY, 204 05/03/2024 22:36	49 TRAFFIC STOP 16 TRAFFIC STOP	E C 48				
SCSO24CAD047636 TEONDRE V SCSO24CAD047653 CHRISTIAN	WILSON, 217 05/03/2024 21:54 CALLAWAY, 204 05/03/2024 22:36	16 TRAFFIC STOP		7301			
SCSO24CAD047653 CHRISTIAN	CALLAWAY, 204 05/03/2024 22:36			1501	T4		
Contention of the second			1122 N MAIN ST	7301	Т3		
	05/03/2024 23:24	22 SUSPICIOUS VEH	1480 W C 48	2501	C1		
SCSO24CAD047659 DANIEL FLO	05/05/2024 25.24	48 TRAFFIC STOP	2215 W C 48	7301	Т3		
SCSO24CAD047666 TEONDRE	WILSON, 217 05/04/2024 00:00	54 SUSPICIOUS VEH	114 W BELT AVE	6603	C4		
SCSO24CAD047706	05/04/2024 05:45	55 SICK/INJURED	1104 N MAIN ST	6301	M8		
SCSO24CAD047719 RONDEZ M	OORE, X129 05/04/2024 07:26	33 TRAFFIC STOP	314 N I-75	7301	T1		
SCSO24CAD047727 BRADLEY N	1ELANSON, 207 05/04/2024 07:55	37 TRAFFIC STOP	S MAIN ST	7301	T1		
SCSO24CAD047763 RONNIE M	URCHINSON, 225 05/04/2024 09:52	55 FCIC/NCIC HIT	219 E ANDERSON AVE	8802	C12	A4	
SCSO24CAD047764 RONNIE M	URCHINSON, 225 05/04/2024 09:53	14 FCIC/NCIC HIT	219 E ANDERSON AVE	8802	C12	A2	
SCSO24CAD047795 RONNIE M	URCHINSON, 225 05/04/2024 11:26		250 E MCCOLLUM AVE	2501	C1		
SCSO24CAD047804 WILLIAM S	MITH, L31 05/04/2024 12:10	05 TRAFFIC STOP	314 S I-75	7301	T4		
SCSO24CAD047844 RONNIE M	JRCHINSON, 225 05/04/2024 13:42	26 SUSPICIOUS VEH	2163 W C 48	3102	C1		
SCSO24CAD047876 RONNIE M	JRCHINSON, 225 05/04/2024 16:07	38 OBSTRUCTION ON HWY	1969 W C 48	4301	C1		
SCSO24CAD047908 TEONDRE	VILSON, 217 05/04/2024 17:39	00 ATC -WELFARE CHECK	200 S JUMPER DR D1	2501	R6		
SCSO24CAD047906	05/04/2024 17:40	28 RECKLESS DRIVER	314 S I-75	2501	M6		
SCSO24CAD047914 TEONDRE	VILSON, 217 05/04/2024 18:12	47 BATTERY	219 E ANDERSON AVE	1802	R2	A1	SCSO24OFF002597
SCSO24CAD047925	05/04/2024 18:51	56 RECKLESS DRIVER	314 S I-75	9901	M6		
	VILSON, 217 05/04/2024 22:19		129 W NOBLE AVE	8901	C4		
	VILSON, 217 05/04/2024 22:31		S YORK ST	2501	C1	-	
	ADECKY, 249 05/04/2024 22:46		W C 48	7301	Т3	Z1	
	ADECKY, 249 05/04/2024 22:57		1963 W C 48	7301	Т3		
	CALLAWAY, 204 05/05/2024 01:48		2684 W C 48	7301	C4		
	VILSON, 217 05/05/2024 01:59		424 W SEMINOLE AVE	8901	C4		
SCSO24CAD048047 DANIEL FLC			S MAIN ST	5403	R2	A1	SCSO240FF002602
	JRCHINSON, 225 05/05/2024 05:38		125 W BELT AVE	2501	C1		
	JRCHINSON, 225 05/05/2024 06:13		2615 W C 48	2107	R1		SCSO240FF002603
	1ELANSON, 207 05/05/2024 06:33		2615 W C 48	7301	T3		
	OORE, X129 05/05/2024 08:17		314 N I-75	7301	T1		
SCS024CAD048114	05/05/2024 10:40		2110 OLD 313	9201	C5		
SCS024CAD048148	05/05/2024 12:47		308 N ADAMS ST	6301	M8		
	JRCHINSON, 225 05/05/2024 14:01		1713 NEBRASKA LOOP	3102	C4		
starting water and the second s	ANNA, K174 05/05/2024 14:12		2163 W C 48	2501	R6		

						-		
SCSO24CAD048183	BRADLEY MELANSON, 207	05/05/2024 15:19:08	TRAFFIC STOP	W C 48	7301	T4		
SCSO24CAD048252	a second s	05/05/2024 19:46:05	911 HANGUP	2110 OLD 313	9201	C11		
SCSO24CAD048259	TEONDRE WILSON, 217	05/05/2024 20:32:03	TRAFFIC STOP	W C 48	7301	T4		
SCSO24CAD048264	TEONDRE WILSON, 217	05/05/2024 20:39:09	EXTRA PATROL	129 W NOBLE AVE	8901	C4		-
SCSO24CAD048276	TEONDRE WILSON, 217	05/05/2024 21:52:59	TRAFFIC STOP	N MAIN ST	7301	R2	A2	SCSO24OFF002619
SCSO24CAD048298		05/05/2024 23:41:27	SICK/INJURED	205 JUMPER DR N 37	6301	M8		
SCSO24CAD048318	TEONDRE WILSON, 217	05/06/2024 02:11:57	EXTRA PATROL	424 W SEMINOLE AVE	8901	C4		
SCSO24CAD048330	TEONDRE WILSON, 217	05/06/2024 04:38:39	SICK/INJURED	2615 W C 48	6301	C8		
SCSO24CAD048334		05/06/2024 05:41:51	OBSTRUCTION ON HWY	1 75	2501	M6		
SCSO24CAD048377	ADRIAN SUKHDEO, 215	05/06/2024 08:42:58	TRAFFIC STOP	1673 W C 48	7301	T4		
SCSO24CAD048408	EDWARD HINDERHOFER, 158	05/06/2024 10:20:15	BURGLARY	215 E MCCOLLUM AVE	5703	R6		
SCSO24CAD048458	EDWARD HINDERHOFER, 158	05/06/2024 12:13:03	CIVIL	350 E MCCOLLUM AVE	2501	R6		
SCSO24CAD048472		05/06/2024 12:54:15	SICK/INJURED	215 E MCCOLLUM AVE	6301	M8		
SCSO24CAD048480	WILLIAM LAMB, K102	05/06/2024 13:14:24	INFORMATION	709 N WEST ST	4401	E2	Z1	
SCSO24CAD048493	JOEL MULLINS, L32	05/06/2024 13:36:19	STOLEN TAG	250 E MCCOLLUM AVE	4402	C5		
SCSO24CAD048516	EDWARD HINDERHOFER, 158	05/06/2024 14:31:12	ABANDON VEHICLE	107 BUSHNELL PLZ	2501	C1		
SCSO24CAD048535		05/06/2024 15:10:51	SICK/INJURED	400 W WALKER AVE	6301	M8		
SCSO24CAD048545	EDWARD HINDERHOFER, 158	05/06/2024 15:29:31	OBSTRUCTION ON HWY	5894 S US 301	2501	C1		
SCSO24CAD048673		05/06/2024 20:14:08	SICK/INJURED	1104 N MAIN ST	6301	M8		
SCSO24CAD048707	FRANCO GESTRO, 248	05/06/2024 22:41:16	EXTRA PATROL	129 W NOBLE AVE	5602	C4		
SCSO24CAD048708		05/06/2024 22:43:52	911 HANGUP	5897 SW 18TH TER	9201	C11		
SCSO24CAD048725		05/06/2024 23:51:25	EXTRA PATROL	424 W SEMINOLE AVE	8901	C1		
SCSO24CAD048753		05/07/2024 05:31:30	SICK/INJURED	2163 W C 48	6301	M8		
SCSO24CAD048766	ADRIAN SUKHDEO, 215	05/07/2024 07:44:35	INVESTIGATION FOLLOW	219 E ANDERSON AVE	3801	R5		
SCSO24CAD048779	ROBERT HANSEN, X133	05/07/2024 08:15:43	TRAFFIC ENFORCEMENT	706 N MAIN ST	7001	C1		
SCSO24CAD048785	ROBERT HANSEN, X133	05/07/2024 08:30:56	TRAFFIC STOP	JUMPER DR S	7301	T1	100 C	
SCSO24CAD048817	ADRIAN SUKHDEO, 215	05/07/2024 09:48:56	INVESTIGATION FOLLOW	219 E ANDERSON AVE	3801	R5		
SCSO24CAD048840	ARIEL TORRES, 191	05/07/2024 10:46:01	TRAFFIC STOP	E NOBLE AVE	7301	T3		
SCSO24CAD048847	SHAWN DECKARD, B126	05/07/2024 11:09:44	CIVIL PROCESS	6233 LOWERY ST	2201	C7		
SCSO24CAD048852	SHAWN DECKARD, B126	05/07/2024 11:17:16	CIVIL PROCESS	6233 LOWERY ST	2201	C7		
SCS024CAD048858	KENNETH KOENEN, X501	05/07/2024 11:42:07	ESCORT-FUNERAL	114 W NOBLE AVE	3401	C1		
SCSO24CAD048863	JEREMY WILLIAMS, D110	05/07/2024 11:47:23	FCIC/NCIC HIT	250 E MCCOLLUM AVE	8801	R5		
SCSO24CAD048868	ADRIAN SUKHDEO, 215	05/07/2024 11:59:26	CITIZENS ASSIST	420 E BELT AVE	2501	C4		
SCSO24CAD048886	EDWARD HINDERHOFER, 158	05/07/2024 12:51:14	THEFT	319 W SEMINOLE AVE	6806	R6		
SCSO24CAD048901	EDWARD HINDERHOFER, 158	05/07/2024 13:17:10	INFORMATION	930 N MAIN ST	2501	C1		
SCS024CAD048918		05/07/2024 14:05:03	SICK/INJURED	410 N WEST ST	6301	M8		
SCS024CAD049029	JUSTIN ST CLAIR, 210	05/07/2024 18:37:17	BATTERY	200 JUMPER DR S H1	1801	R1		SCSO24OFF002654
SCS024CAD049051	CAMERON REILLY, 223	05/07/2024 19:54:57	ASSIST OTHER AGENCY	122 E NOBLE AVE	6101	R6		363024011002034
SCS024CAD049067	CAMERON RELEET, 223	05/07/2024 20:44:13	911 HANGUP	2110 OLD 313	9201	C5		
SCS024CAD049075		05/07/2024 21:20:46	911 HANGUP	2110 OLD 313	9201	C11		
SCS024CAD049075	HECTOR OTERO JR, S54	05/07/2024 22:08:00	TRAFFIC STOP	W C 476	7301	T4		
SCS024CAD049090	HECTOROTERO JR, 354	05/07/2024 22:08:00	911 HANGUP	535 DR MARTIN LUTHER KING JR AVE	9201	C5		
SCS024CAD049090 SCS024CAD049095	DONOVAN REYNOLDS, 176	05/07/2024 22:24:38		1000 MEADOWS CIR 20	5201			SCSO240FF002660
	DONOVAN RETINOLDS, 176		SICK/INJURED			R1		303024011002000
SCSO24CAD049098	ILISTIN ST CLAIR 210	05/07/2024 23:23:56	911 HANGUP	920 N MAIN ST	2501	L1 R2	A.1	505034055003001
SCSO24CAD049107	JUSTIN ST CLAIR, 210	05/08/2024 00:06:05	BATTERY	219 E ANDERSON AVE	1801 8901	C4	A1	SCSO240FF002661
SCSO24CAD049115 SCSO24CAD049145	DONOVAN REYNOLDS, 176 DONOVAN REYNOLDS, 176	05/08/2024 00:58:54 05/08/2024 02:55:40	EXTRA PATROL INVESTIGATION FOLLOW	129 W NOBLE AVE 5551 SW 18TH TER	8901	R5		
3C3U24CAD049145	DONOVAN RETNULDS, 176	03/06/2024 02:55:40	INVESTIGATION FOLLOW	2221 2W TOLU IEK	0001	CЛ		

SCSO24CAD049162	KAYLA CRAMER, 208	05/08/2024 06:05:22	ALARM-COMRCL	407 W BELT AVE	1402	A1	States and Descent of the	
SCS024CAD049182	JARROD MARSHALL, T172	05/08/2024 07:25:58	TRAFFIC STOP	W CENTRAL AVE	7301	T3		
SCS024CAD049174	JARROD MARSHALL, T172	05/08/2024 07:35:17	TRAFFIC STOP	W CENTRAL AVE	7301	T1		
SCS024CAD049179	JARROD WARSHALL, 1172	05/08/2024 07:36:08	911 HANGUP	410 E BELT AVE	9201	C4		
SCS024CAD049181	KAYLA CRAMER, 208	05/08/2024 07:45:29	INVESTIGATION FOLLOW	113 N BEVILLE ST 4	5204	R5		
SCS024CAD049189	KATLA CHAIVIER, 208	05/08/2024 07:43:23	RECKLESS DRIVER	316 S I-75	2501	M6		
SCS024CAD049199	ROBERT HANSEN, X133	05/08/2024 08:23:32	TRAFFIC ENFORCEMENT	706 N MAIN ST	7001	C1		
SCS024CAD049197	ATHENA ROSS, S41	05/08/2024 08:24:43	CIVIL-SERV PAPER	250 E MCCOLLUM AVE	2201	C7		
					7301	T3		
SCS024CAD049214	KAYLA CRAMER, 208	05/08/2024 09:02:15	TRAFFIC STOP	SOUTHLAND AVE	7301	T3		
SCSO24CAD049217	KAYLA CRAMER, 208	05/08/2024 09:16:10	TRAFFIC STOP	SOUTHLAND AVE		A-2		
SCSO24CAD049238	KAYLA CRAMER, 208	05/08/2024 10:08:38	CIVIL	250 E MCCOLLUM AVE	2501	R6		
SCSO24CAD049251	JARROD MARSHALL, T172	05/08/2024 10:40:28	INFORMATION	218 W FLANNERY AVE	4402	R6		
SCSO24CAD049252	KAYLA CRAMER, 208	05/08/2024 10:41:13	ALARM-COMRCL	2452 CR 526E	1402	A2		
SCSO24CAD049260	SHAWN DECKARD, B126	05/08/2024 10:58:17	CIVIL PROCESS	1790 NEBRASKA LOOP	2201	C7		
SCSO24CAD049272	JAMES TOBIN, X504	05/08/2024 11:32:17	ESCORT-FUNERAL	114 W NOBLE AVE	3401	C1		
SCSO24CAD049275	EDWARD HINDERHOFER, 158	05/08/2024 11:43:40	THEFT -IDENTITY	1104 N MAIN ST	2501	R6		
SCSO24CAD049319	EDWARD HINDERHOFER, 158	05/08/2024 13:16:42	ATTEMPT TO CONTACT	728 BOITNOTT LN	2501	C1		
SCSO24CAD049324	EDWARD HINDERHOFER, 158	05/08/2024 13:26:21	SICK/INJURED	1122 N MAIN ST	1804	R2	A2	SCSO240FF002669
SCS024CAD049359	JACOB HOLLOWAY, T117	05/08/2024 14:33:58	SICK/INJURED	706 N MAIN ST	6301	M6	Z1	
SCSO24CAD049360	DERRICK CANNA, K174	05/08/2024 14:36:02	SUSPICIOUS PERSON	175	6602	C4		
SCSO24CAD049401	EDWARD HINDERHOFER, 158	05/08/2024 15:51:09	CITIZENS ASSIST	215 E MCCOLLUM AVE	2501	C11		
SCSO24CAD049417	JACOB HOLLOWAY, T117	05/08/2024 16:23:22	TRAFFIC STOP	W BELT AVE	7301	Т3		
SCSO24CAD049418	MATTHEW PERRY, S51	05/08/2024 16:24:25	TRAFFIC STOP	N MARKET ST	7301	Т3		
SCSO24CAD049431	CORBIN HRADECKY, 249	05/08/2024 17:06:32	CIVIL-EXPARTE	250 E MCCOLLUM AVE	2201	C11		
SCSO24CAD049433	EDWARD HINDERHOFER, 158	05/08/2024 17:07:29	CITIZENS ASSIST	250 E MCCOLLUM AVE	9901	M6		
SCSO24CAD049452		05/08/2024 17:51:29	911 HANGUP	1889 IOWA DR	9201	C5		
SCSO24CAD049455	EDWARD HINDERHOFER, 158	05/08/2024 18:10:04	ALARM-COMRCL	3512 S US 301	1402	A1		
SCSO24CAD049465	AUSTIN MCCONNELL, V155	05/08/2024 18:36:37	TRAFFIC STOP	S LINCOLN ST	7301	T3		
SCS024CAD049493	DANIEL FLOYD, 229	05/08/2024 19:32:26	TRAFFIC STOP	2195 W C 48	5404	R2	A2	SCSO240FF002675
SCSO24CAD049497	EDWARD HINDERHOFER, 158	05/08/2024 19:39:11	PHONE COMPLT	250 E MCCOLLUM AVE	2501	C1		
SCS024CAD049502	EDWARD HINDERHOFER, 158	05/08/2024 19:59:31	911 HANGUP	208 E DADE AVE	9201	C4		
SCSO24CAD049522	CONNOR HARM, V170	05/08/2024 21:00:27	TRAFFIC STOP	W C 48	7301	T4		
SCS024CAD049548	CORBIN HRADECKY, 249	05/08/2024 22:17:50	TRAFFIC STOP	W NOBLE AVE	7301	T3		
SCSO24CAD049550	CORBIN HRADECKY, 249	05/08/2024 22:27:45	SUSPICIOUS PERSON	2267 W C 48	5101	R1		SCSO240FF002682
SCSO24CAD049572	TEONDRE WILSON, 217	05/09/2024 00:54:18	ASSIST OTHER AGENCY	315 N I-75	2501	C4		
SCSO24CAD049592		05/09/2024 05:20:25	SICK/INJURED	1104 N MAIN ST	9901	M8		
SCSO24CAD049634	ROBERT HANSEN, X133	05/09/2024 07:59:07	TRAFFIC ENFORCEMENT	706 N MAIN ST	7001	C1		
SCS024CAD049641	DERRICK CANNA, K174	05/09/2024 08:09:39	TRAFFIC STOP	W BELT AVE	7301	T3		
SCS024CAD049648	RONDEZ MOORE, X129	05/09/2024 08:35:17	TRAFFIC STOP	402 N FLORIDA ST	7301	T1		
SCS024CAD049653	NONDEL WOOKE, AILS	05/09/2024 08:33:17	RECKLESS DRIVER	S US 301	2501	C5		
SCS024CAD049655	ROBERT HANSEN, X133	05/09/2024 08:38:09	TRAFFIC STOP	JUMPER DR S	7301	T1		
SCS024CAD049685	RODERT HANDEN, A155	05/09/2024 09:43:29	911 HANGUP	2615 W C 48	9901	C4		
					9901	C4		
SCSO24CAD049720	KAVIA CRAMER 200	05/09/2024 10:45:34	911 MISDIAL	221 W NOBLE AVE		T3		
SCSO24CAD049724	KAYLA CRAMER, 208	05/09/2024 10:51:49	TRAFFIC STOP	N MAIN ST	7301	13 C1		
SCSO24CAD049758	KENNETH KOENEN, X501	05/09/2024 11:56:39	ESCORT-FUNERAL	114 W NOBLE AVE	3401	1944		
SCSO24CAD049765	ROBERT HANSEN, X133	05/09/2024 12:09:05	TRAFFIC STOP	N CHURCH ST	7301	T1		
SCSO24CAD049780	SHAWN DECKARD, B126	05/09/2024 12:47:14	CIVIL PROCESS	1790 NEBRASKA LOOP	2201	C7		

SCSO24CAD049797	JACOB HOLLOWAY, T117	05/09/2024 13:21:53	DCF/ABUSE REG	706 N MAIN ST	3801	R5	Z1	
SCSO24CAD049809	JARROD MARSHALL, T172	05/09/2024 13:47:51	DCF/ABUSE REG	218 W FLANNERY AVE	1102	R1	Z1	SCSO240FF002690
SCSO24CAD049831	EDWARD HINDERHOFER, 158	05/09/2024 14:27:59	CIVIL	1872 IOWA DR	2501	C1		
SCSO24CAD049837	EDWARD HINDERHOFER, 158	05/09/2024 14:41:53	THEFT	250 E MCCOLLUM AVE	6808	R1		SCSO240FF002691
SCSO24CAD049876	KAYLA CRAMER, 208	05/09/2024 16:12:16	SUSPICIOUS INCIDENT	250 E MCCOLLUM AVE	6601	R6		
SCSO24CAD049883	JASON VOIGT, 201	05/09/2024 16:23:17	THEFT	306 W COLLINS AVE	2501	R6		
SCSO24CAD049935		05/09/2024 18:21:30	CITIZENS ASSIST	2615 W C 48	2501	C4		
SCSO24CAD049975	EDWARD HINDERHOFER, 158	05/09/2024 20:40:06	SUSPICIOUS PERSON	5551 SW 18TH TER	2501	R6		
SCSO24CAD049990	EDWARD HINDERHOFER, 158	05/09/2024 21:16:58	911 HANGUP	2161 W C 48	9201	C4		
SCSO24CAD050007		05/09/2024 22:13:38	CITIZENS ASSIST	314 S I-75	2501	M6		
SCSO24CAD050017	CORBIN HRADECKY, 249	05/09/2024 22:44:15	SUSPICIOUS VEH	316 N MAIN ST	6603	R6	-	
SCS024CAD050024	CORBIN HRADECKY, 249	05/09/2024 23:35:53	TRAFFIC STOP	W BELT AVE	7301	Т3	Z1	
SCSO24CAD050030	DANIEL FLOYD, 229	05/10/2024 00:47:00	TRAFFIC STOP	2238 W C 48	7301	Т3		
SCSO24CAD050031	DANIEL FLOYD, 229	05/10/2024 01:08:13	TRAFFIC STOP	W C 48	7301	Т3		
SCSO24CAD050054	ROBERT VACHON, 246	05/10/2024 05:40:07	CIVIL	250 E MCCOLLUM AVE	6803	R1		SCSO240FF002704
SCSO24CAD050070	JARROD MARSHALL, T172	05/10/2024 07:27:10	TRAFFIC STOP	N YORK ST	7301	T4		
SCSO24CAD050074	ARIEL TORRES, 191	05/10/2024 07:46:01	SUSPICIOUS INCIDENT	409 W DADE AVE	6601	R6		
SCSO24CAD050073	ARIEL TORRES, 191	05/10/2024 07:46:36	TRAFFIC STOP	W C 48	7301	T3		
SCSO24CAD050075	RONDEZ MOORE, X129	05/10/2024 07:48:44	ANIMAL COMPLAINT	330 S US 301	1601	C9		
SCSO24CAD050096	ARIEL TORRES, 191	05/10/2024 09:12:43	TRAFFIC STOP	N MAIN ST	7301	T1		
SCSO24CAD050109	ARIEL TORRES, 191	05/10/2024 09:55:18	TRAFFIC STOP	W C 48	7301	T3		
SCSO24CAD050128	DYLAN GALBREATH, L21	05/10/2024 10:56:09	SICK/INJURED	215 E MCCOLLUM AVE	6301	M8		
SCSO24CAD050145	SELBY FRANKLIN, C103	05/10/2024 12:26:02	SPECIAL DETAIL	250 E MCCOLLUM AVE	6401	C1	Z1	
SCSO24CAD050147	SHAWN DECKARD, B126	05/10/2024 12:30:49	CIVIL PROCESS	1091 W C 48	2201	C7		
SCSO24CAD050152	SHAWN DECKARD, B126	05/10/2024 12:38:14	CIVIL PROCESS	301 W PALM AVE	2201	C7		
SCSO24CAD050153	ARIEL TORRES, 191	05/10/2024 12:43:36	TRAFFIC STOP	507 ETHEREDGE ST	7301	T3		
SCSO24CAD050166		05/10/2024 13:04:14	SICK/INJURED	400 W WALKER AVE	6301	M8		
SCSO24CAD050175	DENNIS HENRY, K148	05/10/2024 13:16:20	CIVIL	824 W NOBLE AVE	8501	R1		SCS0240FF002710
SCSO24CAD050190	ROBERT HANSEN, X133	05/10/2024 13:50:35	TRAFFIC STOP	W SEMINOLE AVE	7301	T2	A2	
SCSO24CAD050266	ARIEL TORRES, 191	05/10/2024 16:22:19	FCIC/NCIC HIT	401 N WALL ST	8801	R2	A2	
SCSO24CAD050272	SHAWN WHITE, 244	05/10/2024 16:41:59	CITIZENS ASSIST	250 E MCCOLLUM AVE	2501	C1		
SCSO24CAD050291	SHAWN WHITE, 244	05/10/2024 17:26:33	CIVIL-SERV PAPER	250 E MCCOLLUM AVE	2201	C7		
SCSO24CAD050310	DONOVAN REYNOLDS, 176	05/10/2024 18:14:04	ALARM-COMRCL	706 N MAIN ST	1402	A2	-	
SCSO24CAD050331	CARLOS SANTANA, 196	05/10/2024 18:57:01	TRAFFIC STOP	N MAIN ST	7301	R4	Z1	
SCSO24CAD050345	SHAWN WHITE, 244	05/10/2024 19:21:24	CITZ ASST-ESCRT	6233 LOWERY ST 115	2501	C2		
SCSO24CAD050391	SHAWN WHITE, 244	05/10/2024 21:30:40	TRAFFIC STOP	2586 W C 48	7301	. T2		
SCSO24CAD050413	SHAWN WHITE, 244	05/10/2024 22:39:23	TRAFFIC STOP	2215 W C 48	7301	Т3		
SCS024CAD050415	TYLER FROEHLICH, 194	05/10/2024 22:41:00	TRAFFIC STOP	1305 W C 48	5403	R2	A1	SCSO240FF002724
SCSO24CAD050443	SHAWN WHITE, 244	05/11/2024 01:18:03	EXTRA PATROL	424 W SEMINOLE AVE	8901	C4		Contraction of the later of the
SCS024CAD050455	SHAWN WHITE, 244	05/11/2024 02:53:40	SUSPICIOUS INCIDENT	114 N BEVILLE ST	2501	C1		
SCSO24CAD050481	ARIEL TORRES, 191	05/11/2024 06:55:30	BATTERY	219 E ANDERSON AVE	1803	R1	A1	SCSO240FF002729
SCS024CAD050489	ARIEL TORRES, 191	05/11/2024 07:45:07	FCIC/NCIC HIT	219 E ANDERSON AVE	4401	C5		SCSO240FF002728
SCS024CAD050507	ARIEL TORRES, 191	05/11/2024 09:55:46	INFORMATION	250 E MCCOLLUM AVE	2501	C1		
SCS024CAD050522	ARIEL TORRES, 191	05/11/2024 11:18:27	DCF/ABUSE REG	406 JUMPER DR S	1102	R5		
SCSO24CAD050538	DENNIS HENRY, K148	05/11/2024 12:06:59	TRAFFIC STOP	316 S I-75	7301	T1		
SCSO24CAD050570	MASON DESFONDS, 252	05/11/2024 13:50:36	TRAFFIC STOP	W C 48	7301	T3		

SCSO24CAD050589	ARIEL TORRES, 191	05/11/2024 14:48:35	TRAFFIC STOP	W C 48	7301	Т3		
SCSO24CAD050597	ARIEL TORRES, 191	05/11/2024 15:13:32	TRAFFIC STOP	6233 LOWERY ST	7301	T3		
SCSO24CAD050633	FRANCO GESTRO, 248	05/11/2024 17:02:49	TRAFFIC STOP	N FLORIDA ST	7301	T4		
SCSO24CAD050635		05/11/2024 17:03:17	RECKLESS DRIVER	316 N I-75	2501	M6		
SCSO24CAD050663	SHAWN WHITE, 244	05/11/2024 18:10:40	CITIZENS ASSIST	E C 48	2501	C1		
SCSO24CAD050690	DONOVAN REYNOLDS, 176	05/11/2024 20:09:14	TRAFFIC STOP	W SEMINOLE AVE	7301	T4		Contraction of the second
SCSO24CAD050717	SHAWN WHITE, 244	05/11/2024 21:50:44	DISTURBANCE-UNK	6116 SW 18TH WAY	5101	R1		SCSO24OFF002741
SCSO24CAD050840	ARIEL TORRES, 191	05/12/2024 10:16:16	CIVIL	2163 W C 48	2501	C2		
SCS024CAD050845		05/12/2024 10:43:06	OBSTRUCTION ON HWY	314 S I-75	2501	M6		
SCSO24CAD050850	ARIEL TORRES, 191	05/12/2024 10:53:18	INFORMATION	2163 W C 48	2501	C1		
SCSO24CAD050861	FRANCO GESTRO, 248	05/12/2024 12:00:17	RECOVERED PROPERTY	109 ETHEREDGE ST	5702	R6		
SCSO24CAD050865	ENMANUEL SURIEL, 218	05/12/2024 12:15:22	PHONE COMPLT	219 E ANDERSON AVE	2501	C1		
SCSO24CAD050903	ROBERT BAZATA, 240	05/12/2024 15:02:08	ALARM-COMRCL	2452 CR 526E	1402	A1		
SCSO24CAD050906	ARIEL TORRES, 191	05/12/2024 15:26:12	PHONE COMPLT	2253 W C 48	2501	C1		
SCS024CAD051029	SHAWN WHITE, 244	05/13/2024 02:45:48	SUSPICIOUS VEH	824 W NOBLE AVE	6603	C4		
SCS024CAD051045	DERRICK CANNA, K174	05/13/2024 06:31:53	TRAFFIC STOP	W BELT AVE	7301	T3		
SCS024CAD051057	KAYLA CRAMER, 208	05/13/2024 07:11:19	THEFT	1704 NEBRASKA LOOP	2501	C5		
SCS024CAD051057	KAYLA CRAMER, 208	05/13/2024 08:12:40	CIVIL	250 E MCCOLLUM AVE	2501	C2		
SCS024CAD051070	KAYLA CRAMER, 208	05/13/2024 08:12:40	SUSPICIOUS PERSON	602 BOITNOTT LN	6602	R6		
SCS024CAD051080	RONDEZ MOORE, X129	05/13/2024 08:42:23	TRAFFIC STOP	314 N I-75	7301	T1		
SCS024CAD051092	TREVOR LAVIANO, T169	05/13/2024 09:39:32	INFORMATION	709 N WEST ST	4401	R1		SCSO240FF002758
	TREVOR LAVIANO, 1169				6301	M8		303024077002738
SCSO24CAD051134		05/13/2024 10:18:21	SICK/INJURED	207 DR MARTIN LUTHER KING JR AVE				
SCS024CAD051157	DERRICK CANNA, K174	05/13/2024 11:09:57	TRAFFIC STOP	S FLORIDA ST	7301	T3		
SCSO24CAD051171	BRADLEY MELANSON, 207	05/13/2024 11:38:33	TRAFFIC STOP	W C 476	7301	T3		666024055002760
SCSO24CAD051186	JASON VOIGT, 201	05/13/2024 12:31:11	FCIC/NCIC HIT	219 E ANDERSON AVE	8801	R3		SCSO240FF002760
SCSO24CAD051204	EDWIN MARTINEZ, X503	05/13/2024 13:11:56	VIN VERIFICATION	6233 LOWERY ST	7704	C4		
SCS024CAD051220	EDWIN MARTINEZ, X503	05/13/2024 13:56:56	ESCORT-FUNERAL	114 W NOBLE AVE	3401	C1		
SCSO24CAD051225	SHAWN DECKARD, B126	05/13/2024 14:00:19	CIVIL PROCESS	1000 MEADOWS CIR	2201	C7		
SCSO24CAD051229	SHAWN DECKARD, B126	05/13/2024 14:06:28	CIVIL PROCESS	1104 N MAIN ST	2201	C7		
SCSO24CAD051252	CHRISTIAN CALLAWAY, 204	05/13/2024 14:43:19	FCIC/NCIC HIT	219 E ANDERSON AVE	8801	C12		
SCSO24CAD051253	CHRISTIAN CALLAWAY, 204	05/13/2024 14:46:06	BATTERY	219 E ANDERSON AVE	1803	R2	A1	SCSO240FF002763
SCSO24CAD051263	CHRISTIAN CALLAWAY, 204	05/13/2024 15:10:45	FCIC/NCIC HIT	219 E ANDERSON AVE	8801	C12		SCSO240FF002767
SCSO24CAD051276		05/13/2024 15:42:39	911 HANGUP	416 N LAWRENCE ST	9201	C11		
SCSO24CAD051289	JASON VOIGT, 201	05/13/2024 15:59:41	DISTURBANCE-UNK	250 E MCCOLLUM AVE	2501	C1		
SCSO24CAD051296	RONDEZ MOORE, X129	05/13/2024 16:26:55	ACCIDENT	706 N MAIN ST	7102	T10		
SCSO24CAD051312		05/13/2024 17:21:49	SICK/INJURED	5894 S US 301	6301	M8		
SCSO24CAD051337	CHRISTIAN CALLAWAY, 204	05/13/2024 18:47:49	TRAFFIC STOP	E NOBLE AVE	7301	T4		
SCSO24CAD051347		05/13/2024 19:15:09	SICK/INJURED	6233 LOWERY ST	6301	M8		
SCSO24CAD051359	CHRISTIAN CALLAWAY, 204	05/13/2024 19:48:37	SUSPICIOUS PERSON	2161 W C 48	6601	R6		
SCSO24CAD051384	SHANNON VOSS, K124	05/13/2024 21:19:42	SUSPICIOUS VEH	2163 W C 48	7701	C6		
SCSO24CAD051397	NICHOLAS HOSKEY, 236	05/13/2024 23:42:44	ACCIDENT	2615 W C 48	7102	R6		
SCSO24CAD051399	NICHOLAS HOSKEY, 236	05/13/2024 23:54:58	ALARM-COMRCL	213 W MCCOLLUM AVE	1402	A1		
SCS024CAD051401	CHRISTOPHER MCPETERS, S55	05/14/2024 00:26:45	SUSPICIOUS INCIDENT	5551 SW 18TH TER 148	1403	C4		
SCSO24CAD051416		05/14/2024 04:29:44	SICK/INJURED	302 S CHURCH ST	6301	M8		
SCS024CAD051419	JENNIFER ADKINS, 182	05/14/2024 04:53:37	SUSPICIOUS PERSON	2217 W C 48	6602	C4		
SCS024CAD051447	TREVOR LAVIANO, T169	05/14/2024 07:37:33	INFORMATION	709 N WEST ST	2501	R1		SCSO24OFF002773

SCSO24CAD051452	DERRICK CANNA, K174	05/14/2024 07:44:58	TRAFFIC STOP	W BELT AVE	7301	T3		
SCSO24CAD051460	KAYLA CRAMER, 208	05/14/2024 08:16:53	CRIMINAL MISCHIEF	824 W NOBLE AVE	2702	R1		SCS0240FF002774
SCSO24CAD051487	BRADLEY MELANSON, 207	05/14/2024 09:17:28	UNSECU DOOR/GATE	324 N YORK ST	6601	R6		
SCSO24CAD051504	KAYLA CRAMER, 208	05/14/2024 09:53:51	STOLEN TAG	250 E MCCOLLUM AVE	8101	R1		SCSO240FF002775
SCSO24CAD051507	KAYLA CRAMER, 208	05/14/2024 10:01:28	ANIMAL COMPLAINT	840 N MAIN ST	1601	R6		
SCSO24CAD051522	SHAWN DECKARD, B126	05/14/2024 10:25:56	CIVIL PROCESS	219 E ANDERSON AVE	2201	C7		
SCSO24CAD051531	SHAWN DECKARD, B126	05/14/2024 10:47:53	CIVIL PROCESS	406 JUMPER DR S	2201	C7		
SCSO24CAD051583		05/14/2024 13:13:15	REPOSSESSION	201 E VERMONT AVE	7704	S75		and the second second
SCSO24CAD051587	EDWARD HINDERHOFER, 158	05/14/2024 13:21:07	CRIMINAL MISCHIEF	401 N WALL ST	5701	R1		SCS0240FF002779
SCSO24CAD051610	EDWARD HINDERHOFER, 158	05/14/2024 14:05:44	INVESTIGATION FOLLOW	1739 NEBRASKA LOOP	3801	R6		
SCSO24CAD051628	CHRISTIAN CALLAWAY, 204	05/14/2024 14:28:02	FCIC/NCIC HIT	219 E ANDERSON AVE	8801	C12		SCSO240FF002784
SCSO24CAD051648	CHRISTIAN CALLAWAY, 204	05/14/2024 14:57:15	FCIC/NCIC HIT	219 E ANDERSON AVE	8801	C12		SCSO24OFF002783
SCSO24CAD051698	CHRISTIAN CALLAWAY, 204	05/14/2024 16:21:43	TRAFFIC STOP	W VERMONT AVE	8801	C12		SCSO240FF002785
SCSO24CAD051723		05/14/2024 17:44:59	SICK/INJURED	2238 W C 48	6301	M8		
SCSO24CAD051727	and the second se	05/14/2024 18:01:37	SICK/INJURED	6233 LOWERY ST 2	6301	M8		
SCSO24CAD051731	LOUIE CORNELIO, 243	05/14/2024 18:07:33	PHONE COMPLT	250 E MCCOLLUM AVE	2501	C1		
SCSO24CAD051762		05/14/2024 20:23:21	SICK/INJURED	205 JUMPER DR N 3	6301	M8		
SCSO24CAD051790	TEONDRE WILSON, 217	05/14/2024 22:36:22	TRAFFIC STOP	E C 48	7301	T1		
SCSO24CAD051795	TEONDRE WILSON, 217	05/14/2024 23:14:18	TRAFFIC STOP	E C 48	7301	Т3		
SCSO24CAD051797	CORBIN HRADECKY, 249	05/14/2024 23:20:14	INFORMATION	802 N MAIN ST	5101	M8		SCSO24OFF002796
SCSO24CAD051806	NICHOLAS HOSKEY, 236	05/15/2024 00:25:49	ALARM-COMRCL	2221 W C 48	1402	A1		
SCSO24CAD051808	NICHOLAS HOSKEY, 236	05/15/2024 00:51:18	DIST-O/W	2684 W C 48	3102	R6		
SCSO24CAD051820		05/15/2024 02:43:11	SICK/INJURED	2684 W C 48	6301	M8		
SCS024CAD051821	CORBIN HRADECKY, 249	05/15/2024 03:01:50	ALARM-BANK	107 BUSHNELL PLZ	1401	C4		
SCSO24CAD051823	NICHOLAS HOSKEY, 236	05/15/2024 03:21:40	SUSPICIOUS VEH	2680 W C 476	6603	R6		
SCSO24CAD051838	MASON DESFONDS, 252	05/15/2024 06:01:17	ALARM-COMRCL	110 N MAIN ST	1402	C4		
SCSO24CAD051889	KAYLA CRAMER, 208	05/15/2024 09:25:56	INVESTIGATION FOLLOW	2163 W C 48	3801	R6		
SCS024CAD051941	KAYLA CRAMER, 208	05/15/2024 11:21:51	VIN VERIFICATION	616 E CENTRAL AVE	7704	C4		
SCS024CAD051952	KAYLA CRAMER, 208	05/15/2024 11:54:07	SUSPICIOUS PERSON	6233 LOWERY ST	6602	R6		
SCSO24CAD051971	CARL DUNLAP, B154	05/15/2024 12:34:32	CIVIL-SERV PAPER	215 E MCCOLLUM AVE	2201	C7		
SCSO24CAD051981	EDWARD HINDERHOFER, 158	05/15/2024 12:58:43	FCIC/NCIC HIT	219 E ANDERSON AVE	8802	R2	A4	SCSO240FF002807
SCSO24CAD051983	EDWARD HINDERHOFER, 158	05/15/2024 13:00:24	FCIC/NCIC HIT	219 E ANDERSON AVE	8801	R1	A4	SCSO240FF002806
SCSO24CAD051984		05/15/2024 13:05:45	SICK/INJURED	706 N MAIN ST	6301	M8		
SCSO24CAD051995	JACOB HOLLOWAY, T117	05/15/2024 13:19:34	SICK/INJURED	706 N MAIN ST	6301	M6	Z1	
SCSO24CAD052008		05/15/2024 14:19:12	SICK/INJURED	1122 N MAIN ST	6301	M8		
SCSO24CAD052015		05/15/2024 14:34:14	SICK/INJURED	1122 N MAIN ST	6301	M8		
SCSO24CAD052028	FAUSTO ROSARIO, D185	05/15/2024 15:14:05	ATC-REG OFF CK	1160 W PARKHILL AVE	6203	C4		
SCS024CAD052030	EDWARD HINDERHOFER, 158	05/15/2024 15:17:25	THEFT	306 JUMPER DR S	6803	R1		SCS0240FF002810
SCSO24CAD052039	KAYLA CRAMER, 208	05/15/2024 15:28:07	THEFT	250 E MCCOLLUM AVE	6601	R6		565621611062616
SCS024CAD052061	EDWARD HINDERHOFER, 158	05/15/2024 16:17:42	PHONE COMPLT	104 W CENTRAL AVE	2501	C1		-
SCS024CAD052068	EDWARD HINDERHOFER, 158	05/15/2024 16:26:05	SUICIDE THREATS	401 N WALL ST 23	5101	R1		SCSO240FF002812
SCS024CAD052089	EDWARD HINDERHOFER, 158	05/15/2024 17:06:15	INVESTIGATION FOLLOW	219 E ANDERSON AVE	3801	R5		303024011002812
SCS024CAD052089	DONOVAN REYNOLDS, 176	05/15/2024 17:59:10	SICK/INJURED	2163 W C 48	6301	M8		
SCS024CAD052108	DONOVAN REYNOLDS, 176	05/15/2024 17:59:10	INFORMATION	2615 W C 48	2501	R6		
SCS024CAD052127	EDWARD HINDERHOFER, 158			2195 W C 48	1803	R0 R2	A1	SCS0240EE002917
		05/15/2024 19:21:55	SICK/INJURED		1803	R2 R2	A1 A1	SCS0240FF002817
SCSO24CAD052134	EDWARD HINDERHOFER, 158	05/15/2024 19:21:55	SICK/INJURED	2195 W C 48		C9	AI	SCSO240FF002818
SCS024CAD052151	HECTOR OTERO JR, S54	05/15/2024 20:18:14	SHOTS HRD- AREA	506 W NOBLE AVE	6601	69		

SCSO24CAD052159		05/15/2024 20:43:21	911 MISDIAL	512 BOITNOTT LN	9201	C1		
SCSO24CAD052172	JUSTIN ST CLAIR, 210	05/15/2024 21:25:10	TRAFFIC STOP	421 W BELT AVE	7301	N1		SCSO24OFF002821
SCSO24CAD052179	DONOVAN REYNOLDS, 176	05/15/2024 21:58:25	TRAFFIC STOP	125 W BELT AVE	5403	R2	A1	SCSO240FF002822
SCSO24CAD052234	MASON DESFONDS, 252	05/16/2024 04:52:37	CITIZENS ASSIST	2615 W C 48	2501	C1		
SCSO24CAD052270		05/16/2024 07:46:17	SICK/INJURED	400 W WALKER AVE	6301	M8		
SCSO24CAD052279	ROBERT HANSEN, X133	05/16/2024 08:36:02	TRAFFIC ENFORCEMENT	706 N MAIN ST	7001	C1		
SCS024CAD052280	ELIZABETH BUTLER, S49	05/16/2024 08:39:38	FCIC/NCIC HIT	250 E MCCOLLUM AVE	8803	C12		
SCSO24CAD052287	KAYLA CRAMER, 208	05/16/2024 08:58:03	CIVIL	250 E MCCOLLUM AVE	2501	C2		
SCSO24CAD052294	KAYLA CRAMER, 208	05/16/2024 09:22:59	DISTURBANCE-UNK	2163 W C 48	3102	R6		
SCSO24CAD052341		05/16/2024 11:45:05	SICK/INJURED	420 N MAIN ST	9901	M8		
SCSO24CAD052380	EDWARD HINDERHOFER, 158	05/16/2024 13:12:57	MISSING PERSON	6233 LOWERY ST 10	1102	R1		SCSO24OFF002834
SCSO24CAD052385	EDWARD SHAW, 005	05/16/2024 13:24:21	VIN VERIFICATION	5551 SW 18TH TER	7704	C4		
SCS024CAD052456		05/16/2024 15:59:47	SICK/INJURED	119 W NOBLE AVE	9901	M8		
SCSO24CAD052500	EDWARD HINDERHOFER, 158	05/16/2024 17:47:41	OBSTRUCTION ON HWY	314 N I-75	2501	C1		
SCS024CAD052501	DONOVAN REYNOLDS, 176	05/16/2024 17:53:22	PHONE COMPLT	1692 MINNESOTA RD	2501	C1		
SCSO24CAD052508		05/16/2024 18:25:07	SICK/INJURED	309 E GEORGIA AVE	6301	M8		
SCS024CAD052530	JUSTIN ST CLAIR, 210	05/16/2024 19:48:13	INFORMATION	322 N MAIN ST	2501	C4		
SCSO24CAD052612	JUSTIN ST CLAIR, 210	05/17/2024 03:53:45	ALARM-RES	728 BOITNOTT LN	1403	A2		
SCS024CAD052665	SHAWN DECKARD, B126	05/17/2024 09:19:36	CIVIL PROCESS	205 SOUTHLAND PL	2201	C7		
SCSO24CAD052681	RONNIE MURCHINSON, 225	05/17/2024 10:41:23	CIVIL	205 JUMPER DR S	2501	C2		
SCSO24CAD052683	JASON VOIGT, 201	05/17/2024 10:49:04	ASSIST OTHER AGENCY	1305 W C 48	6101	R6		
SCSO24CAD052686	MICHAEL CASSIDY, L22	05/17/2024 11:03:06	DRUNK DRIVER	1225 W C 48	7202	C9		
SCS024CAD052702	JASON VOIGT, 201	05/17/2024 11:43:47	TRAFFIC STOP	2195 W C 48	7301	T1		
SCS024CAD052706	RONNIE MURCHINSON, 225	05/17/2024 11:47:04	CIVIL	406 JUMPER DR S	2501	C2		
SCS024CAD052711	RONNIE MURCHINSON, 225	05/17/2024 11:56:55	DCF/ABUSE REG	6233 LOWERY ST	1102	R5		
SCS024CAD052740	JASON VOIGT, 201	05/17/2024 13:07:27	TRAFFIC STOP	E NOBLE AVE	7301	T3		
SCS024CAD052758	CHRISTIAN CALLAWAY, 204	05/17/2024 13:45:04	THEFT -IDENTITY	250 E MCCOLLUM AVE	2201	C1		
SCSO24CAD052781	JENNIFER ADKINS, 182	05/17/2024 14:53:10	TRAFFIC STOP	E C 48	7301	Т3		
SCS024CAD052788	RONNIE MURCHINSON, 225	05/17/2024 15:08:12	ACCIDENT	1122 N MAIN ST	9901	C5		
SCS024CAD052791	RONNIE MURCHINSON, 225	05/17/2024 15:09:09	SICK/INJURED	309 E GEORGIA AVE	6301	M8		
SCS024CAD052795		05/17/2024 15:13:58	ASSIST OTHER AGENCY	309 E GEORGIA AVE	2501	L1		
SCS024CAD052823	SHAWN DECKARD, B126	05/17/2024 16:24:03	CIVIL PROCESS	205 SOUTHLAND PL	2201	C7		
SCS024CAD052827	JOSEPH TRIA, 202	05/17/2024 16:33:12	INVESTIGATION FOLLOW	250 E MCCOLLUM AVE	3801	R5		
SCS024CAD052847	TEONDRE WILSON, 217	05/17/2024 17:30:45	JUVENILE	224 N HIGHLAND ST	2501	R6		
SCS024CAD052858	TEORDICE WIESON, 217	05/17/2024 17:52:02	911 HANGUP	706 N MAIN ST	9201	C5		
SCS024CAD052864	MYLES DUNLAP, 256	05/17/2024 18:15:23	SUSPICIOUS PERSON	2680 W C 476	5403	R2	A1	SCSO24OFF002860
SCS024CAD052871	AUSTIN MCCONNELL, V155	05/17/2024 18:52:52	NARCOTICS	250 E MCCOLLUM AVE	5403	R1		SCSO240FF002862
SCS024CAD052871	JONATHAN BINEGAR, C151	05/17/2024 18:59:09	FCIC/NCIC HIT	2615 W C 48	2501	L1		
SCS024CAD052875	TEONDRE WILSON, 217	05/17/2024 20:18:09	ANIMAL COMPLAINT	1689 MINNESOTA RD	1601	C4	-	
SCS024CAD052921	TEONDRE WILSON, 217	05/17/2024 20:18:09	SUSPICIOUS INCIDENT	850 N MAIN ST	6601	R6		
SCS024CAD052921	STEVEN NEUMANN, 184	05/17/2024 22:48:54	INVESTIGATION FOLLOW	250 E MCCOLLUM AVE	3801	R5		
SCS024CAD052940	TEONDRE WILSON, 217	05/17/2024 23:14:34	EXTRA PATROL	107 S HOPKINS ST	8901	C4		
	TEONDRE WILSON, 217	05/18/2024 00:07:07	TRAFFIC STOP	S MAIN ST	7301	T4		
SCSO24CAD052961 SCSO24CAD052972	DANIEL FLOYD, 229	05/18/2024 02:10:48	TRAFFIC STOP	2055 W C 48	7301	T4		
		05/18/2024 02:10:48	INVESTIGATION FOLLOW	250 E MCCOLLUM AVE	3801	R5		
SCSO24CAD052976	MYLES DUNLAP, 256 JASON VOIGT, 201	05/18/2024 06:19:26	EXTRA PATROL	824 W NOBLE AVE	8901	C4		
SCSO24CAD052990					7301	T3		
SCSO24CAD053008	JENNIFER ADKINS, 182	05/18/2024 08:56:21	TRAFFIC STOP	S MAIN ST	/301	15		

SCSO24CAD053013	RONDEZ MOORE, X129	05/18/2024 09:07:43	SPECIAL DETAIL	824 W NOBLE AVE	6401	C1		
SCSO24CAD053021	JASON VOIGT, 201	05/18/2024 09:54:37	TRAFFIC STOP	175	7301	Т3		
SCSO24CAD053030	RONNIE MURCHINSON, 225	05/18/2024 11:03:09	ALARM-COMRCL	407 W BELT AVE	1402	R6		
SCSO24CAD053038		05/18/2024 11:13:45	ALARM-COMRCL	407 W BELT AVE	9901	C1		
SCSO24CAD053044	RONNIE MURCHINSON, 225	05/18/2024 11:44:30	ACCIDENT	420 N MAIN ST	7102	T7		
SCSO24CAD053046	KELSEY BRIDGEMAN, 171	05/18/2024 11:46:10	ALARM-COMRCL	414 N LAWRENCE ST	1402	A1		
SCSO24CAD053048	RONDEZ MOORE, X129	05/18/2024 11:47:19	ESCORT-FUNERAL	114 W NOBLE AVE	3401	C1		
SCSO24CAD053050	JENNIFER ADKINS, 182	05/18/2024 12:00:19	DISTURBANCE-UNK	5771 CAPE COD CIR	3101	R6		
SCSO24CAD053057	RONDEZ MOORE, X129	05/18/2024 12:24:32	TRAFFIC STOP	314 N I-75	7301	T1		
SCS024CAD053066	RONDEZ MOORE, X129	05/18/2024 12:42:15	TRAFFIC STOP	314 N I-75	7301	T1		
SCSO24CAD053073	RONDEZ MOORE, X129	05/18/2024 13:02:17	TRAFFIC STOP	314 N I-75	7301	T1		
SCSO24CAD053076	RONNIE MURCHINSON, 225	05/18/2024 13:12:25	BATTERY	219 E ANDERSON AVE	1801	R1	A1	SCSO240FF002878
SCSO24CAD053093	KAELIN NEIGER, 211	05/18/2024 14:11:52	CRIMINAL MISCHIEF	2163 W C 48	2702	R1		SCSO240FF002880
SCS024CAD053114		05/18/2024 15:13:57	911 HANGUP	212 W NOBLE AVE	9201	C4		
SCSO24CAD053141	KAELIN NEIGER, 211	05/18/2024 16:14:21	RECOVERED PROPERTY	219 E ANDERSON AVE	5702	C4		
SCSO24CAD053153		05/18/2024 16:44:47	911 HANGUP	508 BOITNOTT LN	9201	C5		
SCSO24CAD053154		05/18/2024 16:47:37	911 MISDIAL	508 BOITNOTT LN A	9201	C1		
SCSO24CAD053155		05/18/2024 16:51:59	SICK/INJURED	2224 W C 48	6301	M8		
SCSO24CAD053167		05/18/2024 17:14:24	SICK/INJURED	728 BOITNOTT LN	6301	M8		
SCSO24CAD053206	CORBIN HRADECKY, 249	05/18/2024 20:05:44	TRAFFIC STOP	S MAIN ST	7301	T3		
SCS024CAD053223	TEONDRE WILSON, 217	05/18/2024 21:16:20	EXTRA PATROL	107 S HOPKINS ST	8901	C4		
SCS024CAD053252	DANIEL FLOYD, 229	05/18/2024 23:20:27	TRAFFIC STOP	W C 48	7301	T3		
SCSO24CAD053255	CORBIN HRADECKY, 249	05/18/2024 23:29:04	TRAFFIC STOP	2586 W C 48	7301	T4		
SCSO24CAD053271	MATTHEW REEVES, K104	05/19/2024 00:48:12	ACCIDENT W/ INJURIES	S MAIN ST	2501	C5		
SCSO24CAD053278		05/19/2024 01:56:23	SICK/INJURED	200 S JUMPER DR	6301	M8		
SCSO24CAD053306	RONDEZ MOORE, X129	05/19/2024 07:52:54	OBSTRUCTION ON HWY	314 S I-75	4301	M6		
SCSO24CAD053322	RONDEZ MOORE, X129	05/19/2024 09:15:20	TRAFFIC STOP	314 N I-75	7301	T1		
SCSO24CAD053325	RONNIE MURCHINSON, 225	05/19/2024 09:24:04	EXTRA PATROL	107 S HOPKINS ST	8901	C4		
SCSO24CAD053332	RONDEZ MOORE, X129	05/19/2024 09:42:44	TRAFFIC STOP	316 N I-75	7301	T1		
SCSO24CAD053351	RONNIE MURCHINSON, 225	05/19/2024 10:40:21	DECEASED PERSON	728 BOITNOTT LN	2802	R1		SCSO240FF002893
SCSO24CAD053354	RONDEZ MOORE, X129	05/19/2024 10:46:40	ESCORT-FUNERAL	114 W NOBLE AVE	3401	C1		
SCSO24CAD053359		05/19/2024 10:56:59	911 MISDIAL	2110 OLD 313	9201	C1		
SCSO24CAD053364	JESSE BROOKS, S48	05/19/2024 11:14:14	INFORMATION	250 E MCCOLLUM AVE	9901	C1		
SCSO24CAD053383	CODY MUNSTER, 165	05/19/2024 12:24:07	SUSPICIOUS VEH	E NOBLE AVE	2501	C9		
SCSO24CAD053413	ROBERTH MATA, K143	05/19/2024 14:32:01	TRAFFIC STOP	2615 W C 48	7301	T1		
SCSO24CAD053423	JENNIFER ADKINS, 182	05/19/2024 14:53:02	SUSPICIOUS PERSON	125 W BELT AVE	6602	C4		
SCSO24CAD053444	TEONDRE WILSON, 217	05/19/2024 16:58:36	CIVIL	406 JUMPER DR S	2501	C1		
SCSO24CAD053451	TEONDRE WILSON, 217	05/19/2024 17:34:06	INFORMATION	824 W NOBLE AVE	2501	C4		
SCSO24CAD053454	CODY MUNSTER, 165	05/19/2024 17:40:04	FCIC/NCIC HIT	219 E ANDERSON AVE	8801	C12		
SCSO24CAD053456	RONDEZ MOORE, X129	05/19/2024 17:49:23	TRAFFIC STOP	314 N I-75	7301	T3		
SCSO24CAD053465		05/19/2024 18:38:52	911 HANGUP	1485 W C 48	9201	C11		
SCSO24CAD053475	TEONDRE WILSON, 217	05/19/2024 19:40:35	INVESTIGATION FOLLOW	728 BOITNOTT LN	3801	R6		
SCSO24CAD053493		05/19/2024 20:48:03	SICK/INJURED	1104 N MAIN ST	6301	M8		
SCS024CAD053494	CHRISTIAN CALLAWAY, 204	05/19/2024 20:51:57	TRAFFIC STOP	1355 W C 48	7301	T3		
SCSO24CAD053498		05/19/2024 21:01:52	911 HANGUP	6233 LOWERY ST	9201	C5		
SCS024CAD053522	CORBIN HRADECKY, 249	05/19/2024 22:37:27	TRAFFIC STOP	1225 W C 48	7301	T3		
SCSO24CAD053523	DANIEL FLOYD, 229	05/19/2024 22:43:54	SUICIDE THREATS	W C 48	5101	R1		SCSO240FF002898

SUBSCRUDSSES COMBINITERNALICY, 149 SUSPICION FEAFE COP ELITIANT 7281 14 SUSSCRUDSSES COMBINITERNALICY, 149 SUSPICION SERVICE 7281 72 SUSSCRUDSSES KVALA CAMARE, 288 Of/20/204 90.304 TRAFE COP VC 476 7281 72 SUSSCRUDSSES KVALA CAMARE, 288 Of/20/204 21.55637 STICLEX VINICIA 250 EMCCOLUM AVE 660 6 SUSSCRUDSSES KVALA CAMARE, 288 Of/20/204 21.55677 STICLEX VINICIA 250 EMCCOLUM AVE 5603 CA SUSSCRUDSSES COMARD HINDERHOFE, 189 Of/20/204 13.8347 THEFT 250 EMCCOLUM AVE 2501 R6 SUSSCRUDSSES COMARD HINDERHOFE, 189 Of/20/204 13.8347 THEFT 250 EMCCOLUM AVE 2501 R6 SUSSCRUDSSES ANAN WILL OF/20/204 14.8397 TARE KERT 251 MC 464 731 SUSSCRUDSSES R6	SC5024CAD052521	TEONDRE WILSON 217	05/20/2024 00:18:40	EXTRA PATROL	107 S HOPKINS ST	8901	C4		
SSSS242003393 KMAL CAMMER, 208 07/20/204 BB0:200 SUBPCIOUS PERCOM 1.14 W BELT AVE 6602 R6 SSSS242003393 KMAL CAMMER, 208 05/20/2024 DB:3:0-30 THAFFE STOP W C 476 7301 T3 SSSS2420033938 KMAL CAMMER, 208 05/20/2024 JB:3:6-30 THAFFE STOP W C 476 7301 C2 SSSS240033708 KAVAL CAMMER, 208 05/20/2024 JB:3:6-34 ARANON VFINCE 2255 W C 48 6603 C4 SSSS240033705 LACEY MORDIE, 162 05/20/2024 JB:3:6-34 THEFT 2256 W C CSULUM AVE 2501 R6 SSSS240033705 LACEY MORDIE, 162 05/20/2024 JB:4:3-43 ARANON VFINCE 2156 W C 48 2501 R6 SSSS240033737 MAREM INNORFHOFER, 188 05/20/2024 JB:4:3-91 THAFFE STOP 2163 W C 48 7001 T3 SSSSS240033737 ANANONGT, 201 05/20/2024 JB:5:0:0 THAFFE STOP 2163 W C 48 7001 T3 SSSSS240033737 ANANONGT, 201 05/20/2024 JB:5:0:0 THAFFE STOP 2163 W C 48 7001 T3 SSSSS240035738 <td>SCSO24CAD053531</td> <td>TEONDRE WILSON, 217</td> <td></td> <td></td> <td></td> <td></td> <td></td> <td></td> <td></td>	SCSO24CAD053531	TEONDRE WILSON, 217							
SSS224AD05322 KAYL CKAMER, 208 05/20/204 93:03.4 TMAPE STOP W C 478 79:01 13 SSS22AD053708 KAYL CKAMER, 208 05/20/204 12:05.57 STOLIN VEIKLE 2350 KeColLUM AVE 690.4 R1 SSS22AD053708 SSS22AD053702 LACY NORTH, 120 05/20/204 12:05.57 STOLIN VEIKLE 2350 KeColLUM AVE 2501 R6 SSS22AD053722 LDWAND HINDERHOFER, 138 05/20/204 21:35:84 THET 2360 KeColLUM AVE 2501 R6 SSS22AD05372 LDWAND HINDERHOFER, 138 05/20/204 21:35:84 THET 2360 KCS02 M8 SSS22AD05377 R0EET RUAATA, 240 05/20/204 21:50:90 TTAFFE STOP 2161 VEIA8 79:01 13 SSS22AD05378 TAKOR WEL, 232 05/20/204 21:50:90 TTAFFE STOP 2161 W C 48 79:01 13 SSS22AD05378 TAKOR WEL, 232 05/20/204 21:50:90 TTAFFE STOP 2161 W C 48 79:01 14 SSS22AD053893 TAKOR WEL, 232 05/20/204 21:56:90 CVIII PROTECTOP 240 W C 48 79:01									
SESS242AD03588 KAVA CKAMER, 208 05/20/204 11:56:2 THET 29.01 C2 SESS242AD05706 KAVA CKAMER, 208 05/20/204 11:56:2 THET 29.01 KCCOLLUM AVE 6804 R1 \$55242405706 SESS24AD05578 LACEY NORDE, 12 05/20/204 21:24:54 ARAMDON VENICE 29.01 R6 SESS24AD05755 LOWARD NINDERHOFER, 158 05/20/204 21:24:54 CFILESK SSS5T 216.31 VC 48 2501 R6 SESS24AD05757 LOWARD NINDERHOFER, 158 05/20/204 21:50:25 FIRE VENICE 99.1 VC 48 7001 13 SESS24AD05757 PAMELA WARREN, D122 05/20/204 15:00:2 TRAFIC STOP 216.1 VC 48 7001 13 SESS24AD05757 PAMELA WARREN, D122 05/20/204 15:00:2 INVESTIGATION FOLLOW 250 FMCCOLLUM AVE 7702 R2 SESS24AD05757 SESS24AD057578 PAMELA WARREN, D122 05/20/204 15:00:2 INVESTIGATION FOLLOW 250 FMCCOLLUM AVE 7702 R2 SESS24AD05757 SESS24AD057578 FAME ON TONT VE 48 3001 M5 SESS24AD050578 200									
STS9724AD05370 KAAL CRAMER, 208 05/20/2021 13:83-7 STOLIN VEHICLE 29.0 MCCUUM AVE 6904 R1 STO2204D05022 STO202AD050722 EDWARD HINDEHHOFER, 158 05/20/2021 13:83-4 THEFT 29.0 M6 STO202AD05372 EDWARD HINDEHHOFER, 158 05/20/2021 14:24-55 THEFT 29.0 M6 STO202AD05372 EDWARD HINDEHHOFER, 158 05/20/2021 14:24-55 THEFT 29.0 M6 STO202AD05375 TROTER TABAZATA, 240 05/20/2021 15:500 TTAFFFC STOP 21.63 W C 48 7201 T1 STO202AD05375 TAGINO WILL, 232 05/20/2021 15:502 TTAFFFC STOP 21.63 W C 48 7201 T3 STO202AD053785 TAUCIN WILL, 232 05/20/2021 15:41-52 INFORMATION 25.0 W C 48 3901 H5 STO202AD05381 EDWARD HINDEHHOFER, 158 05/20/2021 15:41-54 ASSIC TOP 25.0 W C 48 3901 M8 STO202AD05381 EDWARD HINDEHHOFER, 158 05/20/2021 15:41-54 ASSIC TOP 25.00 W C 48 3901 M8 STO202AD05381 TAVICH WILL, 220									
SISSD24ADD05370 LACCY NORDIC, 162 05/20/2041245547 AAANDON VEHICLE 2195 W.C.48 6603 C.4 SISSD24ADD05376 EDWARD HINDERHOFER, 158 05/20/204142343 THET 2010 MACCOLLUM AVE 2501 R6 SISSD24ADD05372 IDWARD HINDERHOFER, 158 05/20/2041432947 CITLEXIA SASIST 2163 W.C.48 7001 T1 SISSD24ADD05372 IASON VOICT, 201 05/20/204145029 TRAFTIC STOP 2161 W.C.48 7001 T1 SISSD24ADD05372 IANON WOICT, 201 05/20/20415002 TINFORMATION 250 EMCCOLUM AVE 8702 R2 SISSD24ADD13291 SISSD24ADD05387 TAVICIN RUL, 22 05/20/204145063 CIVIL PROCESS 406 JUMEER IDS 2010 C7 SISSD24ADD05387 TAVICIN RUL, 22 05/20/204161451 TRAFTIC STOP 2055 W.C.48 901 M8 SISSD24ADD05388 EDWARD HINDERHOFER, 158 05/20/204161451 TRAFTIC STOP 2055 W.C.48 901 M8 SISSD24ADD05387 TAVICIN RUL, 232 05/20/204161451 TRAFTIC STOP 2550 W.C.48 901 M8 <td></td> <td></td> <td></td> <td></td> <td></td> <td></td> <td></td> <td></td> <td>SCS0240EE002906</td>									SCS0240EE002906
Science Construction Signal Construction									303024011002900
SIGSD24AD003781 EDWARD INNERHIFER, 135 05/20/20414/29/47 CITIZENS ASSIST 2163 WC 48 2501 165 SIGSD24AD035722 ASSN VOIGT, 201 05/20/20414/50/29 TRAFIC STOP 2163 WC 48 7201 11 SIGSD24AD035722 ASSN VOIGT, 201 05/20/20415/20/20 TRAFIC STOP 2163 WC 48 7201 13 SIGSD24AD035737 PAMEL WARKEN, 122 05/20/20415/20/20 TRAFIC STOP 2161 WC 48 7801 13 SIGSD24AD053781 PAMEL WARKEN, 122 05/20/20415/50/30 TRAFIC STOP 2165 WC 48 3801 R5 SIGSD24AD053807 SIGWARD INNEHHOFERH, 158 OS/20/20415/56/33 SIGV/UNURED 2163 WC 48 9901 M8 SIGSD24AD053817 TAVLOR VIEU, 232 05/20/20416/51/94 SIGSD1/FIRE AGENCY 2055 WC 48 7301 11 SIGSD24AD053817 TAVLOR VIEU, 232 05/20/20416/51/94 ASIGS TOTHER AGENCY 2055 WC 48 7301 14 SIGSD24AD053817 TAVLOR VIEU, 232 05/20/20418/50/141 ASIGS TOTHER AGENCY 7305 41 SIGSD24AD053817									
SISSO24AD095371 ROBERT BALATA, 240 CS/20/2024 144:659 IREX VEHICLE 991 CR 529A 3722 M8 SISSO24AD095378 TAKION VIEU, 232 OS/20/2024 15:09:00 TRAFFIC STOP 2163 W CA 48 7301 11 SISSO24AD095378 TAKION VIEU, 232 OS/20/2024 15:09:00 TRAFFIC STOP 2163 W CA 48 7301 13 SISSO24AD095389 FOMADD HINDERHOFER, 135 OS/20/2024 15:02:00 INVESTIGATION VIEU, 232 SISSO24AD095883 2201 C7 SISSO24AD095897 FHAWAD HINDERHOFER, 135 OS/20/2024 15:07:38 OS/20/2024 15:07:38 OS/20/2024 15:07:38 OS/20/2024 15:07:39 OS 48 9901 M8 SISSO24AD095897 VANDA VIEU, 232 OS/20/2024 16:07:38 OS/20/2024 16:07:38 OS 50/2024 16:07:38 OS 50/2024 16:07:39 OS 48 9901 M8 SISSO24AD095897 UANDA VIEU, 232 OS/20/2024 16:07:38 OS 50/2024 16:07:39									
SIGSD2ALCAD05372 JASON VOIGT, 201 05/20/2024 15:00-29 TRAFFC STOP 2163 W C 48 701 T3 SIGSD2ALCAD053701 PANELA WAREN, D122 05/20/2024 15:20-52 INFORMATION 2561 CACUUM AVE 8702 R2 SIGSD2ALCAD053701 SIGSD2ALCAD053701 PANELA WAREN, D122 05/20/2024 15:20-52 INFORMATION 2516 WC 48 7301 T3 SIGSD2ALCAD053807 SHAWN DECKARD, 8126 05/20/2024 15:56:03 CVIL PROCESS 406 JWA C 48 7901 T1 SIGSD2ALCAD053817 TAYLOR VIEU, 232 05/20/2024 16:07:18 TAYLOR VIEU, 232 CSC024/00F03293 SIGSV24/00F03293 SIGSV24/00F03293 TAYLOR VIEU, 232 05/20/2024 15:01:17 TAYLOR VIEU, 232 CSC024/00F03293 SIGSV24/00F03293 SIGSV24/00F03293 SIGSV24/00F03293 SIGSV24/00F03293 SIGSV24/00F03293 SIGSV24/00F03293 SIGSV24/00F03292 SIGSV24/00F03292 S									
SIGD24CAD05378 TAYLOR VIEU, 232 05/20/2024 15:05:05 INFERFC STOP 21.61 VC.48 7301 T3 SIGD24CAD05379 PANELA WAREN, D122 05/20/2024 15:56:05 INVESTIGATION FOLLOW 2315 MCGUUM WARE R802 R2 SIGD24CAD053807 SIGD24CAD053807 PANELA WAREN, D122 05/20/2024 15:56:03 CIVIL PROCESS 406 JUMPER DR S 2201 C7 SIGD24CAD053807 TAYLOR VIEU, 232 05/20/2024 16:73 SIGCV/HUNERD 2163 W C 48 7301 T1 SIGD24CAD053807 TAYLOR VIEU, 232 05/20/2024 16:14:51 TARFIC STOP 2560 W C 48 7301 T4 SIGD24CAD053803 CHARCE ROSA, 2186 05/20/2024 18:01:48 STOTER AGENCY 706 M MAIN ST 5404 A2 SIGD24CAD053837 SIGD24CAD053803 LARKET ROSA, 2186 05/20/2024 18:01:40 CT 728 B01TNOT IN 4402 K1 SIGD24CAD053803 LARKET ROSA, 2186 05/20/2024 28:254 EXTRA AFRON 728 B01TNOT IN 2501 C4 SIGD24CAD053803 LARKET ROSE, 210 05/20/2024 28:254 EXTRA AFRON <td>the second se</td> <td></td> <td></td> <td></td> <td></td> <td></td> <td></td> <td></td> <td></td>	the second se								
SISSOLADOB3931 PARELA WARREN, 0122 05/20/2024 15:20:52 INFORMATION 250 ECOLUMA VE 8702 R2 SCSOLADOB3002 SISSOLADOB3800 EDWARD INDERHOFER, 158 05/20/2024 15:80:32 MOVERNET 2158 W C 48 3801 R5 SISSOLADOB3807 SHAWN DECKARD, B126 05/20/2024 15:60:33 SICK/INUNECD 2162 W C 48 9801 M8 SISSOLADOB3807 TAYLOR VIEU, 232 05/20/2024 16:14:51 TRAFIC STOP 205 W C 48 7301 T1 SISSOLADOB3807 TAYLOR VIEU, 232 05/20/2024 16:14:51 TRAFIC STOP 204 W C 48 7301 T4 SISSOLADOB3807 CANREN HIDERHOFER, 158 05/20/2024 18:04:07 706 N MAIN ST 5404 R2 A2 SISSOLADOB3807 SISSOLADOB3803 LACY NORREL, 122 05/20/2024 18:04:07 706 N MAIN ST 5404 R2 A2 SISSOLADOB3807 SISSOLADOB3803 LACY NORREL, 126 05/20/2024 18:04:07 705 N MAIN ST 5201 C4 SISSOLADOB3807 SISSOLADOB3807 C4 SISSOLADOB3807 C4 SISSOLADOB3807 C4 SISSOLA					and the second				
SIGD24CAD053803 EDWARD HINDERHOREH, 158 05/20/2024 15:84:82 HIVESTIGATION FOLLOW 2198 W C 48 3801 R5 SIGD24CAD053807 SHAWN DECKARD, B120 05/20/2024 15:67:08 SICK/INURED 2163 W C 48 9901 M8 SIGD24CAD053817 TAYLOR VIEU, 232 05/20/2024 16:14:91 TARFIC STOP 2163 W C 48 7901 T1 SIGD24CAD053836 EDWARD HINDERHOFER, 158 05/20/2024 16:14:91 TARFIC STOP 2540 W C 48 7301 T1 SIGD24CAD053837 LARNE ROSA, 2186 05/20/2024 16:14:9 TARFIC STOP 2540 W C 48 7301 T4 SIGD24CAD053837 LAREY NORDE, 162 05/20/2024 18:9:14 RICRNATION TUN 2501 C1 SIGD24CAD053837 LAREY NORDE, 162 05/20/2024 18:9:14 CITLENS ASSIT 316 N 1-75 2501 C4 SIGD24CAD0539391 AMERON REILLY, 223 05/20/2024 10:5:40 FICLENATE PROPERTY 2501 C4 SIGD24CAD0539301 TVIER FROEHULCH, 194 05/21/2024 01:5:60 FICLENATE PROPERTY 2501 C4 SIGD24CAD0539401 KERINETH KOEHEN, SO1 </td <td></td> <td>and the second se</td> <td></td> <td></td> <td></td> <td></td> <td></td> <td></td> <td>SCS0240EE002912</td>		and the second se							SCS0240EE002912
SESS24CAD033807 SHAWN DECKARD, B126 05/20/2024 15:563 C/VII: PROCESS 406 UMPER DR S 2201 C7 SCS024CAD053817 TAYLOR VIEU, 232 05/20/2024 16:514 TRAFFIC STOP 2055 W C 48 9901 M8 SCS024CAD053817 TAYLOR VIEU, 232 05/20/2024 16:514 TRAFFIC STOP 2055 W C 48 7301 T1 SCS024CAD053817 CARRY HIGGINS, C114 05/20/2024 18:08:02 TRAFFIC STOP 2540 W C 48 7301 T4 SCS024CAD053837 LARRY HIGGINS, C114 05/20/2024 18:50:14 CIVIL 728 BOTMOTI IN 4402 K1 SCS024CAD053893 LACEY NORDN ELLI, 162 05/20/2024 19:51:01 CIVIL 728 BOTMOTI IN 2501 C4 SCS024CAD0539392 CAMREON ELLI, 122 05/20/2024 29:52:45 EXTRA PATROL 107 5 HOPKINS 5T 2501 C4 SCS024CAD053959 05/20/2024 29:52:45 EXTRA PATROL 107 5 HOPKINS 5T 2501 C4 SCS024CAD053968 KAYLA CRAMER, 208 05/21/2024 07:33:07 TRAFFIC CON TROL 416 M HUNT AVE 7001 C4 SCS024CAD054001<									303024077002312
ScS024CAD03812 OP/(2)/202 41:60:738 SCK/INURED 21.53 V C 48 9901 M8 SCS024CAD03817 TAYLOR VIEU, 232 OS/20/202 41:6:7:149 TRAFIC STOP 2055 W C 48 7301 T1 SCS024CAD03887 LARKY INDREHHOFER, 158 OS/20/202 41:5:1:49 ASSIST OTHER AGENCY 706 M AMIN ST 5404 R2 A2 SCS024OFE002915 SCS024CAD03886 CHANCE ROSA, Z186 OS/20/202 418:0:12 TRAFIC STOP Z540 W C 48 7301 T4 SCS024CAD03887 LACEY NORDLE, 162 OS/20/202 418:0:14 CVIL 728 BOTTMOTT IN 4402 K1 SCS024CAD03893 CAMERON REILLY, 223 OS/20/202 418:0:14 CVIL 728 BOTTMOTT IN 4402 K1 SCS024CAD03893 CAMERON REILLY, 223 OS/20/202 42:3:5:24 EXTRA PATROL 107 PM PMINS ST 2501 C4 SCS024CAD03939 CAMERON REILLY, 223 OS/21/202 407:3:20 TRAFIC CONTROL 416 H UNT AVE 5702 R1 SCS024ADF02924 SCS024CAD05395 TYLER ROEHUCH, 194 OS/21/202 407:3:20 TRAFIC CONTROL BATTLEFILIC PW WY									
SCS024CAD053817 TAYLOR VEU, 232 05/20/2024 16:14:31 TRAFFIC STOP 295 W C 48 7301 T1 SCS024CAD053837 EDWARD HINDERHOFER, 158 05/20/2024 18:09:12 TRAFFIC STOP 254 W C 48 7301 T4 SCS024CAD053837 LARY HIGGINS, C114 05/20/2024 18:09:12 TRAFFIC STOP 254 W C 48 7301 T4 SCS024CAD053837 LARY HIGGINS, C114 05/20/2024 18:09:10 CVIL 728 BOTMOT LN 4402 K1 SCS024CAD053839 D5/20/2024 18:50:14 CVIL 728 BOTMOT LN 2501 C4 SCS024CAD053893 D5/20/2024 19:50:10 CVIL 728 BOTMOT LN 2501 C4 SCS024CAD053893 D5/20/2024 20:42:93:29 KXTRA PATROL 107 S HORKINS T 2501 C4 SCS024CAD053938 D5/20/2024 19:50:40 CVIL PATROE 107 S HORKINS T 2501 C4 SCS024CAD053938 KAYLA CRAMER, 208 05/21/2024 07:33:07 TRAFFIC CONTROL 416 W HUNT AVE 7001 R6 SCS024CAD054015 KERNETH KOENEN, XS01 05/21/2024 08:21:34 CVIL PROCCSS <td< td=""><td></td><td>SHAWN DECKARD, B126</td><td></td><td></td><td></td><td></td><td></td><td></td><td></td></td<>		SHAWN DECKARD, B126							
SCS024CAD053839 EDWARD HINDERHOFER, 158 05/20/2024 18:51:49 ASSIST OTHER AGENCY 706 N MAIN ST 5404 R2 A2 SCS0240F002915 SCS024CAD053830 CHANCE ROSA, Z186 05/20/2024 18:50:14 05/20/2024 18:50:14 CIVIL 728 BOTNOTT IN 4402 K1 SCS024CAD053887 LAREY NORDE, 162 05/20/2024 18:50:14 CIVIL 728 BOTNOTT IN 2501 C4 SCS024CAD053981 05/20/2024 19:50:10 CITIZENS ASSIST 316 N-75 2501 C4 SCS024CAD053981 05/20/2024 33:52:45 EXTRA PATROL 1075 MCONUMA VE 5702 R1 SCS024CAD053921 CAMERON RELLY, 223 05/20/2024 33:24:45 EXTRA PATROL 1075 MCONUMA VE 5701 C4 SCS024CAD053905 MATLA CRAMER, 208 05/21/2024 07:33:07 TRAFFIC CONTROL BATTLEFIELD PKWY 7001 R6 SCS024CAD053013 SHAWN DECKARD, 8126 05/21/2024 07:33:07 TRAFFIC CONTROL BATTLEFIELD PKWY 7001 R6 SCS024CAD054013 SREWYAL CRAMER, 208 05/21/2024 07:33:07 TRAFFIC CONTROL BATTLEFIELD PKWY 7001	and the second se	TANK OD MICH 222							
SCS024CAD053863 CHANCE ROSA, 2186 05/20/2024 18:09:17 INFORMATION 22640 W C 48 7301 T4 SCS024CAD05387 LARY HIGGINS, C114 05/20/2024 18:01:12 INFORMATION 728 BOTNOTT LN 4402 K1 SCS024CAD053887 COST, MORDEL, 162 05/20/2024 18:01:14 CVIL 728 BOTNOTT LN 42501 C1 SCS024CAD053893 05/20/2024 19:16:01 CITIZENS ASSIST 316 N I-75 2501 C4 SCS024CAD053928 05/20/2024 20:9:22 RECOVERED PROPERTY 250E MCCOLLUM AVE 5702 R1 SCS0240F002923 SCS024CAD053958 TTLER ROEHLICH, 194 05/21/2024 07:3307 TRAFFIC CONTROL 416 W HUNT AVE 7001 R5 SCS024CAD05401 SIMAW ROEKARD, 812 05/21/2024 07:3307 TRAFFIC CONTROL 416 W HUNT AVE 7001 R6 SCS024CAD054010 SIKINETH KOENEN, X501 05/21/2024 08:2342 INFORMATION 219 E ANDERSON AVE 2201 C7 SCS024CAD054015 JEREMY WILLIAMS, D110 05/21/2024 08:2342 INFORMATION 219 E ANDERSON AVE 2801 R6								4.7	565034055003015
SCS024CAD053873 LARRY HIGGINS, C114 05/20/2024 18:19:17 INFORMATION 728 BOITNOTT LN 4402 K1 SCS024CAD053873 LACEY NORDLE, 162 05/20/2024 18:50:14 CIVIL 728 BOITNOTT LN 2501 C1 SCS024CAD053921 CAMERON RELLY, 223 05/20/2024 19:16:01 CITIZENS ASSIST 316 N-75 2501 C4 SCS024CAD053921 CAMERON RELLY, 223 05/20/2024 01:26:04 FCI/NCIC (HT 219 E ANDERSON AVE 8801 C12 SCS0240FE002924 SCS024CAD053958 MAYLA CRAMER, 208 05/21/2024 01:26:04 FCI/NCIC (HT 219 E ANDERSON AVE 8801 C12 SCS0240FF002924 SCS024CAD053958 MAYLA CRAMER, 208 05/21/2024 01:22:17 TRAFFIC CONTROL BATTLEFIELD FWW 7001 R6 SCS024CAD054013 SHAWN DECKARD, 8126 05/21/2024 08:21:34 CIVIL PROCESS 219 E ANDERSON AVE 2201 C7 SCS024CAD054015 SHEREW WILLIMS, D110 05/21/2024 08:22:43 INFORMATION 219 E ANDERSON AVE 8001 M8 SCS024CAD054015 SHEREW WILLIMS, D110 05/21/2024 18:15:07 SIC								AZ	SCS0240FF002915
SCS024CAD053887 LACEY NORDLE 162 05/20/2024 18:50:14 CIVIL 728 BOTNOTT LN 2501 C1 SCS024CAD053893 OS/20/2024 19:16:01 CITIZENS ASSIST 316 N I-75 2501 C4 SCS024CAD053958 OS/20/2024 23:52:45 EXTRA PATROL 107 S HOPKINS ST 2501 C4 SCS024CAD053958 OS/20/2024 32:52:45 EXTRA PATROL 107 S HOPKINS ST 2501 C4 SCS024CAD053958 OS/20/2024 32:52:45 EXTRA PATROL 107 S HOPKINS ST 2501 C4 SCS024CAD053958 MAYLA CRAMER, 208 OS/21/2024 07:33:07 TRAFIC CONTROL 416 W HUNT AVE 7001 R6 SCS024CAD05401 KENNETH KOENEN, X501 OS/21/2024 09:23:43 CIVI POCESS 219 E ANDERSON AVE 1803 R2 SCS0240FF002925 SCS024CAD054015 IFREMY WILLIAMS, D110 OS/21/2024 09:23:43 INFORMATION 219 E ANDERSON AVE 1803 R2 SCS0240FF002925 SCS024CAD054016 MOS/21/2024 09:01:54 CITIZENS ASSIST 200 S JUMPER DR D 2501 R6 SCS024CAD054034 KAYLA CRAMER				and the second se		ALCONDUCT.			
SCS024CAD053893 05/20/2024 19:16:01 CITIZENS ASSIST 316 N I-75 2501 C4 SCS024CAD053921 CAMERON REILLY, 223 05/20/2024 20:49:29 RECOVERED PROPERTY 250 E MCCOLLUM AVE 5702 R1 SCS0240F002923 SCS024CAD053958 05/20/2024 23:52:45 EXTRA PATROL 107 S HOPKINS ST 2501 C4 SCS024CAD053958 MCV20242 43:52:45 EXTRA PATROL 219 E ANDERSON AVE 8801 C12 SCS0240F002924 SCS024CAD053961 TVLER ROEHLOCH, 194 05/21/2024 07:32:07 TRAFFIC CONTROL 416 W HUNT AVE 7001 C4 SCS024CAD054013 SHAWN DECKARD, 8126 05/21/2024 00:42:27 TRAFFIC CONTROL BATTLEFIELD PKWY 7001 C4 SCS024CAD054015 JEREMY WILLIAMS, D110 05/21/2024 00:3:24 INFORMATION 219 E ANDERSON AVE 1803 R2 SCS024CAD05403 SCS024CAD054036 KAYLA CRAMER, 208 05/21/2024 10:21:52 SICK/INJURED 4628 S C 475 9901 M8 SCS024CAD054036 KAYLA CRAMER, 208 05/21/2024 10:21:52 SICK/INJURED 104 MAIN ST 6301						and the second se			
SCS024CAD053921 CAMERON REILLY, 223 05/20/2024 20:49:29 RECOVERED PROPERTY 250 E MCCOLLUM AVE 5702 R1 SCS0240F002923 SCS024CAD053958 05/20/2024 23:52:45 EXTRA PATROL 107 S HOPKINS ST 2501 C4 SCS024CAD053958 MAYLA CRAMER, 208 05/21/2024 07:33:07 TRAFFIC CONTROL 416 W HUNT AVE 7001 R6 SCS024CAD054001 KENNETH KOENEN, X501 05/21/2024 07:42:27 TRAFFIC CONTROL BATLEFIELD PKWY 7001 C4 SCS024CAD054015 JEREMY WILLIAMS, D110 05/21/2024 08:22:43 INFORMATION 219 E ANDERSON AVE 1803 R2 SCS024CAD054015 SCS024CAD054015 JEREMY WILLIAMS, D110 05/21/2024 08:22:43 INFORMATION 219 E ANDERSON AVE 1803 R2 SCS024CAD054015 SCS024CAD054015 JEREMY WILLIAMS, D110 05/21/2024 08:23:02 SICK/INURED 428 S C 475 9901 M8 SCS024CAD054034 KAYLA CRAMER, 208 05/21/2024 10:51:54 CIVIL S515 W 18TH TER 8901 M6 SCS024CAD054034 KAYLA CRAMER, 208 05/21/2024 11:31:37 INFORMATION	the second s	LACEY NORDLE, 162		All a state of the second seco		and the second second	ALC: NO		
SCS024CAD053958 05/20/2024 23:52:45 EXTRA PATROL 107 S HOPKINS ST 2501 C4 SCS024CAD0539561 TVLER FROEHLICH, 194 05/21/2024 01:26:04 FCIC/NCIC HIT 219 E ANDERSON AVE 8801 C12 SCS024COF002924 SCS024CAD0539561 TVLER FROEHLICH, 194 05/21/2024 07:32:07 TRAFFIC CONTROL BATTLEFIELD PKWY 7001 R6 SCS024CAD054001 KENNETH KOENEN, X501 05/21/2024 08:21:34 CVIL PROCESS 219 E ANDERSON AVE 2201 C7 SCS024CAD054015 JEREMV WILLIAMS, D10 05/21/2024 08:23:24 INFORMATION 219 E ANDERSON AVE 1803 R2 SCS024OFF002925 SCS024CAD054015 05/21/2024 08:23:24 SICK/INURED 4628 S C 475 9901 M8 SCS024CAD054045 KAYLA CRAMER, 208 05/21/2024 10:21:52 CVIL 5515 S11 TER 8901 R6 SCS024CAD054075 05/21/2024 10:21:52 CVIL 5515 S15 W 131H TER 8901 R6 SCS024CAD0540313 JEREMY WILLIAMS, D110 05/21/2024 11:31:27 INFORMATION 219 E ANDERSON AVE 8801									565034055003033
SCS024CAD053961 TYLER FROEHLICH, 194 05/21/2024 01:26:04 FCIC/NCIC HIT 219 E ANDERSON AVE 8801 C12 SCS0240F002924 SCS024CAD053998 KAYLA CRAMER, 208 05/21/2024 07:33:07 TRAFFIC CONTROL 416 W HURT AVE 7001 R6 SCS024CAD0539901 KENTH KOENEN, S01 05/21/2024 08:21:34 CIVIL PROCESS 219 E ANDERSON AVE 2201 C7 SCS024CAD054015 JEREMY WILLIAMS, D110 05/21/2024 08:21:34 CIVIL PROCESS 219 E ANDERSON AVE 2201 C7 SCS024CAD054015 05/21/2024 08:21:34 CIVIL PROCESS 219 E ANDERSON AVE 1803 R2 SCS024OF002925 SCS024CAD054016 05/21/2024 09:01:54 CITIZENS ASSIST 200 S JUMPER DR D 2501 R6 SCS024CAD054075 05/21/2024 09:01:54 CITIZENS ASSIST 200 S JUMPER DR D 2501 R6 SCS024CAD054085 KAYLA CRAMER, 208 05/21/2024 10:39:77 INFORMATION 250 E MCCOLLUM AVE 6202 R1 SCS024CAD054132 SCS024CAD054132 TRENT TRACY, D130 05/21/2024 11:31:27 INFORMATION 219 E ANDERSON AVE		CAMERON REILLY, 223							SCS0240FF002923
SCS024CAD053998 KAYLA CRAMER, 208 05/21/2024 07:33:07 TRAFFIC CONTROL 416 W HUNT AVE 7001 R6 SCS024CAD054001 KENNETH KOENEN, X501 05/21/2024 07:42:27 TRAFFIC CONTROL BATTLEFIELD PKWW 7001 C4 SCS024CAD054013 SHAWN DECKARD, B126 05/21/2024 08:22:43 CIVIL PROCESS 219 E ANDERSON AVE 2201 C7 SCS024CAD054015 JEREMY WILLIAMS, D110 05/21/2024 08:22:43 INFORMATION 219 E ANDERSON AVE 1803 R2 SCS024CAD054015 SCS024CAD054016 05/21/2024 08:22:43 INFORMATION 219 E ANDERSON AVE 1803 R4 SCS024CAD054025 SCS024CAD054026 05/21/2024 10:32:2 SICK/INURED 4628 S C 475 9901 M8 SCS024CAD054025 05/21/2024 10:21:52 CIVIL SS51 SW 18TH TER 8901 R6 SCS024CAD054025 SCS024CAD054025 SCS024CAD054025 SCS024CAD054025 SCS024CAD054025 SCS024CAD05413 IEREMY WILLIAMS, D10 05/21/2024 10:59:57 INFORMATION 219 E ANDERSON AVE 8801 R3 SCS024CAD05425 SCS024CAD054133 IEREMY WILLIAMS, D110<									565034055003034
SCS024CAD054001 KENNETH KOENEN, X501 05/21/2024 07:42:27 TRAFFIC CONTROL BATTLEFIELD PKWY 7001 C4 SCS024CAD054013 SHAWN DECKARD, B126 05/21/2024 08:21:34 CIVL PROCESS 219 E ANDERSON AVE 2201 C7 SCS024CAD054016 05/21/2024 08:21:34 CIVL PROCESS 219 E ANDERSON AVE 1803 R2 SCS024CAD054016 SCS024CAD054016 05/21/2024 09:21:54 CITLZ RNA SASIST 200 S JUMPER DR 2501 R6 SCS024CAD054025 05/21/2024 01:31:27 SICK/INJURED 1104 N MAIN ST 6301 M8 SCS024CAD054054 KAYLA CRAMER, 208 05/21/2024 10:21:52 CIVIL S551 SW 181H TER 8901 R6 SCS024CAD054054 KAYLA CRAMER, 208 05/21/2024 11:31:27 INFORMATION 250 E MCCOLLUM AVE 6202 R1 SCS024CAD05405 SCS024CAD054133 JEREMY WILLIAMS, D110 05/21/2024 11:31:27 INFORMATION 219 E ANDERSON AVE 8801 R3 SCS024CAD05405 SCS024CAD054133 JEREMY WILLIAMS, D110 05/21/2024 11:31:27 INFORMATION FOLLOW 200 S JUMPER DR 2									SCS0240FF002924
SCS024CAD054013 SHAWN DECKARD, B126 05/21/2024 08:21:34 CIVIL PROCESS 219 E ANDERSON AVE 2201 C7 SCS024CAD054015 JEREMY WILLIAMS, D110 05/21/2024 08:22:43 INFORMATION 219 E ANDERSON AVE 1803 R2 SCS024OFF002925 SCS024CAD054016 05/21/2024 09:01:54 CITIZENS ASSIST 200 S JUMPER DR D 2501 R6 SCS024CAD054034 KAYLA CRAMER, 208 05/21/2024 10:13:27 SICK/INJURED 1104 N MAIN ST 6301 M8 SCS024CAD054035 OS/21/2024 10:13:27 SICK/INJURED 1104 N MAIN ST 6301 M8 SCS024CAD054034 KAYLA CRAMER, 208 05/21/2024 10:59:57 INFORMATION 250 E MCCOLLUM AVE 6202 R1 SCS024CAD054133 IEREMY WILLIAMS, D110 05/21/2024 11:18:57 INFORMATION 219 E ANDERSON AVE 8801 R3 SCS024OFF002927 SCS024CAD054133 IEREMY WILLIAMS, D110 05/21/2024 11:18:57 INFORMATION 219 E ANDERSON AVE 8801 R3 SCS024OFF002927 SCS024CAD054133 IEREMY WILLIAMS, D110 05/21/2024 11:18:17 INFORMATION 219 E ANDERSON									
SCS024CAD054015 JEREMY WILLIAMS, D110 05/21/2024 08:22:43 INFORMATION 219 E ANDERSON AVE 1803 R2 SCS024OFF002925 SCS024CAD054016 05/21/2024 08:23:02 SICK/INJURED 4628 S C 475 9901 M8 SCS024CAD054034 KAYLA CRAMER, 208 05/21/2024 10:31:27 SICK/INJURED 1004 N MAIN ST 6301 M8 SCS024CAD054035 05/21/2024 10:31:27 SICK/INJURED 1104 N MAIN ST 6301 M8 SCS024CAD054035 KAYLA CRAMER, 208 05/21/2024 10:31:27 CIVIL 5551 SW 18TH TER 8901 R6 SCS024CAD054122 TRENT TRACY, D130 05/21/2024 11:31:27 INFORMATION 219 E ANDERSON AVE 8801 R3 SCS024OFF002926 SCS024CAD054133 JEREMY WILLIAMS, D110 05/21/2024 11:31:27 INFORMATION 219 E ANDERSON AVE 8801 R3 SCS024OFF002927 SCS024CAD054138 EDWARD HINDERHOFER, 158 05/21/2024 11:31:27 INFORMATION 219 E ANDERSON AVE 8501 R2 SCS024CADF002927 SCS024CAD054212 JEREMY WILLIAMS, D110 05/21/2024 11:31:27 INFORMAT									
SCSO24CAD054016 05/21/2024 08:23:02 SICK/INJURED 4628 S C 475 9901 M8 SCSO24CAD054034 KAYLA CRAMER, 208 05/21/2024 09:01:54 CITIZENS ASSIST 200 S JUMPER DR D 2501 R6 SCSO24CAD054035 05/21/2024 01:13:27 SICK/INJURED 1104 N MAIN ST 6301 M8 SCSO24CAD054085 KAYLA CRAMER, 208 05/21/2024 10:13:27 SICK/INJURED 1104 N MAIN ST 6301 M8 SCSO24CAD054025 KAYLA CRAMER, 208 05/21/2024 10:59:57 INFORMATION 219 E ANDERSON AVE 8801 R3 SCSO24OFF002926 SCSO24CAD054133 JEREMY WILLIAMS, D110 05/21/2024 11:31:27 INVESTIGATION POLLOW 200 S JUMPER DR 2501 C1 SCSO24CAD054138 EDWARD HINDERHOFER, 158 05/21/2024 11:31:27 INVESTIGATION POLLOW 200 S JUMPER DR 2501 C1 SCSO24CAD054139 KAYLA CRAMER, 208 05/21/2024 11:31:27 INVESTIGATION POLLOW 200 S JUMPER DR 2501 C1 SCSO24CAD054212 JEREMY WILLIAMS, D110 05/21/2024 14:31:03 INFORMATION 219 E ANDERSON AVE 8501		and the second se							
SCSO24CAD054034 KAYLA CRAMER, 208 05/21/2024 09:01:54 CITIZENS ASSIST 200 S JUMPER DR D 2501 R6 SCSO24CAD054075 05/21/2024 10:13:27 SICK/INJURED 1104 N MAIN ST 6301 M8 SCSO24CAD054085 KAYLA CRAMER, 208 05/21/2024 10:21:52 CIVIL 5551 SW 18TH TER 8901 R6 SCSO24CAD054132 TRENT TRACY, D130 05/21/2024 10:59:57 INFORMATION 250 E MCCOLLUM AVE 6202 R1 SCSO240FF002926 SCSO24CAD054133 JEREMY WILLIAMS, D110 05/21/2024 11:8:57 INFORMATION 219 E ANDERSON AVE 8801 R3 SCSO240FF002927 SCS024CAD054138 EDWARD HINDERHOFER, 158 05/21/2024 11:8:57 INFORMATION 219 E ANDERSON AVE 8801 R2 SCSO240FF002927 SCS024CAD054124 JEREMY WILLIAMS, D110 05/21/2024 12:14:41 SUSPICIOUS INCIDENT 2163 W C 48 6601 C11 SCS024CAD054224 EDWARD HINDERHOFER, 158 05/21/2024 14:51:17 SICK/INJURED 2161 W C 48 6301 M8 SCS024CAD054224 EDWARD HINDERHOFER, 158 05/21/2024 14:51:17		JEREMY WILLIAMS, D110							SCS0240FF002925
SCS024CAD054075 O5/21/2024 10:13:27 SICK/INJURED 1104 N MAIN ST 6301 M8 SCS024CAD054075 O5/21/2024 10:21:52 CIVIL 5551 SW 18TH TER 8901 R6 SCS024CAD054025 TRENT TRACY, D130 O5/21/2024 10:59:57 INFORMATION 250 E MCCOLLUM AVE 6202 R1 SCS0240FF002926 SCS024CAD054133 JEREMY WILLIAMS, D110 O5/21/2024 11:31:27 INFORMATION 219 E ANDERSON AVE 8801 R3 SCS0240FF002927 SCS024CAD054138 EQWARD HINDERHOFER, 158 O5/21/2024 11:31:27 INVESTIGATION FOLLOW 200 S JUMPER DR 2501 C1 SCS024CAD054128 EDWARD HINDERHOFER, 158 O5/21/2024 14:41:80 INFORMATION 219 E ANDERSON AVE 8501 R2 SCS0240FF002932 SCS024CAD054224 EDWARD HINDERHOFER, 158 O5/21/2024 14:41:80 INFORMATION 219 E ANDERSON AVE 8501 R2 SCS0240FF002932 SCS024CAD054224 EDWARD HINDERHOFER, 158 O5/21/2024 14:41:80:3 INFORMATION 219 E ANDERSON AVE 8501 R2 SCS0240FF002932 SCS024CAD054224 EDWARD HINDERHOFER, 15									
Science Science Science Science Science Science Scie		KAYLA CRAMER, 208							
SCS024CAD054122 TRENT TRACY, D130 05/21/2024 10:59:57 INFORMATION 250 E MCCOLLUM AVE 6202 R1 SCS024002926 SCS024CAD054133 JEREMY WILLIAMS, D110 05/21/2024 11:8:57 INFORMATION 219 E ANDERSON AVE 8801 R3 SCS0240F002927 SCS024CAD054139 KAYLA CRAMER, 208 05/21/2024 11:31:27 INVESTIGATION FOLLOW 200 S JUMPER DR 2501 C1 SCS024CAD054128 EDWARD HINDERHOFER, 158 05/21/2024 12:14:41 SUSPICIOUS INCIDENT 2163 W C 48 6601 C11 SCS024CAD054212 JEREMY WILLIAMS, D110 05/21/2024 14:8:03 INFORMATION 219 E ANDERSON AVE 8501 R2 SCS0240F002932 SCS024CAD054214 JEREMY WILLIAMS, D110 05/21/2024 14:4:01 SICK/INJURED 2161 W C 48 6301 M8 SCS024CAD054224 EDWARD HINDERHOFER, 158 05/21/2024 14:4:51:37 SICK/INJURED 1104 N MAIN ST 6301 M8 SCS024CAD054245 EDWARD HINDERHOFER, 158 05/21/2024 15:29:52 THEFT 250 E MCCOLLUM AVE 2501 R6 SCS024CAD054251 EDWARD HINDERHOFER, 158 <td>the second se</td> <td></td> <td></td> <td></td> <td></td> <td></td> <td></td> <td></td> <td></td>	the second se								
Scs024CAD054133 IEREMY WILLIAMS, D110 05/21/2024 11:18:57 INFORMATION 219 E ANDERSON AVE 8801 R3 SCS024OF002927 Scs024CAD054139 KAYLA CRAMER, 208 05/21/2024 11:18:57 INVESTIGATION FOLLOW 200 S JUMPER DR 2501 C1 Scs024CAD054158 EDWARD HINDERHOFER, 158 05/21/2024 12:14:41 SUSPICIOUS INCIDENT 2163 W C 48 6601 C11 Scs024CAD054212 JEREMY WILLIAMS, D110 05/21/2024 14:18:03 INFORMATION 219 E ANDERSON AVE 8501 R2 SCS024OFF002932 Scs024CAD054224 EDWARD HINDERHOFER, 158 05/21/2024 14:42:01 SICK/INJURED 2161 W C 48 6301 M8 Scs024CAD054224 EDWARD HINDERHOFER, 158 05/21/2024 14:57:37 CIVIL-SERV PAPER 728 BOITNOTT LN 2201 C9 Scs024CAD054234 CARL DUNLAP, B154 05/21/2024 15:29:52 THEFT 250 E MCCOLLUM AVE 2501 R6 Scs024CAD054251 EDWARD HINDERHOFER, 158 05/21/2024 15:49:35 CIVIL PROCESS 5771 CAPE COD CIR 2201 C7 Scs024CAD054255 SHAWN DECKARD, B126 05/21/202				And a second sec		Part of the second s			
ScS024CAD054139 KAYLA CRAMER, 208 05/21/2024 11:31:27 INVESTIGATION FOLLOW 200 S JUMPER DR 2501 C1 ScS024CAD054138 EDWARD HINDERHOFER, 158 05/21/2024 12:14:41 SUSPICIOUS INCIDENT 2163 W C 48 6601 C11 ScS024CAD054212 JEREMY WILLIAMS, D110 05/21/2024 14:18:03 INFORMATION 219 E ANDERSON AVE 8501 R2 SCS024OF6002932 ScS024CAD054224 EDWARD HINDERHOFER, 158 05/21/2024 14:42:01 SICK/INJURED 2161 W C 48 6301 M8 ScS024CAD054234 CARL DUNLAP, B154 05/21/2024 14:57:37 CIVIL-SERV PAPER 728 BOITNOTT LN 2201 C9 ScS024CAD054245 EDWARD HINDERHOFER, 158 05/21/2024 15:29:52 THEFT 250 E MCCOLLUM AVE 2501 R6 ScS024CAD054251 EDWARD HINDERHOFER, 158 05/21/2024 15:49:35 CIVIL PROCESS 5771 CAPE COD CIR 2201 C7 ScS024CAD054286 LACEY NORDLE, 162 05/21/2024 17:16:25 CIVIL-SERV PAPER 5771 CAPE COD CIR 2201 C7 ScS024CAD054285 05/21/2024 17:16:25 CIVIL-SERV PAPER 5771 CAPE COD CIR 2201 C5 ScS024CAD054295 <t< td=""><td></td><td></td><td></td><td>the second s</td><td></td><td></td><td></td><td></td><td></td></t<>				the second s					
SCS024CAD054158 EDWARD HINDERHOFER, 158 05/21/2024 12:14:41 SUSPICIOUS INCIDENT 2163 W C 48 6601 C11 SCS024CAD054212 JEREMY WILLIAMS, D110 05/21/2024 14:18:03 INFORMATION 219 E ANDERSON AVE 8501 R2 SCS0240FF002932 SCS024CAD054224 EDWARD HINDERHOFER, 158 05/21/2024 14:42:01 SICK/INJURED 2161 W C 48 6301 M8 SCS024CAD054234 CARL DUNLAP, B154 05/21/2024 14:57:37 CIVIL-SERV PAPER 728 BOITNOTT LN 2201 C9 SCS024CAD054251 EDWARD HINDERHOFER, 158 05/21/2024 15:29:52 THEFT 250 E MCCOLLUM AVE 2501 R6 SCS024CAD054251 EDWARD HINDERHOFER, 158 05/21/2024 15:49:35 CIVIL PROCESS 5771 CAPE COD CIR 2201 C7 SCS024CAD054253 SHAWN DECKARD, B126 05/21/2024 17:16:25 CIVIL-SERV PAPER 5771 CAPE COD CIR 2201 C7 SCS024CAD054286 LACEY NORDLE, 162 05/21/2024 17:16:25 CIVIL-SERV PAPER 5771 CAPE COD CIR 2201 C5 SCS024CAD054286 LACEY NORDLE, 162 05/21/2024 17:16:25 CIVIL-									SCS0240FF002927
SCSO24CAD054212 JEREMY WILLIAMS, D110 05/21/2024 14:18:03 INFORMATION 219 E ANDERSON AVE 8501 R2 SCSO24OFF002932 SCSO24CAD054224 EDWARD HINDERHOFER, 158 05/21/2024 14:42:01 SICK/INJURED 2161 W C 48 6301 M8 SCSO24CAD054229 05/21/2024 14:51:17 SICK/INJURED 1104 N MAIN ST 6301 M8 SCSO24CAD054234 CARL DUNLAP, B154 05/21/2024 14:57:37 CIVIL-SERV PAPER 728 BOITNOTT LN 2201 C9 SCSO24CAD054251 EDWARD HINDERHOFER, 158 05/21/2024 15:29:52 THEFT 250 E MCCOLLUM AVE 2501 R6 SCSO24CAD054251 EDWARD HINDERHOFER, 158 05/21/2024 15:49:35 CIVIL PROCESS 5771 CAPE COD CIR 2201 C7 SCSO24CAD054266 LACEY NORDLE, 162 05/21/2024 17:16:25 CIVIL-SERV PAPER 5771 CAPE COD CIR 2201 C5 SCSO24CAD054253 SHAWN DECKARD, B126 05/21/2024 17:16:25 CIVIL-SERV PAPER 5771 CAPE COD CIR 2201 C7 SCSO24CAD054286 LACEY NORDLE, 162 05/21/2024 17:16:25 CIVIL-SERV PAPER 5771 CAPE COD CIR<									
SCS024CAD054224 EDWARD HINDERHOFER, 158 05/21/2024 14:42:01 SICK/INJURED 2161 W C 48 6301 M8 SCS024CAD054229 05/21/2024 14:51:17 SICK/INJURED 1104 N MAIN ST 6301 M8 SCS024CAD054224 CARL DUNLAP, B154 05/21/2024 14:57:37 CIVIL-SERV PAPER 728 BOITNOTT LN 2201 C9 SCS024CAD054254 EDWARD HINDERHOFER, 158 05/21/2024 15:29:52 THEFT 250 E MCCOLLUM AVE 2501 R6 SCS024CAD054251 EDWARD HINDERHOFER, 158 05/21/2024 15:49:29 INFORMATION 5551 SW 18TH TER 2501 C1 SCS024CAD054253 SHAWN DECKARD, B126 05/21/2024 15:49:35 CIVIL PROCESS 5771 CAPE COD CIR 2201 C7 SCS024CAD054266 LACEY NORDLE, 162 05/21/2024 17:16:25 CIVIL-SERV PAPER 5771 CAPE COD CIR 2201 C5 SCS024CAD054286 LACEY NORDLE, 162 05/21/2024 17:16:25 CIVIL-SERV PAPER 5771 CAPE COD CIR 2201 C5 SCS024CAD054295 05/21/2024 17:16:25 CIVIL-SERV PAPER 5771 CAPE COD CIR 2201 C5	SCSO24CAD054158	EDWARD HINDERHOFER, 158			and the second sec				
SCS024CAD054229 05/21/2024 14:51:17 SICK/INJURED 1104 N MAIN ST 6301 M8 SCS024CAD054234 CARL DUNLAP, B154 05/21/2024 14:57:37 CIVIL-SERV PAPER 728 BOITNOTT LN 2201 C9 SCS024CAD054245 EDWARD HINDERHOFER, 158 05/21/2024 15:29:52 THEFT 250 E MCCOLLUM AVE 2501 R6 SCS024CAD054251 EDWARD HINDERHOFER, 158 05/21/2024 15:49:29 INFORMATION 5551 SW 18TH TER 2501 C1 SCS024CAD054253 SHAWN DECKARD, B126 05/21/2024 15:49:35 CIVIL PROCESS 5771 CAPE COD CIR 2201 C7 SCS024CAD054286 LACEY NORDLE, 162 05/21/2024 17:16:25 CIVIL-SERV PAPER 5771 CAPE COD CIR 2201 C5 SCS024CAD054295 05/21/2024 17:36:36 SICK/INJURED 205 JUMPER DR N 206 6301 M8	SCSO24CAD054212	JEREMY WILLIAMS, D110							SCSO24OFF002932
SCS024CAD054234 CARL DUNLAP, B154 05/21/2024 14:57:37 CIVIL-SERV PAPER 728 BOITNOTT LN 2201 C9 SCS024CAD054245 EDWARD HINDERHOFER, 158 05/21/2024 15:29:52 THEFT 250 E MCCOLLUM AVE 2501 R6 SCS024CAD054251 EDWARD HINDERHOFER, 158 05/21/2024 15:49:29 INFORMATION 5551 SW 18TH TER 2501 C1 SCS024CAD054253 SHAWN DECKARD, B126 05/21/2024 15:49:35 CIVIL PROCESS 5771 CAPE COD CIR 2201 C7 SCS024CAD054286 LACEY NORDLE, 162 05/21/2024 17:16:25 CIVIL-SERV PAPER 5771 CAPE COD CIR 2201 C5 SCS024CAD054295 05/21/2024 17:16:25 CIVIL-SERV PAPER 5771 CAPE COD CIR 2201 C5 SCS024CAD054295 05/21/2024 17:16:25 CIVIL-SERV PAPER 5771 CAPE COD CIR 2201 C5 SCS024CAD054295 05/21/2024 17:36:36 SICK/INJURED 205 JUMPER DR N 206 6301 M8	SCSO24CAD054224	EDWARD HINDERHOFER, 158	05/21/2024 14:42:01	SICK/INJURED					
SCS024CAD054245 EDWARD HINDERHOFER, 158 05/21/2024 15:29:52 THEFT 250 E MCCOLLUM AVE 2501 R6 SCS024CAD054251 EDWARD HINDERHOFER, 158 05/21/2024 15:46:29 INFORMATION 5551 SW 18TH TER 2501 C1 SCS024CAD054253 SHAWN DECKARD, B126 05/21/2024 15:49:35 CIVIL PROCESS 5771 CAPE COD CIR 2201 C7 SCS024CAD054286 LACEY NORDLE, 162 05/21/2024 17:16:25 CIVIL-SERV PAPER 5771 CAPE COD CIR 2201 C5 SCS024CAD054295 05/21/2024 17:36:36 SICK/INJURED 205 JUMPER DR N 206 6301 M8	SCSO24CAD054229		05/21/2024 14:51:17						
SCS024CAD054251 EDWARD HINDERHOFER, 158 05/21/2024 15:46:29 INFORMATION 5551 SW 18TH TER 2501 C1 SCS024CAD054253 SHAWN DECKARD, B126 05/21/2024 15:49:35 CIVIL PROCESS 5771 CAPE COD CIR 2201 C7 SCS024CAD054286 LACEY NORDLE, 162 05/21/2024 17:16:25 CIVIL-SERV PAPER 5771 CAPE COD CIR 2201 C5 SCS024CAD054295 05/21/2024 17:36:36 SICK/INJURED 205 JUMPER DR N 206 6301 M8	SCSO24CAD054234	CARL DUNLAP, B154	05/21/2024 14:57:37	CIVIL-SERV PAPER	728 BOITNOTT LN				
SCS024CAD054253 SHAWN DECKARD, B126 05/21/2024 15:49:35 CIVIL PROCESS 5771 CAPE COD CIR 2201 C7 SCS024CAD054286 LACEY NORDLE, 162 05/21/2024 17:16:25 CIVIL-SERV PAPER 5771 CAPE COD CIR 2201 C5 SCS024CAD054295 05/21/2024 17:36:36 SICK/INJURED 205 JUMPER DR N 206 6301 M8	SCSO24CAD054245	EDWARD HINDERHOFER, 158	05/21/2024 15:29:52	THEFT	250 E MCCOLLUM AVE	2501			
SCS024CAD054286 LACEY NORDLE, 162 05/21/2024 17:16:25 CIVIL-SERV PAPER 5771 CAPE COD CIR 2201 C5 SCS024CAD054295 05/21/2024 17:36:36 SICK/INJURED 205 JUMPER DR N 206 6301 M8	SCSO24CAD054251	EDWARD HINDERHOFER, 158	05/21/2024 15:46:29	INFORMATION	5551 SW 18TH TER	2501			
ScS024CAD054295 05/21/2024 17:36:36 SICK/INJURED 205 JUMPER DR N 206 6301 M8	SCSO24CAD054253	SHAWN DECKARD, B126	05/21/2024 15:49:35	CIVIL PROCESS	5771 CAPE COD CIR				
	SCSO24CAD054286	LACEY NORDLE, 162	05/21/2024 17:16:25	CIVIL-SERV PAPER	5771 CAPE COD CIR				
SCS024CAD054315 LACEY NORDLE, 162 05/21/2024 18:53:12 CIVIL-SERV PAPER 5771 CAPE COD CIR 2201 C11	SCSO24CAD054295		05/21/2024 17:36:36	SICK/INJURED	205 JUMPER DR N 206	6301			
	SCSO24CAD054315	LACEY NORDLE, 162	05/21/2024 18:53:12	CIVIL-SERV PAPER	5771 CAPE COD CIR	2201	C11		

SCSO24CAD054325	EDWARD HINDERHOFER, 158	05/21/2024 19:25:48	HIT AND RUN	2163 W C 48	7105	Т8		
SCS024CAD054327	DONOVAN REYNOLDS, 176	05/21/2024 19:34:08	TRAFFIC PARKING	2615 W C 48	2501	R6		
SCSO24CAD054369	EDWARD HINDERHOFER, 158	05/21/2024 22:11:26	EXTRA PATROL	107 S HOPKINS ST	8901	C4		
SCS024CAD054373	LACEY NORDLE, 162	05/21/2024 22:25:18	CIVIL PROCESS	5771 CAPE COD CIR	2201	C11		
SCSO24CAD054387		05/21/2024 23:41:48	SICK/INJURED	200 JUMPER DR S	6301	M8		
SCSO24CAD054460	DERRICK CANNA, K174	05/22/2024 07:59:50	TRAFFIC STOP	W C 48	7301	T3		
SCSO24CAD054468	KAYLA CRAMER, 208	05/22/2024 08:28:39	INFORMATION	401 N WALL ST 60	2501	C2		
SCSO24CAD054469		05/22/2024 08:30:18	SICK/INJURED	2163 W C 48	6301	M8		
SCSO24CAD054476		05/22/2024 08:44:27	REPOSSESSION	6233 LOWERY ST F11	7704	S75		
SCSO24CAD054494	KAYLA CRAMER, 208	05/22/2024 09:23:39	THREATS	2215 W C 48	6601	R6		
SCSO24CAD054526	ROBERT HANSEN, X133	05/22/2024 10:37:10	ATC -WELFARE CHECK	105 N BEVILLE ST A	2501	C1		
SCSO24CAD054547	ROBERT HANSEN, X133	05/22/2024 11:05:05	TRAFFIC STOP	E SEMINOLE AVE	7301	T1	Z1	
SCSO24CAD054565	KAYLA CRAMER, 208	05/22/2024 11:32:39	PHONE COMPLT	6233 LOWERY ST	2501	C1		
SCSO24CAD054594	RONNIE MURCHINSON, 225	05/22/2024 12:43:15	CIVIL-SERV PAPER	5771 CAPE COD CIR	2201	C7		
SCSO24CAD054609	ROBERT HANSEN, X133	05/22/2024 13:14:28	INFORMATION	220 E MCCOLLUM AVE	2501	C1		
SCSO24CAD054610	JOSEPH TRIA, 202	05/22/2024 13:19:48	CITIZENS ASSIST	250 E MCCOLLUM AVE	2501	C1		
SCSO24CAD054635	SHAWN DECKARD, B126	05/22/2024 14:16:14	CIVIL PROCESS	2163 W C 48	2201	C1		
SCSO24CAD054651	KAELIN NEIGER, 211	05/22/2024 14:40:06	OBSTRUCTION ON HWY	1673 W C 48	2501	C4		
SCSO24CAD054658		05/22/2024 14:50:41	SICK/INJURED	205 JUMPER DR N	6301	M8		
SCSO24CAD054665	JACOB HOLLOWAY, T117	05/22/2024 15:03:08	INFORMATION	706 N MAIN ST	1801	R1	Z1	SCSO240FF002960
SCSO24CAD054713	CHRISTOPHER MCPETERS, S55	05/22/2024 17:14:28	CIVIL-SERV PAPER	250 E MCCOLLUM AVE	2201	R6		565624611062500
SCS024CAD054717	EDWARD HINDERHOFER, 158	05/22/2024 17:19:07	FCIC/NCIC HIT	219 E ANDERSON AVE	8802	R3		SCSO240FF002962
SCS024CAD054715	RONDEZ MOORE, X129	05/22/2024 17:20:08	ACCIDENT	2217 W C 48	7102	T7		303024011002302
SCS024CAD054715	MATTHEW REEVES, K104	05/22/2024 19:25:31	SUSPICIOUS PERSON	1872 IOWA DR	6602	C4		
SCS024CAD054802	KELSEY BRIDGEMAN, 171	05/22/2024 22:20:48	FIRE-VEHICLE	519 ETHEREDGE ST	7102	M8		
SCS024CAD054802	DANIEL FLOYD, 229	05/23/2024 00:00:18	TRAFFIC STOP	2195 W C 48	7301	T4		
SCS024CAD054817	DANIEL FLOYD, 229	05/23/2024 00:00:18	SUSPICIOUS INCIDENT	5551 SW 18TH TER 44	2501	R6		
SCS024CAD054810	DANIEL FLOYD, 229	05/23/2024 00:10:05	SUSPICIOUS INCIDENT	2055 W C 48	5301	R1		SCS0240FF002967
SCS024CAD054820	DANIEL FLOTD, 225	05/23/2024 00:12:21	SUSPICIOUS PERSON	2055 W C 48	9901	K1 K1		3C30240FF002967
SCS024CAD054823	CHRISTOPHER MCPETERS, S55	05/23/2024 00:37:30	SUSPICIOUS VEH	2684 W C 48	6603	C4		
SCS024CAD054832					Concernation of the Concer			
	DANIEL FLOYD, 229	05/23/2024 02:49:23	EXTRA PATROL	107 S HOPKINS ST	8901	C4		
SCSO24CAD054839	CHRISTOPHER MCPETERS, S55	05/23/2024 03:24:23	ALARM-COMRCL	407 W BELT AVE	1402	A1		
SCSO24CAD054840	CORBIN HRADECKY, 249	05/23/2024 03:36:40	BUILDING CHECK	227 E ANDERSON AVE	5602	C4		
SCSO24CAD054843		05/23/2024 04:16:03	SICK/INJURED	1104 N MAIN ST	6301	M8		
SCSO24CAD054845	JENNIFER ADKINS, 182	05/23/2024 05:00:17	ALARM-COMRCL	2217 W C 48	1402	C5		
SCSO24CAD054847	BRADLEY MELANSON, 207	05/23/2024 05:29:39	TRAFFIC STOP	W C 48	7301	T3		
SCSO24CAD054888	KAYLA CRAMER, 208	05/23/2024 08:11:09	911 HANGUP	200 S JUMPER DR D	3101	R1		SCSO240FF002972
SCSO24CAD054922	MICHAEL CALLAWAY, 552	05/23/2024 09:43:28	INFORMATION	250 E MCCOLLUM AVE	2501	C1		
SCSO24CAD054960	ROBERT HANSEN, X133	05/23/2024 10:58:03	ACCIDENT/OBSTRUCTION	N MAIN ST	7102	Τ7		
SCSO24CAD054991	EDWARD HINDERHOFER, 158	05/23/2024 12:34:29	ACCIDENT	W DADE AVE	7102	Τ7		A CONTRACTOR OF THE OWNER
SCSO24CAD055023	JEREMY WILLIAMS, D110	05/23/2024 13:49:37	INFORMATION	219 E ANDERSON AVE	8801	R3		SCSO240FF002978
SCS024CAD055024		05/23/2024 13:50:24	911 HANGUP	2223 OLD 313	9201	C5		
SCSO24CAD055059	EDWARD HINDERHOFER, 158	05/23/2024 14:40:19	CITIZENS ASSIST	2615 W C 48	2501	C1		
SCSO24CAD055064	EDWARD HINDERHOFER, 158	05/23/2024 14:44:23	INFORMATION	250 E MCCOLLUM AVE	2501	C1		
SCSO24CAD055066		05/23/2024 14:46:07	911 HANGUP	301 W MCCOLLUM AVE	9201	C5		
SCSO24CAD055112	TH.	05/23/2024 16:25:58	911 HANGUP	535 DR MARTIN LUTHER KING JR AVE	9201	R6		
SCSO24CAD055114		05/23/2024 16:27:35	911 HANGUP	535 DR MARTIN LUTHER KING JR AVE	9201	R6		

SCSO24CAD055123	EDWARD HINDERHOFER, 158	05/23/2024 16:37:35	OBSTRUCTION ON HWY	W C 48	2501	C1		
SCSO24CAD055129	KAELIN NEIGER, 211	05/23/2024 16:49:49	ALARM-COMRCL	956 S US 301	1402	A1		
SCSO24CAD055128	EDWARD HINDERHOFER, 158	05/23/2024 16:50:02	TRAFFIC CONTROL	2055 W C 48	2501	C1		
SCSO24CAD055137		05/23/2024 16:58:35	OBSTRUCTION ON HWY	W C 48	9901	C5		
SCSO24CAD055139	RONDEZ MOORE, X129	05/23/2024 17:06:35	CITIZENS ASSIST	W C 48	4301	C1		
SCSO24CAD055158	BRENT SARGENT, C116	05/23/2024 17:48:27	ALARM-COMRCL	709 N WEST ST	1402	A1		
SCSO24CAD055166		05/23/2024 18:09:03	RECKLESS DRIVER	316 N I-75	2501	M6		
SCSO24CAD055186	AUSTIN MCCONNELL, V155	05/23/2024 19:40:51	INFORMATION	250 E MCCOLLUM AVE	5403	R4		SCSO240FF002987
SCSO24CAD055193	CHRISTIAN CALLAWAY, 204	05/23/2024 20:10:03	ALARM-COMRCL	319 W SEMINOLE AVE	1402	A2		
SCSO24CAD055195	EDWARD HINDERHOFER, 158	05/23/2024 20:12:58	CITIZENS ASSIST	250 E MCCOLLUM AVE	2501	R6		
SCSO24CAD055202	DENNIS HONAKER, T206	05/23/2024 20:35:36	DRUNK DRIVER	2684 W C 48	7203	C11		
SCSO24CAD055210	BRENT SARGENT, C116	05/23/2024 21:03:06	SUSPICIOUS VEH	N JUSTICE ST	6603	C4		
SCSO24CAD055293	DANIEL FLOYD, 229	05/24/2024 03:49:53	TRAFFIC STOP	2163 W C 48	7301	T3		
SCSO24CAD055317	ARIEL TORRES, 191	05/24/2024 06:49:08	SUSPICIOUS VEH	6233 LOWERY ST	6603	C1		
SCSO24CAD055344	ARIEL TORRES, 191	05/24/2024 08:19:54	TRAFFIC STOP	S MAIN ST	7301	T3	Z1	•
SCSO24CAD055347	JEREMY WILLIAMS, D110	05/24/2024 08:28:58	INFORMATION	219 E ANDERSON AVE	8501	R2		SCSO240FF002996