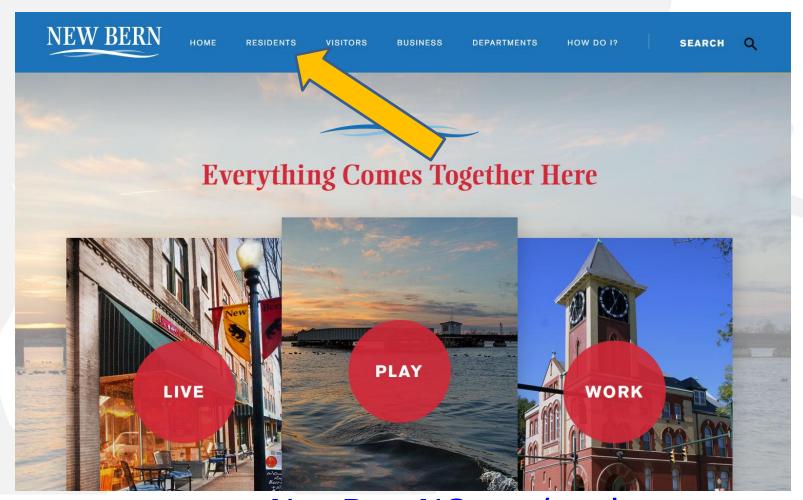




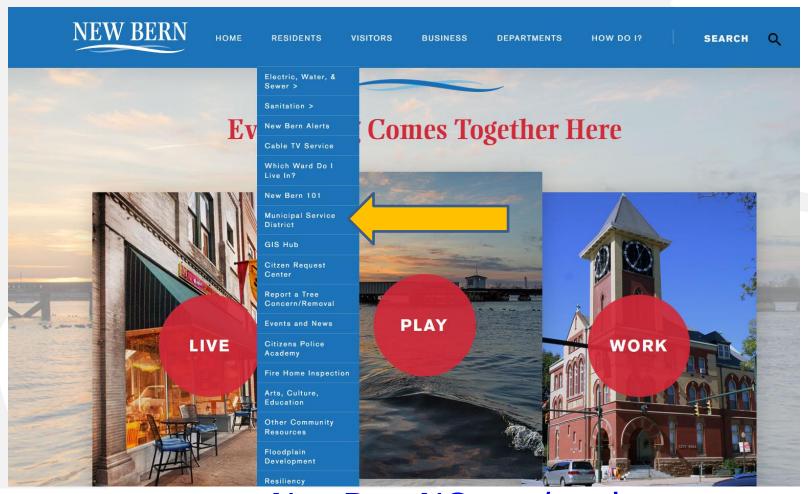
# City of New Bern

Municipal Service District May 25, 2023



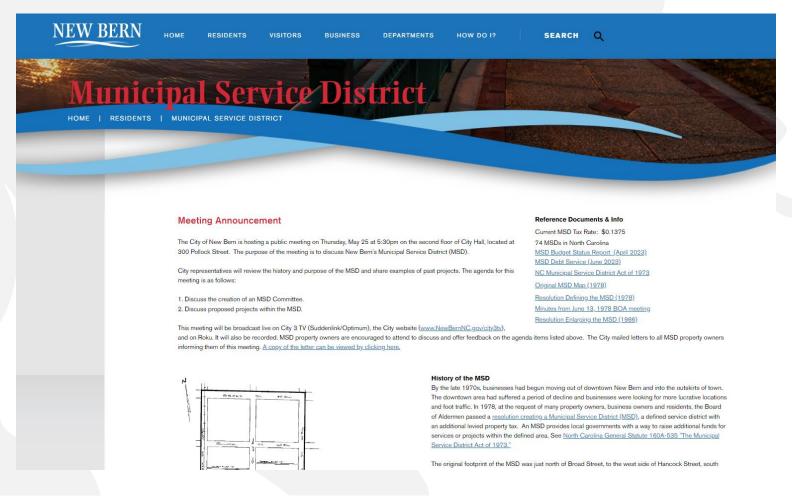
www.NewBernNC.gov/msd





www.NewBernNC.gov/msd





www.NewBernNC.gov/msd



- www.NewBernNC.gov/MSD
  - Sign up for email updates
- To watch this meeting:
  - Live broadcast:
    - Facebook Live, City 3 TV (Optimum), website (<u>www.newbernnc.gov/city3tv</u>), and Roku
  - Video on Demand:
    - City website, Roku, YouTube (pre-recorded)
- Have questions about the MSD?
  - Email us at <u>msd@newbernnc.gov</u>
- Follow up meeting:
  - June 15, 2023 at 5:30pm
  - City Hall courtroom, 2<sup>nd</sup> floor, 300 Pollock Street





# What is a Municipal Service District (MSD)?

A municipal service district is a special tax district.

Governing boards designate this area & levy an additional tax to be used for specific projects or services.

The New Bern Board of Aldermen considers all budgetary requests for MSD spending & votes to approve/deny projects or services.



### **NC State Statute**

The State of North Carolina authorized use of Municipal Tax Districts in 1973 with the adoption of General Statute 160A-535.

- City councils may define a district(s) to finance, provide, or maintain one or more of the following services, facilities, or functions:
  - Beach erosion
  - Any service, facility, or function which the municipality may provide in the city, including/not limited to placement of underground utility wiring, street lighting, street signs, street furniture, landscaping, specialized street & sidewalk paving, & improvements to rights-of-way that preserve the character of an historic district.



### **NC State Statute**

### (Continued)

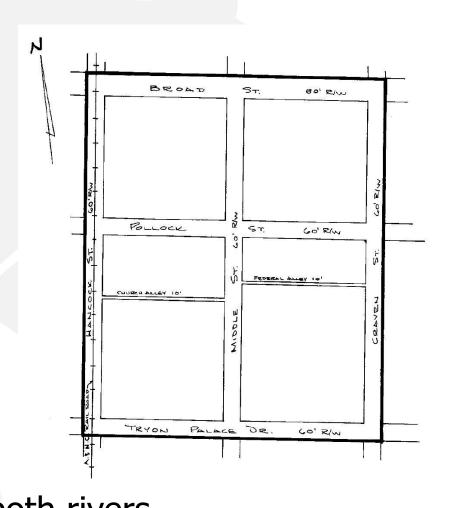
- Downtown revitalization projects
- Urban area revitalization projects
- Transit-oriented development projects
- Drainage projects
- Sewage collection & disposal systems of all types
- On/Off-street parking facilities
- Watershed improvement projects
- Conversion of private residential streets to public streets



# New Bern's Municipal Service District (MSD)

### History

- Late 1970s, businesses began moving out of downtown.
- 1978: at the request of many residents, businesses & organizations, the Board of Aldermen passed a resolution creating a Municipal Service District.
- Original footprint was just north of Broad St., to the west side of Hancock St., extending south & east to both rivers.





### **MSD** Committee

### 1985

- Initial MSD Advisory Committee was appointed by the Board of Aldermen.
- Tasked with studying issues and potential projects within the MSD and to make recommendations.

### 1986

 After presenting their findings, the Advisory/Executive Committee was never reconstituted.

### Since 1986

 A small group of property owners and other interested parties have continued to meet with the Ward 1 Alderman and to occasionally make recommendations to the Board of Aldermen.



### Current footprint

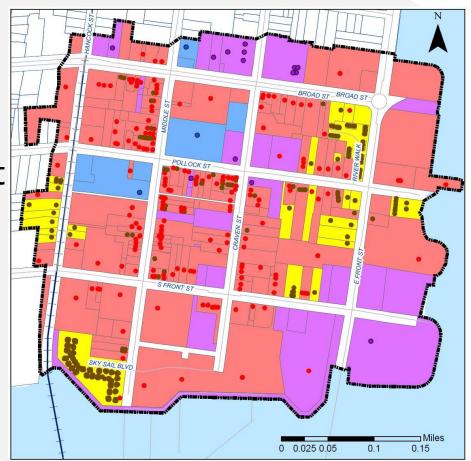
- Additional properties were added to the original footprint in 2014.
  - Broad, Hancock,
     Middle, Pollock,
     Craven, South &
     East Front streets





### Current footprint

- 30% residential
- 70% commercial
  - (Includes nonprofit & governmental entities)
- Nonprofit & governmental entities do not contribute to the tax revenue





Municipal Service District

#### Within the MSD Boundary

Number of Parcels: 243

7 - Church 158 - Commercial

32 - Government 46 - Residential

Area: 83.33 Acres based on parcel size Church: 4.45 Acres Commercial: 50.18 Acres Government: 20.49 Acres Residential: 8.27 Acres

Addresses/Units: 446 Total Church: 3 units Commercial:197 units Government: 14 units Residential: 232 units



### MSD Parcels CHURCH

CHURCH

GOVT RES

MSD Boundary

July 2014



### **Finances**

- Anticipated revenues for FY2024: \$421,200
  - MSD tax
  - Property lease (Farmer's Market)
  - Parking lease
- Expenses: \$421,200
  - Transfer to Fund Balance \$242,152
  - Debt service \$107, 548
  - Parking control \$42,000
  - Miscellaneous other services \$29,500
     (cleaning & maintenance of the Cub House, James Reed Lane fountain, etc.)



# Impact of Revaluation

- Current tax rate: .1375%
- Valuation (as of 4/6/23): \$183.5 million
- Revenue Neutral Tax Rate Calculation of .1122%
  - Calculation basis includes .61% average growth of assessed values since last revaluation in 2016
    - \$1,247 increase in tax revenue
- \$18,350 for every additional 1-cent increase in tax rate



### **MSD** Committee

### **Current interest:**

- Early 2023: Board of Aldermen Work Session
  - Alderman Prill voiced interest in establishing an MSD Advisory Committee
- 74 MSDs in NC
- 3 management styles (by statute): advisory boards, no advisory boards, contract out to Main Street programs or downtown development entities.
- Committee representation (examples): residents, large property owners, developers, hospitality, retail, professional services, night-life, Downtown Business Alliance/Council, at-large, city manager (Ex-Officio), county liaison, downtown development corporation



### **MSD** Committee

### Proposed representation:

- 30% residential property owners
- 70% commercial property owners (retail, restaurant, lodging & entertainment)
- Largest property owners
- Ex-Officio members (city manager, finance director, Ward 1 Alderman, Swiss Bear executive director)



### Past projects

Streetscape improvements

Wayfinding signage, improved street lighting, utility conversion, sidewalk upgrades

- Improved facilities & maintenance
  - Bear Plaza project
  - Cub House project (operation & maintenance)
  - James Reed Lane project
  - Inner core paving improvements
  - Development of alleyways & off-street parking
- Installation of trash & recycling containers
- Landscaping
- & more



### Property acquisitions

- S. Front Street & Hancock Street
- S. Front Street & Craven Street







Most recent projects & services

Parking control officers

 Operation & maintenance of Cub House

- Operational support, cleaning & disinfection of James Reed Lane fountain
- New trash receptacles
- Tree pruning





# **Proposed Projects**

- Lighting
  - Sidewalks, public parking lots
  - LED enhanced crosswalks
- Safety
  - Security cameras
     (for example: traffic circle,
     inner core parking area,
     James Reed Lane, Bear
     Plaza, Middle & Pollock
     streets)
  - Dedicated police officers
  - Trash pickup (4 hrs. daily)
  - Crosswalk upgrades (thermoplastic brick pattern)
  - Larger street signs on traffic signals







# **Proposed Projects**

- Amenities
  - Bike racks
  - Pickleball courts
  - Exercise trail
  - Union Point Park bench swings
  - Flower planters on select corner posts
  - Downtown sound system
  - Bench dividers
  - Historic downtown banners
- Maintenance/Repair
  - Repaint lightpoles
  - Restripe stop bars
  - Sandblast & powder coat trash receptacles
  - Repave Pollock Street lot





# **Proposed Projects**

- Property enhancements
  - Farmer's Market upgrades (garage doors, restrooms, & replace ceiling fans)
  - Railroad property
     (between Farmer's Market & railroad tracks)
- Projects
  - Parking & pier along E. Front Street near traffic circle
  - Craven lot project (inner core)
  - Digital wayfinding
- Downtown Master Plan
- Reduce debt service





We'd love to hear your feedback!

www.NewBernNC.gov/MSD

Sign up for email updates

Have questions about the MSD? Email us at <a href="msd@newbernnc.gov">msd@newbernnc.gov</a>

Follow up meeting:
June 15, 2023 at 5:30pm
City Hall courtroom, 2<sup>nd</sup> floor, 300 Pollock Street

