

City of North Royalton

Mayor Larry Antoskiewicz

Planning Commission

David Smerek, Building Commissioner

Ian Russell PC Secretary

PUBLIC HEARING LEGAL NOTICE

Pursuant to North Royalton Codified Ordinance 1220.06, notice is given that the Planning Commission of the of the City of North Royalton, Ohio, will hold a meeting on **March 8, 2023** at 7:00 p.m. local time in the Council Chambers at City Hall, 14600 State Road, upon the following subject:

As required by North Royalton Codified Ordinance Section 1262.07(b) and Section 1278.04(d)(1), David Yevtushenko, on behalf of Apex Autocare, is seeking final site plan approval and a conditional use permit for an automotive repair shop located at 13001 Abbey Road, also known as PPN: 483-11-015, in General Industrial (GI) District zoning.

Plans, specifications, and other documentation are on file at the Building Division, City of North Royalton Service Center, 11545 Royalton Road, and on the City's website for review by interested parties.

You can view the meeting live by entering the following link on your phone or computer or you may attend the meeting in person at North Royalton City Hall.

Link: www.northroyalton.org/PlanningCommission

If you would like to be heard on the subject of this application but are not able to attend the meeting in person, please fill out and submit the Public Comment Form with any documents or photographs and return it to the Building Department no later than March 7th at 12:00 p.m. local time. The form is available on the Planning Commission page of the city website which can be found at the above link. PLEASE NOTE: THE PUBLIC COMMENT FORM MUST BE NOTARIZED IN ORDER TO BE READ INTO THE RECORD.

PLANNING COMMISSION NORTH ROYALTON, OHIO

Ian Russell Planning Commission Secretary 11545 Royalton Road North Royalton, Ohio 44133



City of North Royalton

Mayor Larry Antoskiewicz

Community Development, Building Division David Smerek, Building Commissioner

11545 Royalton Road, North Royalton, OH 44133



Phone: 440-582-3000

CITY OF NORTH ROYALTON PLANNING COMMISSION APPLICATION

1. This request is made for the following pro	perty:
13001 Abbey Rd	Apex Autocare
Address	Name of Occupant, Business or Tenant (if applicable)
483-11-015	General Industrial
Permanent Parcel Number	Zoning District and Ward
2. Property Owner of Parcel:	
Voladymyr Pendzey Name	Apey Autocace Name of Business (if applicable)
6470 Storte Rd #K14	440 - 520 - 5016 Phone
Address	Phone
Parma OH 44134	Pendrey, V@gmail, Com Email (electronic mail)
City, State and Postal Code	Email (electronic mail)
3. This request is being made by the following (Owner / Authorized Representative):	
David Yestsheake	Name of Business (if applicable)
11674 Harbour Light Dr	440 - 530 - 0929 Phone
Address	
N. Royalton OH 44133	Aperauto 13 @ gmail. com Email (electronic mail)
City, State and Postal Code	Email (electronic mail)
For Office Use Only	
G2/09/2023 Date Application Submitted Meeting Date	1/2023 PC23-05
Date Application Submitted Meeting Date	
\$ 250 Check # 1488	I,R.
Application Fee Payment Information (date, check number, ca	esh, etc.) Received By

Other Application Fee Information

CITY OF NORTH ROYALTON PLANNING COMMISSION APPLICATION

4. Narrative statement describing the project and its features:	
existing bilding to be used as an Automotive	
repair shop focusing mainly on brakes and tires	
applying for conditional we permit, income we decide	
to de bigger automatine repairs in the fiture.	
Final site plan for approval	
Planning to consulidate both lots	
Planning to change existing non conferming residential house to conferming office use.	
- The contract of the contract	
5. Applicant's Plan Request: (please mark appropriate box)	
Commercial / Industrial / Residential:	
☐ Preliminary Site Plan Approval	
Final Site Plan Approval + Conditional Use Permit	
Subdivision:	
Sketch Plan Approval	
☐ Preliminary Site Plan Approval	
☐ Final Site / Preliminary Plat Approval	
☐ Final Plat / Dedication Approval	
The Planning Commission or its agent(s) is hereby authorized to enter upon the property for which approval is sought, without further notification, to inspect said property. Any such inspection shad conducted between the hours of 9 a.m. and 5 p.m. on any day of the week, including weekends.	
I further understand that any misrepresentation of data or facts or violations of the Ordinances of City of North Royalton are cause for refusal, suspension or revocation of this license if issued.	of the
David Yesteshenk manager 2-8-23	
Applicant Signature Printed Name and Title Date	
Owner Signature Volodynyr Perdtey owner 2-8-2? Printed Name and Title Date	_









Cuyahoga County GIS Viewer





Date Created: 2/9/2023

Legend

Municipalities

Right Of Way

-- Platted Centerline

Parcel

550 0 275 550 Feet

WGS_1984_Web_Mercator_Auxiliary_Sphere

This map is a user generated static output from an Internet mapping site and is for reference only. Data layers that appear on this map may or may not be accurate, current, or otherwise reliable.

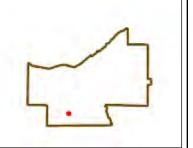
THIS MAP IS NOT TO BE USED FOR NAVIGATION

— Cuyahoga County — Enterprise GIS
PUTTING CUYAHOGA COUNTY ON THE MAP



Cuyahoga County GIS Viewer





Date Created: 2/14/2023

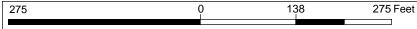
Legend

■ Municipalities

Right Of Way

-- Platted Centerline

Parcel

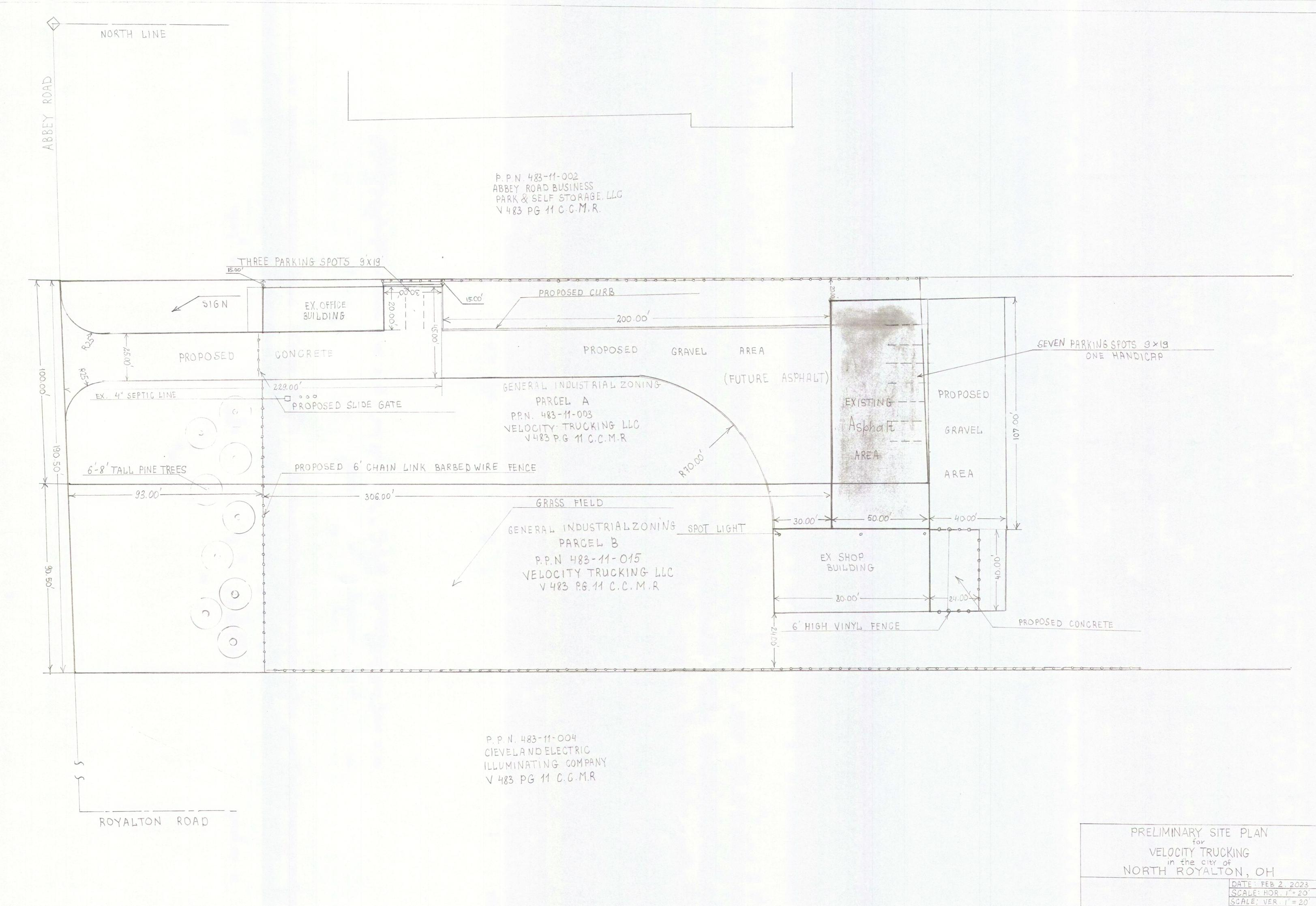


Projection: WGS_1984_Web_Mercator_Auxiliary_Sphere

This map is a user generated static output from an Internet mapping site and is for reference only. Data layers that appear on this map may or may not be accurate, current, or otherwise reliable.

THIS MAP IS NOT TO BE USED FOR NAVIGATION





LOT CONSOLIDATION MAP VELOCITY TRUCKING IP MON FND. & USED SITUATED IN THE CITY OF NORTH ROYALTON, COUNTY OF CUYAHOGA, AND STATE OF OHIO AND KNOWN AS BEING PART OF ORIGINAL ROYALTON TOWNSHIP SECTION NO. 3. AND FURTHER NORTH LINE SECTION 3 KNOWN AS BEING ALL OF PARCELS A & B IN THE LOT SPLIT FOR AL SHAKER AS RECORDED IN VOLUME 233, PAGE 42 OF CUYAHOGA COUNTY MAP RECORDS. √ 3/4" I.P. FND. 0.69' N 0.18' W SCALE 1" = 50"JUNE 9, 2022 MACKAY Engineering & Surveying \$ ≥ A WallacePancher Group Company 7017 Pearl Road, Cleveland, Ohio 44130 (440) 886-4500 (440) 886-4590 Fax 34 N surveyor's certification P.P.N. 483-11-002 ABBEY ROAD BUSINESS PARK & THIS MAP AND THE SURVEY ON WHICH IT IS BASED ARE MADE IN ACCORDANCE WITH THE MINIMUM STANDARDS FOR BOUNDARY SURVEYS IN THE STATE OF SELF STORAGE, LLC OHIO AS SET FORTH IN CHAPTER 4733-37 OF THE OHIO ADMINISTRATIVE CODE. AFN: 200009280942 C.C.R. DIMENSIONS SHOWN HEREON ARE EXPRESSED IN FEET AND DECIMAL PARTS THEREOF, BEARINGS SHOWN HEREON ARE TO AN ASSUMED MERIDIAN AND ARE EX. BUILDING TO INDICATE ANGLES ONLY. IP SET INDICATES 5/8" IRON PIN SET WITH CAP NO. 7344. ALL OF WHICH I CERTIFY TO BE CORRECT. JUNE 9, 2022 MICHAEL MACKAY, P.S. #7344 1146.44' D. & R. &. U. S 89°29'37" W C. & U. 430.04' R. &. U. 1/2" I.P. FND. P.P.N. 483-11-003 0.85' N X ACCEPTANCE 0.00' W VELOCITY TRUCKING LLC AFN: 202202090400 P.P.N. 483-11-015 C.C.R. VELOCITY TRUCKING LLC I, VOLODYMYR PENDZEY, PRESIDENT OF VELOCITY TRUCKING LLC, AND OWNER OF AFN: 202202090400 C.C.R. THE PROPERTY SHOWN AND DESCRIBED HEREON, DO HEREBY ASSENT TO AND ABBE ADOPT THIS LOT CONSOLIDATION MAP OF THE SAME AND ACKNOWLEDGE THAT THE LOT SPLIT FOR AL SHAKER SAME WAS MADE AT MY REQUEST AND IS MY EXPRESS DESIRE AND FREE ACT AND DEED BOTH INDIVIDUALLY AND AS SAID PRESIDENT AND AUTHORIZE THE RECORDING V. 233 PG 42 C.C.M.R. PARCEL B LOT SPLIT FOR AL SHAKER 1" PIPE FND. & TUSED FOR LINE 436.04' R. & U. V. 233 PG 42 C.C.M.R. 0.25' W VOLODYMYR PENDZEY PARCEL 5.0102 ACRES COUNTY OF ____ 4.8800 ACRES EXCLUDING R/W — — — STATE OF OHIO 1146.44' D. & R. &. U. BEFORE ME A NOTARY PUBLIC IN AND FOR SAID COUNTY AND STATE, DID PERSONALLY APPEAR VOLODYMYR PENDZEY, PRESIDENT, WHO EXECUTED THE FOREGOING INSTRUMENT, WHO ACKNOWLEDGED THAT HE DID SIGN THE FOREGOING INSTRUMENT AND THAT THE SAME WAS HIS FREE ACT AND DEED S 89°29'37" W C. & U. 29.61 I.P. SET PERSONALLY AND AS SAID PRESIDENT IN WITNESS WHEREOF I HAVE SET MY HAND AND OFFICIAL SEAL AT______, OHIO, THIS_____DAY OF______, 20___. NOTARY PUBLIC _____ MY COMMISSION EXPIRES: 1" PIPE FND. P.P.N. 483-11-004 CLEVELAND ELECTRIC 0.53' N ILLUMINATING COMPANY 0.30' W AFN: 201711060392 C.C.R. APPROVALS THIS PLAT APPROVED BY PLANNING COMMISSION OF THE CITY OF NORTH ROYALTON, OHIO THIS_____DAY OF_____, 20____. CHAIRMAN PRINT NAME SECRETARY PRINT NAME THIS PLAT APPROVED BY THE CITY OF ENGINEER OF THE CITY OF NORTH ROYALTON, OHIO THIS_____DAY OF_____, 20___. CITY ENGINEER 1. ADJACENT BUILDING LOCATIONS SHOWN FROM CUYAHOGA COUNTY GIS. PRINT NAME MONUMENT REFERENCE NAILS USED ROYALTON ROAD 70'